

COUNTY OF MAUI

OFFICE OF ECONOMIC DEVELOPMENT

2200 Main Street, Suite 305 Wailuku, Maui, Hawaii 96793 Phone (808) 270-7710 Fax (808) 270-7995

Contract/Grant Number: G4492

Grand Period: December 2016

to November 2017

Organization Name: Central Maui Soil and Water Conservation District

Program/Project Title: Watershed Coordinator

Contact Name: Michael Reyes

Title: Watershed Coordinator

Telephone Number: 808-866-6919

Email: mreyesecology@gmail.com

FINAL REPORT FORM

Please submit this completed and signed Final Report Form, Final Financial Report form with a narrative report that addresses each of the following items. Events must also submit the Event

Final Report. Use additional pages as needed.

The Final Report is a <u>cumulative</u> report of your grant performance period. Please make sure your numbers reflect totals for your entire project/program.

- Program/Project description from your original proposal.
- Discuss the results of your program/project as well as marketing/PR efforts.
- Provide your Dashboard of Performance Measures.
- Provide two anecdotal stories of how this grant funding assisted our community.
- Report on your Goals, Objectives, Action Steps and Success Measures in Section D of your Proposal with the actual outcomes and results.
- Using your proposed methodology from your Proposal, explain why you were able to reach your stated goals and objectives and/or why you were unable to reach your stated goals and objective(s).
- Describe how this program/project could be improved.
- Include five digital photos on a USB Flash Drive with the Final Report that best depict your event or program.
- Attach Final Reimbursement Budget Summary.

11.03	MIS	11/30/2017				
Signatu	ire	Date				
		velopment Staff Use Only				
Received by OED:						



- A. <u>Project Description:</u> A Watershed Coordinator position was created by the Central Maui Soil and Water Conservation District (CMSWCD) to ensure the Southwest Maui Watershed Plan (SMWP) is elevated to priority status by the Environmental Protection Agency (EPA) and Department of Health Clean Water Branch (DOH CWB) so that we may become eligible for 319 Grant Program funding.
- B. <u>Project Results</u>: As the Watershed Coordinator, Michael Reyes was able to create sediment load reduction estimates for implementation projects developed for the Southwest Maui Watershed Plan. In addition, he was able assemble a team to sample 20 locations for total suspended solids and flow volumes, resulting in existing sediment loads for major gulches in the SMWP. This sampling effort was part of the larger Water Quality Monitoring Program developed for the watershed. Maps of water quality sampling locations and implementation projects were produced using GPS technology and ArcGIS software. Michael has been working with landowners in the SMWP to begin implementation projects with clear goals and timelines developed by the Plan.

The Draft Southwest Maui Watershed Plan was submitted to the Department of Health Clean Water Branch (DOH CWB) on October 6th, 2017. The Central Maui Soil and Water Conservation District has been informed that Greg Takeshima, who is in charge of the DOH CWB, is out on paternity leave until December. We have a meeting scheduled with Mr. Takeshima on December 21st to discuss the Draft Southwest Maui Watershed Plan and its elevation to priority status.

In addition to meeting the requirements of the original grant proposal, the Watershed Coordinator has met with government agencies and stakeholders to ensure the details and ongoing developments of the SMWP are shared with interested parties. Michael Reyes has given presentations to the Hui Ahupuaha community organization and to the Kihei Community Association. In addition, he has represented the CMSWCD at the Maui County Kihei Drainage Master Plan meeting. To ensure information is distributed to the masses, the CMSWCD Watershed Coordinator has created www.mauiwatershed.org with links to the SMWP and to the various watershed partnerships throughout Maui County. Lastly, the Watershed Coordinator responded to a fish die off at La'ie Pond in Kihei to assist homeowners and concerned citizens with the investigation into what caused the fish to perish.

C. Dashboard of Performance Measures:

Performance Dashboa	ard				
Fiscal Year End	2017	2018	2019	2020	2021
SMWP raised to priority status	X				
Develop a watershed plan for Maalaea		Х			
Maalaea plan to priority status			Х		
Develop a watershed plan for North Central Maui				Х	
North Central Maui watershed plan to priority status					x



D. <u>Community Assistance</u>: The project has ensured a specific implementation project will be conducted on Haleakala Ranch. This project addresses loose sediment being created by cattle trampling earth at and around a watering trough. The project uses a swale and berm system with planted vegetation to ensure loose soil does not enter into a nearby gulch system, thereby reducing overall sediment load in the watershed.

In addition, meetings with community associations, stakeholders, biologists from Kealia Pond and others in the community have produced a greater awareness of the watershed, the environmental issues affecting Kihei, Wailea, and Makena and have provided the community with a watershed representative to call upon when they have questions or concerns.

E. Goals, Objectives, Action Steps and Performance Measures:

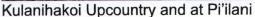
Project Title	Watershed Coordinator
Goal #1:	Produce load reduction estimates for each implementation plan
Objective 1:	Determine sediment discharge loads at the major gulches
Action Step	Purchase a flow meter
Action Step	Sample water for Total Suspended Solids
Result:	Accomplished
Goal #2:	Develop a water quality monitoring plan specific to the implementation projects
Objective 1:	Identify locations of implementation projects
Action Step	Utilize GPS while making field visits to implementation project areas
Action Step	Use ArcGIS software to create maps showing where water quality monitoring will occur
Result:	Accomplished
Goal #3:	Identify best implementation projects
Objective 1:	Analyze data from goals 1 and 2 to identify best locations for implementation projects
Action Step	Review load estimates
Action Step	Review water quality plan and baseline data
Result:	Accomplished
Goal #4:	Develop a project timeline with milestones
Objective 1:	Focus on implementation plans individually
Action Step	Discuss implementation projects with land owners
Action Step	Organize for efficiency
Result:	Accomplished



- F. Road to Success: The CMSWCD used Maui County Office of Economic Development grant funding to purchase flow meters and grab sampling equipment. We designed a water quality monitoring program to capture sediment load throughout the watershed. We employed the University of Hawaii School of Ocean and Earth Science and Technology Laboratory for Analytical Biogeochemistry to process our Total Suspended Solid samples. This enabled the CMSWCD to determine current sediment load in three of the major gulches in the watershed. In addition, the United States Department of Agriculture Natural Resource Conservation Service Revised Universal Soil Loss Equation, Version 2 (RUSLE2) was used to develop sediment load reduction estimates for future implementation projects developed by the SMWP to reduce sediment in the watershed. We created maps of both sampling locations and implementation project locations. We worked with land owners to produce realistic project timelines for the implementation projects Lastly, we met with community organizations and created a website to ensure information was disseminated to the public.
- G. <u>Project Improvement</u>: The CMSWCD feels that the SWMWP could be improved by additional funding to continue water sampling during flood events and to continue interactions with the public on matters relating to the watershed, stormwater/flooding, and general environmental issues.

H. Photos:














Keokea Gulch and La'ie Wetland (Keokea outfall prior to water entering the ocean)







Implementation Project showing High Impact Mitigation Zone (HIZM) with loose soil and proposed mitigation.



 Final Reimbursement Budget Summary: See Attached by Tri-Isle RC&D 1:29 PM

Tri-Isle Resource Conservation & Development Council, Inc. Profit & Loss Budget vs. Actual Central Maui SWCD G4492

Accrual Basis

December 2016 through November 2017

	Dec '16 - Nov 17	Budget	\$ Over Budget	% of Budget
Ordinary Income/Expense Income 4000 · Grants				
4001 · County Grants	49,561.24	50,000.00	-438.76	99.1%
Total 4000 · Grants	49,561.24	50,000.00	-438.76	99.1%
Total Income	49,561.24	50,000.00	-438.76	99.1%
Gross Profit	49,561.24	50,000.00	-438.76	99.1%
Expense 6220 · Program Expenses 6221 · Fees/Licenses/Design 6223 · Labor/Professional Fees 6223B · Coordination	3,000.00 37,500.00	3,000.00 37,500.00	0.00	100.0% 100.0%
Total 6223 · Labor/Professional Fees	37,500.00	37,500.00	0.00	100.0%
6232 · Equipment Purchase/Rental 6235 · Operations	2,991.24 70.00	3,000.00 500.00	-8.76 -430.00	99.7% 14.0%
Total 6220 · Program Expenses	43,561.24	44,000.00	-438.76	99.0%
6500 · Administrative Fees	6,000.00	6,000.00	0.00	100.0%
Total Expense	49,561.24	50,000.00	-438.76	99.1%
Net Ordinary Income	0.00	0.00	0.00	0.0%
et Income	0.00	0.00	0.00	0.0%



2018 Interim Report for the Southwest Maui Watershed Plan

General

The Watershed Coordinator has worked with Project Manager to tie emails to website server and smart devices. Created informative brochure for distribution at World Wetland Day representing the District and Southwest Maui Watershed Plan. Worked with Mike Burke from DOH CWB to review archived comments on 2013 versions of the original watershed plan. Conference call and field meetings with various stakeholders in the community. Prepared for and sampled several gulches in the watershed during the February 15th flood event. Processed samples for shipment to lab. Continued work on updating watershed with new data and responses to DOH CWB comments.

Outreach/Education

Attended World Wetland Day to meet with other wetland scientists working throughout the State of Hawaii. Created an informative brochure for use at the event.

Met with stakeholders in the SMWP to discuss the wetlands associated with Keokea Gulch and La'ie Pond. Of major concern is the illegal dumping of refuse into the wetlands behind the Salvation Army. Met with Tim Lara of Hawaiian Paddle Sports, whose office is adjacent to the Salvation Army to tour the wetlands and organize a cleanup effort.

Meetings

Met with Tara Owens of Maui County Planning Department and Coastal Hazards Specialist with the University of Hawaii Sea Grant Program along with several individuals from the U.S. Army Corps of Engineers, as well as Mike Silva from the District to discuss sediment sources making their way into Kahului Harbor. We reviewed the purpose and methods of their study and offered local knowledge of the water bodies discharging into the harbor and surrounding areas.

Met with Kula Moku representatives and Tim Lara of Hawaiian Paddle Sports to discuss the wetlands associated with Keokea Gulch and La'ie wetland. These wetlands have been the site of a homeless encampment and serious concerns have been raised about rubbish, fecal matter, and wetland damage caused by the homeless population and efforts to clean up these areas. A cleanup effort was conducted on March 10th.

Project Updates

On February 9th the District received comments from Mike Burke relating to the 2013 watershed plan. These comments, along with comments provided by Greg Takeshima are being addressed in the current version of the SMWP.

On February 15th, sampling was conducted at 9 locations in Kihei. These locations are included in the Water Quality Monitoring Program developed for the SMWP and include sampling at gulches discharging into coastal waters, mauka of Piilani Highway, and at areas associated with proposed implementation projects. The SMWP has been updated with sediment loading information collected in February and additional sampling will continue to take place as weather conditions permit.







Please Support the Soil & Water Conservation Districts

Hawai'i Association of Conservation Districts sustainable quality of life through visionary conservation



CONSERVATION PLANNING



Before



After





People Land And Nature

WATERSHED PLANNING **AND PROJECTS**

Protecting

- Our









COMMUNITY **OUTREACH**





Who we are

The Soil & Water Conservation Districts are legally constituted, self-governing units under the Hawaii Soil and Water Conservation Law, Chapter 180, Hawaii Revised Statutes. We were organized under the State Department of Land and Natural Resources for the protection and conservation of soil and water resources in the interest of the health, safety, and general welfare of people in this region.

What we do

Watershed protection through conservation planning, education, and community outreach

Our Partners

Federal:



USDA NRCS, FSA, and RD **EPA**

State:







DLNR, DOH Clean Water Branch, UH CTAHR, CZM

County:










County of Kauai, City & County of Honolulu, County of Maui, and County of Hawaii

Non-Profit:





Hawaii Farm Bureau Federation, and RC&D



conservation planning, review grading and grubbing plans, watershed projects, conservation education, etc.

Please Support Soil & Water Conservation **Districts**

FEDERAL USDA NRCS TECHNICAL ASSISTANCE, OFFICE SPACE, and VEHICLES

A Voluntary Board Cannot Adequately Provide Enough Time to Initiate, Implement, and Support Its Program to Protect Our Watershed.

Legislative Support is Needed to **Ensure** Continued Protection of Hawaii's **Environment**



https://dlnr.hawaii.gov/swcd Email: hacdhawaii@gmail.com



March 20, 2018 County Council Water Resources Committee Meeting Watershed Management and Protection

Total amount of years you have been a grant recipient of the Office of Economic Development and the Department of Water Supply separately.

In regards to Watershed Base Planning:

- 12/1/16 11/30/17, \$50,000, Central Maui Soil and Water Grant No.
 G4492grant administered through Tri-Isle RC&D, Appropriation Index 903288B - Environmental Protection (6317)
- 7/1/17-6/30/18, grant funds are being administered through West Maui Soil & Water Conservation District, Grant No. 4549, for the 4 Maui SWCDs, Appropriation Index 903858B Maui Soil/Water Conservation District (6317). Total Grant \$175,000. Watershed Coordinator portion of this grant is \$29,590. Other expenses of the grant is for technical and clerical support for conservation education, conservation planning, and reviewing and commenting on the County's grading and grubbing permit plans.



Collection of Water Samples of Keokea Before-After Wetlands

- The amount(s) being requested for the upcoming FY2019 by you to the Office of Economic Development and the Department of Water Supply separately.
 - The amount of request for Watershed Coordinator is \$50,000, to be included in the Maui Soil & Water Conservation Districts Grant for FY 2019. Total request for Maui Soil & Water Conservation District is \$198,000.
- 3. An itemized accounting for FY2019 requests detailing administrative costs, personnel, equipment, chemicals to be purchased and ungulate control.

Maui Soil & Water Conservation Districts FY 2019 Budget	3	
SWCD Personnel for conservation planning/projects as it relates to protecting our watershed (salary, payroll taxes and insurance, medical/dental insurance)	123,634	.00
Watershed Coordinator to Work on the Southwest Maui and Maalaea Watershed Plans	50,000	0.00
Payroll Service Fee - SWCD Personnel	10,465	.00
SWCD Travel/Training/Conferences	6,500	00.0
Equipment/Services (maintenance work on the Lahaina Temporary Flood Control Project)	3,650	.00
Website	1,150	00.0
Administrative Fee	2,601	.00
Total Maui SWCDs FY 2019 Budget Request	\$ 198,000	.00

Funding is used to assist in the delivery of million dollars of federal funds annually to farmers and ranchers. Without leveraging of funds by the State and Counties, these funds would not be delivered to the farmers and ranchers. The SWCDs also work on protecting our watershed through education and community outreach, conservation planning, and watershed planning and projects.

The Maui SWCDs appreciates the County's long standing partnership and support for staffing needs to protect our watershed.



March 2018

Maui Soil & Water Conservation Districts Top 3 Things Worked on With Our Partners Within the Past 15 Months

County of Maui Grading/Grubbing Permit Plans:

Conducted site visits, reviewed, and commented on 40 plans; 2092.70 total acres, 685.61 affected acres

Conservation Planning:

- USDA Farm Bill Program (2017-2018) received 101 applications; 21 obligated contracts, 376.10 contracted acres, \$791,311.21 obligation amount.
- Conservation Technical Assistance -- 109 plans/clients, 34,793.3 plan acres, cost of conservation practices \$768,361.
- Southwest Maui Watershed Plan (final DOH/EPA approval pending)

Education and Outreach:

- Conservation Awareness Program (50 High School Students)
- Maui Fair (assisted in setting up and clean up. unknown number of visitors at SWCD booth
- > Ag in the Classroom (970 2nd Grade Students)
- Hosted the Hawaii Association of Conservation Districts Annual Conference (87 participants)
- Maui County Farm Bureau Ag Fest (assisted in setting up and clean up, featured SWCD soils tunnel and available programs. 8,000 people attended the festival),
- Hana Limu Festival (unknown number of attendees)
- Ag Awareness Day at the State Capitol (unknown number of attendees)

Thank you to the County of Maui for continuing to support the Soil & Water Conservation Districts. We could not have done this without County funding for staffing needs to protect our watershed.



West Maui SWCD Site Visit to the Lahaina



Conservation Specialists provides conservation technical assistance for Kula School Ag Science Program



Michael Reyes, Watershed Coordinator collecting water sampling and data for the Southwest Maui Watershed



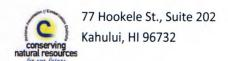
Students test their knowledge at the Annual Conservation Awareness Program - Land Judging Contest



HACD Annual Conference – Field Trip Showcasing Maui Cooperators and Conservation Projects



Ag in the Classroom



Maui Soil & Water Conservation Districts

2017

Annual Report



DLNR— Division of Water & Land Management
USDA— Natural Resource Conservation Service
Serving

Olinda— Kula SWCD Hana SWCD West Maui SWCD

west maur swap

Central Maui SWCD





County of Maui 200 South High Street Wailuku, Maui, Hawaii 96793

A MESSAGE FROM MAYOR ALAN M. ARAKAWA

Aloha Kākou,

On behalf of the people of Maui County, I am honored to congratulate the Maui Soil and Water Conservation Districts for protecting our islands' most precious natural resources.

Our community depends on having clean water and stable, healthy soil. The Maui Soil and Water Conversation Districts have worked for many years to discover, develop, implement and constantly improve productive lands and our environment.

Through educational and outreach programs, members have fostered the science and art of natural resource conservation, which has been especially vital in these challenging times of increased demand and diminished availability.

Please accept my gratitude for each of the Maui Soil and Water Conservation Districts for their dedication and hard work, and my best wishes for another successful year.

Sincerely,

Alan M. Arakawa Mayor, County of Maui

Hawaii Association of Conservation Districts Island of Maui VP Message

The Maui Soil & Water Conservation Districts truly appreciate the ongoing support we receive from DLNR, USDA-NRCS, U.H. Cooperative Extension Service, Mayor Alan Arakawa, Maui County Council Members, Maui County Dept. of Public Works and Environmental Management, Office of Economic Development, State Dept. of Agriculture, Department of Health, Coastal Zone Management, Maui County Farm Bureau, and Tri-Isle Resource Conservation and Development.

Serving as the HACD Island of Maui Vice President for 18 years has been a great experience. I would personally like to thank all past and present SWCD directors for your countless hours of volunteer work and the SWCD support staff for your work in carrying out our mission.

In closing, I advise our young conservationists to know the history and importance behind the soil and water conservation movement. Learning from the past and wisely building on the future is a continuous journey.

Aloha and Mahalo,

Loyce Kaia

HACD Island of Maui Vice President



Soil & Water Conservation Districts

Who We Are and What We Do

The Soil & Water Conservation Districts (SWCDs) are legally constituted, self governing units under the Hawaii Soil and Water Conservation Law, Chapter 180, Hawaii Revised Statutes. Our role is to carry out programs for the protection and conservation of soil and water resources. The Districts' responsibilities also include reviewing and providing comments on Maui County drainage and erosion control plans for land use changes, developments and subdivisions. (Chapter 20.08.080 Grubbing and Grading Permit Review). The Districts also assist in environmental education of the general public through school programs and other methods of recognition for conservation minded citizens.

The SWCDs exist under the State Department of Land and Natural Resources. Each has a board of directors consisting of five voting directors, and a number of associates. SWCD Directors are volunteer citizens from their respective communities, working to provide a healthy natural resources environment for the people by coordinating technical, financial, and educational resources.

All of the programs involving SWCDs are community based. SWCD directors welcome community input toward identifying natural resource problems. The SWCD Program carries out its activities in partnership with County, State, and Federal agencies.

To learn more about the Soil & Water Conservation Districts, visit the following websites:

- https://dlnr.hawaii.gov/swcd
- http://www.nacdnet.org/about/districts/index.phtml

People Land And Nature

SDA USDA Natural Resources Conservation Service District Conservationist Message

The cooperative efforts between the USDA-Natural Resources Conservation Service, Kahului Field Office, and the Maui Soil Water & Conservation District personnel are reaching out to the community to provide conservation technical assistance to the people we serve. Conservation technical assistance and Farm Bill Programs not only provide tools and resources to make a major difference in improving Maui's natural resources, but also working lands for production for the lives of farming and ranching families and the communities in which they live. The 2014 Farm Bill Programs address soil, water, air, plants, and animals at various levels of resource treatments on grassland, non-industrial forest land, and organic and conventional cropland through financial and technical assistance for the following programs; 1) Environmental Quality Incentives Program, 2) Conservation Stewardship, 3) Agricultural Management Assistance, 4) Regional Conservation Partnership Program, 5) Agriculture Conservation Easement Program-Wetland Reserve Easements, 6) Healthy Forest Reserve Program.

This has been an exciting year in partnering with the Maui SWCD's. Together we have a cooperative agreement which assists NRCS in the additional workload of the FY 2014 Farm Bill Conservation Programs and conservation technical assistance. The outcome has been very successful as we work together to increase the people we serve getting conservation on the ground. We are hopeful to continue these funding efforts

Maui County has a very diverse land base as well as agriculturists; we are currently working with more than seventy operators and increasing due to the closure of Hawaii Commercial Sugar Company. The NRCS Kahului Field office obligated more than \$600,000 dollars to operators who have resource concerns on pasture land, cropland and forestry which includes wildlife. At the Kahului Field Office Service Center we encourage producers and individuals wanting to know more about the 2014 Farm Bill and conservation technical assistance to please contact our office at 871-5500 Ext 107.

Mahalo nui loa to our partners for their continued support throughout the years. NRCS Kahului Field Office recognizes and appreciates the support and efforts of the Maui Soil and Water Conservation Districts, Hawaii Association of Conservation Districts, Maui County Farm Bureau, Hawaii Farmers Union, Mayor Alan Arakawa, Maui County Council Members, Department of Public Works, Environmental Management, Department of Health, Department of Land and Natural Resources, Maui Conservation Alliance, Maui Axis Deer Program, UH Maui Cooperative Extension Service, Maui Invasive Species Committee, East Maui Watershed Partnership, West Maui Mountains Watershed Partnership, Pu'u Kukui Watershed, Environmental Protection Agency, US Fish and Wildlife Service, USDA- Farm Service Agency and the Tri-Isle Resource Conservation & Development.

Ranae Ganske-Cerizo



http://www.nrcs.usda.gov/wps/portal/nrcs/main/pia/programs/farmbill/

The 2014 Farm Bill was enacted on February 7, 2014. The USDA Natural Resources Conservation Service offers voluntary Farm Bill conservation programs that benefit both agricultural producers and the environment.

http://www.nrcs.usda.gov/wps/portal/nrcs/main/pia/contact/

USDA NRCS and Maui SWCDs Kahului Field Office Staff



Ranae Ganske-Cerizo USDA NRCS District Conservationist



Carl Hashimoto USDA NRCS



Kahana Stone USDA NRCS Soil Conservationist



Ryan Woolbright USDA NRCS Civil Engineer



Maggie Kramp Maui SWCDs Administrative Assistant



Jason Hew Maui SWCDs Conservation Specialist

Hannah Lutgen, Maui SWCD Conservation Specialist was born and raised in Wisconsin, developing an interest in the natural world at



an early age. Hannah graduated with a B.S. degree in Sustainable Horticulture with a minor in Spanish from the University of Wisconsin-Stevens Point. She developed a deep appreciation and interest in the Hawaiian culture and landscape while learning about the flora and fauna of Hawaii during a college field biology course held in Hawaii in 2009. After graduation, Hannah did a 2 year internship on an organic farm in Wisconsin to gain invaluable hands on experience. During her farming apprenticeship she managed a cut flower CSA, completed the beginning farmers incubator course, and traveled to Mexico where she helped harvest and process coffee with an indigenous Mayan family deep in the Oaxacan Mountains. She also worked with the Farm to School Program and helped the Amish and conventional farmers organize and establish a producer-owned cooperative in rural central Wisconsin as an AmeriCorps member. After gaining valuable experience in farming vegetables, flowers, inoculating mushrooms,

raising and harvesting poultry and pigs, she yearned to learn and experience farming in a warmer, temperate climate. Hannah moved to the West Coast and worked/volunteered at a variety of farms from school gardens, biodynamic farms, grass fed beef, goat dairy, and permaculture in Northern California and Oregon for over 3 years. Her passion for agriculture, conservation, local food, working and communicating with farmers from diverse cultural backgrounds ignited her to move to Maui. After moving to Maui in January 2015, Hannah was ecstatic to be chosen to work for Maui Soil and Water Conservation Districts in July 2016. Although she is still a new transplant to Maui, she loves learning and helping local farmers achieve their conservation objectives.

DASHBOARD

west Maui Watershed Base

Education Outreach Marketing		2014-2015		2015-2016			(numbers	2016 - 2017 recorded up wetil May	Misc. Notes/Comments				
Conservation Awareness Program	Participants	ts Staff, Volunteers Cost Participants Staff, Volunteers Staff, Volunteers Staff, Volunteers		Staff, Volunteers Cost		cost does not include staff salary, directors/volunteers matching time							
Conduct Training	125	5			46	3			76	4		enrollment fluctuates, pending availability of school advisors	
Maui Contest	44	22	\$	1,005.60	30	27	\$	797.23	52	27	\$ 838.60	cost of food/beverage, awards, insurance	
State Contest	20	10	S	950.78	20	10	\$	1,144.55	20	10	\$ 1,942.07	cost of travel expenses for Maui team of 5 to	
National Contest	800	100	\$	9,912.23					650/33 states	100	\$ 10,000.00	compete in the state and national competition	
General Public Education	Participants	Staff, Volunteers		Cost	Participants	Staff, Volunteers		Cost	Participants	Staff, Volunteers	Cost	Misc. Notes/Comments	
Events: County Fair, Ag Fest, State Capitol Ag Awareness Day, HSAC,	difficult to measure	8	s	9,387.77	difficult to measure	10	s	5,649.25	difficult to measure	12		travel expenses, registration fees, printing of SWCD/HACD brochures	
SWCD Field Trip	23	6	\$	1,326.34					field trip scheduled fo	or June 22, 2017, HAC	D Annual Conference	featuring SWCD projects and/or cooperators	
Ag in the Classroom					700	20	una	vailable	958	20	unavailable	provide assistance to the Maui County Farm Bureau	
Annual Report	distribution count 250	6	5	990.18	distribution count 250	6	s	990.18	distribution count: 350	3	unavailable	cost of printing/binding, postage not included	
Website Development	Participants	Staff, Volunteers		Cost	Participants	Staff, Volunteers		Cost	Participants	Staff, Volunteers	Cost	Misc. Notes/Comments	
Develop Website	website under	5			Average montly 500	2			Average montly 679				
Training	construction	2	S		visits, 1147 page	3	\$	192.00	visits, 1296 page views,		\$ 192.00	website updates needs to be worked on	
Maintain Website	Construction				views				499 audience size	1			

Minimize Negative Impact on Natural Resources		2014 - 2015 2015-2016 2016 - 2017 (numbers recorded up until March 31, 2017)						2017)	Misc. Notes/Comments				
County Grading and Grubbing Permits			Acres		Cost	No. of Plans and/or Projects	Affected Acres	Cost	No. of Plans and/or Projects	Affected Acres		Cost	Total cost (engineering firms, contractors, etc.) difficult to measure. Salary for SVCD technical assistant to review plans; cost does not include SVCD administrative assista
Review Plans and Submit	40	500	\$ 21,124.50	61	660.547	\$ 21,215.50	40	590.86	\$	16,011.00	salary and director volunteer time		
Conservation Technical Assistance (CTA) and USDA Farm Bill (FB) Plans	No. of Plans and/or Projects	Acres	Cost	No. of Plans and/or Projects	Acres	Cost	No. of Plans and/or Projects	Acres	NRCS		Number CTA and FB plans, acres, and cost of conservation practices. Cost of application is amount requested for FB contracts. Most of theF		
FB Applications Received	56	1962.7	\$1,884,522.00	78	4433.1	\$ 2,317,929.09	86	3589.5	\$	1.098,187.09	amount requested for FB contracts. Most of the contracts (USDA funds for the cooperator) star		
FB Contracts Obligated	19	1104	\$ 869,019.62	24	1525.1	\$ 1,353,527.31	15	240.6	\$	482,568.53	as CTA planning. Cost benefit amount does not		
CTA Plans Pending Final Approval	13	291.4	\$ 434,839.74	33	692.15	\$ 680,247.14	24	1396.6	\$	777,311.32	include SWCD conservation specialist, NRCS stat		
CTA Plans Signed/Completed	29	805.9	\$1,047,682.64	11	81.5	\$ 9,881.73	5	325.6	\$	199,530.31	salary, and SWCD directors volunteer time.		
Follow-up/Deffered/Canceled Plans	6	49.2		9	149.05	\$ 116,846.29	5	159.1			,,,,,,,,,,,,,,,,,,,,,,,,,,,,,,,,,,,,,,,		
Watersheds	Phases/De	scription	Cost	Phases/D	Description	Cost	Phases/D	escription		Cost	Misc. Notes/Comments		
Upcountry Maui Watershed	Phases 6-7	+ laterals	\$28.55 million		ises, \$1,254,930; Ur ction Agreements, \$2						SWCDs will continue its lobbing efforts for through		
Lahaina Flood Control	Phases	3B, 4-5	\$ 22,567,000	Phases 3B, 4-5	on hold/unresolved	\$ 22,567,000	various sources for fi	ипах певава 10 сотря	tile tree	Среошиту маш	ui Watershed and Lahaina Flood Control Projects.		
Lahaina Temporary Flood Control Project		spections and expenses unavailable		annual inspection and maintenance		estimated cost \$3900.00			s	4,400.00	annual maintenance work expected to be done by the end of the fiscal year		
Coral Reef Initiative: West Maui Ridge to Reef Program	Ongoing	Ongoing Project \$ 62,072.74		Ongoin	Ongoing Project \$ 102,740.00		Ongoing Project		\$	65,095.15	secured state funds through DLNR for watershe coordination, 1/1/16-9/30/17		
West Maui Fire Prevention and Fire Erosion Stabilization Project				new p				Procurement and Native Seed Hydromulch Trials to Reduce Potential Post Fire Sediment Erosion		29,966.49	This project coincides with the Ridge to Ree Program		

49,688 acre planning area, comprised of the tanana. Wailea and Mo'oloa watersheds

SOILS TUNNEL

Built by James Ino, Artwork by Sarah Dorsey, and Painting Assisted by Hannah Lutgen Paint donated by Mae Nakahata and Warren Watanabe Project Cost Shared by the Four Maui Soil & Water Conservation Districts



























2017 Ag in the Classroom

By Jason Hew

The Maui County Farm Bureau hosted its annual Agriculture in the Classroom end of year event at Oskie Rice Arena on May 11th and 12th. The two day event hosted approximately 970 2nd graders and exposed them to different aspects of agriculture. There were 6 stations for the participants to visit presented by Monsanto, Maui Electric Company, Maui Soil & Water Conservation Districts (SWCDs), UH-Maui Master Gardeners/ College of Tropical Agriculture and Human Resources (CTAHR), Haleakala Ranch, and Haleakala Ranch- Conservation Partners in Agriculture. Each station discussed various topics related to agriculture, many with hands on activities for the students. Monsanto discussed the parts of a plant with students and gave them sweetcorn plants to bring home and grow. Maui Electric Company talked about nutrition and gave the students a pineapple snack. CTHAR/Master Gardeners talked about Hawaiian canoe plants and their importance to Hawaii's agriculture. Haleakala Ranch brought cows, goats, sheep, horses and their babies to talk to the kids about the relationship between moms and their babies and how to manage them in a ranching operation. The Haleakala Ranch Conservation Partners talked about watersheds and how conservation efforts affect our life on an island like Maui. The Maui SWCDs talked about what is soil, and how soil is important for human life. We began with asking the 2nd



Students looking at soil

graders what they though soil was made of, some with impressive answers. We then talked about what soil is, and how there is life within soil and the role of soils in our lives. After a brief discussion we had the students go through 2 exhibits.



Talking to the students about soil

The first was a trough with soil in it for the students to feel and observe. We asked them to look for the components that make up soil such as rocks, plant matter, and critters like earthworms. The second exhibit was a soils tunnel that we constructed and painted to represent being underground. All of the students were asked to go through the tunnel and look for things they would see if they were actually underground. The students had a great time getting dirty, and learning about soil.



Students going through the soils tunnel



We look forward to next year's Ag in the Classroom final event!



Photo Highlights of the Annual Conservation Awareness Program — Land Judging Contest













Where students used their knowledge about the physical features of soil, and factors affecting land use and classification, to evaluate 3 sites for the contest. The contest not only provides students with a fun way to learn about local soil and water resources, but it also taught them how to recognize resource concerns and how to address them with conservation practices.







1st Place
Kamehameha
2nd Place
King Kekaulike
3rd Place
Maui High School

Mahalo to the Following People for Helping Make the Maui Contest Possible:

Leo Tomita, Baldwin High School; David Stolzfus, Home School Soil Squad; Duane Iwamura, Kamehameha; David Rostetter, Maui High School; Andrew Wolski and James Ino, King Kekaulike; UHCTAHR Cooperative Extension Service - Robin Shimabuku, Norman Nagata, Nancy Ooki, and Cindy Reeves; USDA-NRCS - Kahana Stone, Ranae Ganske-Cerizo, Ryan Woolbright, and Carl Hashimoto; Jon Allen, Monsanto Hawaii; the HC&S Crew; Daniel Ornellas, DLNR; Patrick Ornellas, Maui County Farm Bureau; Jay Nobriga, West Maui SWCD; Richard Sylva, Central Maui SWCD/Tri-Isle RC&D; Buddy Nobriga, Nobriga's Ranch; Pamela Kanatarova, Earth Team Volunteer; and Maui SWCD Staff - Maggie Kramp, Jason Hew, and Hannah Lutgen



Oklahoma City Welcomes National Land and Range Judging







Congratulations to Kamehameha School Maui Team Nikki McGuire, Bendan Otani, Kaimana Idica, and Kupono Aguirre for Making it to the National Land Judging Contest

If you would like to make a donation towards the Maui Soil & Water Conservation Districts' education program and other conservation efforts, contact the Maui SWCDs at 808-871-5500 ext. 3 http://www.mauicountysoilandwater.org/

Continued Support Needed to Complete Watershed Projects

Lahaina Flood Control Project

The Lahaina Watershed Project, first proposed by West Maui SWCD, is a USDA-NRCS watershed project authorized under the Watershed Protection and Flood Prevention Act (PL-83-566). The Maui County Department of Public Works and the West Maui Soil and Water Conservation District are sponsoring this project to reduce sediment discharge to the ocean and provide flood protection to residential and commercial areas in the southern part of Lahaina town.

Problem: 1880-1980 over 25 damaging floods



1980 1992 **NRCS** Authorized



January 15, 2010 **Project Finally Breaks** Ground



First 3 phases completed. Funding is needed to complete the last 3 phases of the project.

Timeline:

Project Initiated

Upcountry Maui Watershed Project

The Upcountry waterline project was first proposed to USDA NRCS (formerly known

as Soil Conservation Service) by the Olinda-Kula Soil and Water Conservation District in 1982, and is a federally-authorized implementation project. The purpose of this project is to improve agricultural water supply to small farmers in the Upper Kula area of Maui through installation of a dedicated agricultural water distribution pipeline system which bypasses the domestic water treatment facility.

As of 2016, five out of seven phases of the mainline and one lateral have been completed. Funding is needed to complete design and construction of one mainline and three laterals.

Project sponsors: Hawaii Department of Agriculture, Olinda-Kula SWCD, and County of Maui Department of Water Supply

Lahaina Temporary Flood Control Project




Wes Nohara, West Maui SWCD Associate Director conducting annual inspection of the Lahaina Temporary Flood Control Project. Boulders and trash were found within the trough, posing potential disaster in the event of a major flood.

Delays due to funding and priorities, West Maui SWCD installed temporary flood protection measures above Lahaina in 2000 and have been inspecting and maintaining the temporary system since then. West Maui SWCD also continued to lobby for funding and implementation of the Lahaina Watershed project.

West Maui SWCD hired West Maui Land Company to do repairs and maintenance work through grant funds received from the County of Maui County. Goodfellow Brothers, Wes Nohara, and Jason Hew also donated their time to work on other areas of the temporary flood control system.



Photo (I-r): Jason Hew, Maui SWCD Conservation Specialist; Jay Nobriga, West Maui SWCD Chairman; Kimo Falconer, WMSWCD Director; and Jay Fujimoto, Hawaiian Dredging Construction Co., Inc. discussing the grading and grubbing plans for the U.S. DOT Federal Trans. Administration - Lahaina Bypass 1B-2 project. West Maui SWCD also expressed concerns about how this project could affect the Lahaina flood control project.













CARE FOR THE LAND & WATER CAN YOU DIG IT?



The construction industry has a high level of responsibility regarding **stormwater pollution prevention.** Stormwater runoff from construction activity can flow off disturbed areas and bring dirt, nutrients, and other pollutants directly into our streams and oceans.

- Plan construction in phases that will reduce areas of exposed ground.
- Utilize gravel or stabilized entrances/exits to reduce mud tracking from construction vehicle tires.
- Halt construction during periods of heavy rain.
- Clean equipment away from storm drains, and don't wash dirt or anything else down the drain.
- Cover stockpiles to reduce runoff.
- Control dust and wind erosion by stabilizing exposed surfaces.

Clean construction areas protect our streams and oceans!

Best Management
Practices (BMPs)
can reduce the
discharge of
pollutants. The
County requires
BMPs to be used on
ALL grading,
grubbing and
stockpiling projects.

Prevent Erosion from Soiling our Waters



County of Maui and Maui's Soil & Water Conservation Districts work together to protect natural resources and

Save our Soil!!

Southwest Maui Watershed Plan Gets Maui County Funding

The Southwest Maui Watershed Plan was developed for the Central Maui Soil and Water Conservation District in 2013 to provide sediment reduction measures for the 49,688 acre planning area comprised of the Hapapa, Wailea and Mo'oloa watersheds. The area extends from the summit of Haleakalā to the coastal areas of Kihei, Wailea, and Makena. Implementation projects developed by the Plan were meant to improve water quality throughout the watershed. Unfortunately, the Plan is not currently recognized as a priority watershed by the Environmental Protection Agency (EPA) or the Hawaii Department of Health (DOH) Clean Water Branch (CWB). Because of this, the Plan in its current condition is not eligible for federal 319 Grant Program funds and the various projects for improving water quality within the watershed are not able to be implemented.

The CMSWCD has been given four specific points to address in order to elevate our watershed's status:

- 1. The Plan must offer load reduction estimates for each of the proposed implementation projects listed in the watershed plan.
- 2. We need to develop a robust monitoring and assessment methodology to capture the effects of our implementation projects.
- 3. We need to create maps showing the specific locations where measurements will be taken and explain why these locales were chosen.
- 4. We need to develop a project timeline with milestones for determining project progression.

In 2017, through a County of Maui, Office of Economic Development grant, the District was able to create a Watershed Coordinator position whose job is to address the four points listed above. Michael Reyes was named watershed coordinator and has been working closely with Richard Sylva and Maggie Kramp to ensure the District's watershed plan is given priority status. Sampling efforts are underway in the gullies and gulches above Pi'ilani Highway in Kihei. Streams are being measured for Total Suspended Solids and flow using flow meters purchased through the County grant. Maps of the implementation project areas have begun to be created and a monitoring and assessment methodology is being developed.

The implementation projects proposed in the Southwest Maui Watershed Plan will reduce sediment load in the gullies and gulches flowing into the coastal waters of Kihei, Wailea and Makena. The project will help Maui County government, residents, visitors and businesses in various ways. For the county, less erosion will mean less property and road damage caused by flooding during heavy rain storm events. Local residents will benefit from clean waters, sustainable fisheries, safe roads, and a robust economy. Clear coastal waters promote tourism and the fishing industry.



Alae Gulch at Kekaulike 4/30/17





Taking flow measurements in Keokea Gulch mauka of Piilani Highway

We would like to thank Mayor Alan Arakawa, the Maui County Office of Economic Development, Maui County Council Budget and Finance Committee, and residents of Maui County for your support!



Taking flow measurements in Kulanihakoi Gulch just north of South Kihei Road.

Olinda-Kula SWCD, Est. 1948



Clark Hashimoto Chairman



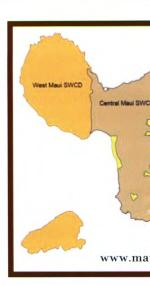
Garret Hew Vice Chairman



Neil Nakamura Secretary-Treasurer



Alan Nago Director





Koa Chang Director



Jacob Tavares
Director



Robin Shimabuku Associate Director

НАСО

Our Boards

Sixteen Soil & Water Conservation Districts

Olinda-Kula

Molokai-Lanai Waiakea West Oahu Puna Ka'u South Oahu Kona

Hana
East Kauai
West Kauai
West Maui
Mauna Kea

Central Maui Windward Oahu

Windward Oahu Hamakua Hawaii Soil & Water Cons

Department of Land

Hawaii Association of https://dlnr.h

VOLUNTEER BOARD

each board co 5 Voting Members - 3 el + Associate Directors - r



Federal

USDA - Natural Resources Conservation Service, Farm Service Agency, Forest Service; U.S. Environmental Protection Agency; U.S. Department of the Interior – Bureau of Land Management, Bureau of Reclamation, Fish and Wildlife Service

West Maui SWCD, Est. 1954



James J Nobriga Chairman



Daniel Pomaika'i Kauniaupio-Crozier Vice Chairman



Kimo Falconer Treasurer



Ian Swezey Secretary



Kainoa Casco Director



Wes Nohara Associate Director



Daniel Ornellas Associate Director



Dave Minami Associate Director



Hana SWCD, Est. 1953



JoLoyce Kaia Chairwoman



Annette Smith Secretary



Susan Cuffe Treasurer

ervation Law, Chapter 180

& Natural Resources

Conservation Districts

awaii.gov/swcd

National Association of Conservation Districts 3000 Conservation Districts Represents America http://www.nacdnet.org

Our mission

is to provide a healthy natural resources environment for the people by coordinating technical, financial, and educational resources.

OF DIRECTORS

nsists of

ected, 2 appointed on-voting members

Our Partners

State

epartment of Land & Natural Resources, epartment of Health - Clean Water Branch, University of -lawaii Cooperative Extension Service. Coastal Zone Management Program

County

County of Kauai, City & County of Honolulu, County of Maui, County of Hawaii



Non-Profit

Hawaii Farm Bureau Federation, Resource Conservation and Development - Garden Isle RC&D. Oahu RC&D, Tri-Isle RC&D, and Big Island RC&D



Associate Directors



Randal Moore





Frank Oliveira Director



Benjamin Villiarimo Director

Central SWCD, Est. 1957



Doug MacCluer Associate/Chairman





Mae Nakahata Secretary





Darren Strand Director







Richard Sylva

Michael Reyes



Healthy Soil is Full of Life at Fairyland Farm and Forest LLC

By Hannah Lutgen

Healthy soils are full of living microorganisms, animals, and insects. These critters decompose organic matter providing nutrients necessary for plant growth. Just like humans, plants need nutrients to grow. Humans rely on plants for food and oxygen to breathe. Soils abundant with living organisms produce healthy plants essential for animal and human nutrition.



Before Agroforestry Plan



After Agroforestry Planting Plan
Jenta Russell and Winsome in field of
kaboacha squash cropped between
tree rows. The tree rows border the
exterior side of the farm



Weed Control cardboard with black silage tarp

Jenta Russel, Fairyland Farm and Forest LLC is an outstanding cooperator that exemplifies this year's theme of *Healthy Soil is Full of Life*. Jenta Russell's farm, is located in the Central Maui district. Her mission is to use agroforestry, pastureland, and permaculture methods to regenerate and honor land while inspiring community. Jenta is a phenomenal cooperator because she has improved the health of her soil by implementing two conservation plans.

In the summer of 2016, Jenta heard about the SWCDs through a farmer who had a positive experience working with NRCS and the SWCD. Jenta discussed her agricultural objectives and concerns with me. We worked together to develop plans to achieve her agricultural objectives of planting a food forest, with native and non-native fruiting bodies, and pasture management.

At first, Jenta wanted to establish an Agroforestry system, which is a combination of trees and shrubs grown around crops. Jenta wanted help determine plant spacing in a 1 acre meadow dominated by invasive weeds. I created a conservation technical assistance (CTA) plan, which included a tree/shrubs planting design. The plan also incorporated a native windbreak to protect crops from damaging winds. Jenta stated that Maui SWCD conservation plan was extremely helpful. She is nearly finished with her agroforestry plan and has transformed the invasive meadow into a diverse multi-layered forest of fruit tree rows, intercropped with vegetables.

The health of her soil has significantly improved in numerous ways. Jenta used sustainable methods of weed control. Cattle browsed the field, then she laid cardboard with a black silage tarp on soil surface to solarize weeds. This method efficiently killed the weeds and prepared the soil for planting without tilling or using herbicides. Second, mulching with cardboard, old leaves and grass stems added carbon & nitrogen to the soil providing food for soil microbes. Third, she intercropped drought tolerant food crops such as Kabocha squash within and between tree rows to suppress weeds and conserve soil moisture. And now her soil is thriving with earthworms, beetles, and is rich in organic matter.

After her first successful Agroforestry plan, Jenta requested assistance for pasture management. Her goals are to be prepared for drought by providing sufficient forage to feed her cattle. Due to rocky, soil type and low rainfall, drought is an imminent threat in Jenta's pasture. The best alternative to manage her cattle operation is by following a NRCS pasture plan, which includes monitoring rainfall, adding cross fences to create more paddocks, and rotating cattle. With the



Close-up of what lies beneath the cardboard/silage tarp after 3-4 weeks. The decomposed grass, earthworm and fungal hyphae are indicators of healthy soil.



Monarch butterfly in Agroforest field indicates healthy soil & diversity of flowering plants.

for efforts in protecting Maui's natural resources.

help of NRCS and the Maui SWCD, Jenta will hopefully receive financial assistance to execute her plan. Regardless of funding, Jenta is committed to implementing her pasture plan to achieve her conservation objectives.

Prior to working with the Maui SWCD, Jenta continuously grazed 11 beef cows in both fields 1, 2 with one trough. During the planning process, I advised Jenta to close the gate, move cattle into 1 field and see what happens. After giving the grass a 30 day rest period in field 2, and she was astonished by the changes. The recovery period allowed desirable forage grasses to re-grow & set seed. The roots grew back, producing more grass seedlings in areas with exposed soil. Jenta appreciates the assistance she received from the Maui SWCD and NRCS in developing her pasture plan, and has already noticed improvements in soil health and pasture resiliency.

The Maui Soil and Water Conservation Districts would like to thank Jenta Russell, Fairyland Farm and Forest LLC for her donation of compost &





Continuous Grazing
Grass is eaten below stubble
height affecting root growth.






After 30 days of rest, grass is lush and healthy



Koa and Aalii windbreak row with cardboard/grass mulch.



earthworms for the agriculture in the classroom event. Furthermore, we applaud Jenta

To the Maui Soil & Water Conservation Districts . . . Preserving the best of Maui for future generations.



Kaanapali Land Management Corp.


Honoring our roots. Preserving our spirit.

The finest ice cream made fresh daily on Maui...



Now available in markets, restaurants and scooping parlors throughout Hawai`i

www.roselani.com





West Maui Fire Prevention and Post Fire Erosion Stabilization Supply Procurement and Native Seed Hydromulch Trials to Reduce Potential Sediment Erosion Project

By Jason Hew



Figure 1 Effects of fire and erosion on the landscape

The West Maui SWCD administered the West Maui Fire Prevention and Post Fire Erosion Stabilization Supply Procurement and Native Seed Hydromulch Trials to Reduce Potential Sediment Erosion project. The project manager was Pomaika'i Kaniaupio-Crozier, Vice Chair of the West Maui SWCD. One of the project's main goals was to improve coastal water quality and coral ecosystem function and health by reducing land-based pollution. To achieve this goal, the project needs to reduce the pollutant load to surface

water and groundwater through site specific actions and best management practices. The pollutant targeted in the project focused on sediments transported and deposited from water erosion. Lands in West Maui are

prone to fire, and once cleared are subject to mass erosion in storm events. Figure 1 shows the effects of a fire and erosion on the mountainous landscape of West Maui.

One objective of the project was to secure, test, and store post-fire stabilization materials. Some



Figure 3 Marker with minimal erosion



Figure 4 Marker that has experienced significant erosion

of the materials include fire suppression tools (fire control hand tools), hydromulching erosion control equipment and materials, and plant restoration supplies (native seeds, soil tests, etc.). The first 2 trial plots (10' X 10') using the native seed and hydromulching equipment were tested. The first plants to emerge were koa (*Acacia koa*) and aalii (*Dodonaea viscosa*) (Figure 2). The next step is to repeat the trial on a larger scale, a few hundred square feet. It is a little early to say if the plot was a success, but there is promise from the germination rate observed.



Figure 2 Koa sapling and aalii plants with hydromulch material

Evidence of post fire erosion is demonstrated with markers that have been placed in the ground in order to measure the amount of soil that has been eroded. Figure 3 shows a marker that is in an area that has not experienced much erosion, whereas Figure 4 depicts a marker that is in an area that has experienced a significant of soil loss.

Pomaika'i has been hugely influential in the creation and implementation of the project. He has a passion for conserving all natural resources. He is determined to create a program that minimizes the chance for mass erosion events using ahupua'a based management. This project has the potential to create a new way of managing lands effected by fire, not only on Maui or the state of Hawaii, but anywhere that can support the growth of native plant species.



Foreground - Pomaika'i (right) discussing the project with field trip participants Jay Nobriga (left), Hannah Lutgen (middle) and others (not shown in photo). Background - past fire location that has not reestablished vegetation due to erosion



close-up of past fire location





Sally Jewell, U.S. Secretary of the Interior and Pomaika'i Kaniaupio-Crozier

Pomaika'i Kaniaupio-Crozier, WMSWCD Vice Chairman, pictured in the middle of photo as a conch shell blower during the Hawaii Conservation Alliance opening ceremony at IUCN



Pomaika'i Kaniaupio-Crozier on IUCN panel discussion and presentation regarding unified practice of nature, culture, and spirit





Carlsmith Ball ...

A LIMITED LIABILITY LAW PARTNERSHIP

Thank you to the

Maui Soil & Water Conservation Districts

for their invaluable service to the community.

Maui Office Attorneys

Paul M. Ueoka Craig G. Nakamura Catherine L. M. Hall Nancy H. Zhao

One Main Plaza, Suite 400 2200 Main Street Wailuku, Maui, Hawaii 96793-1086 P 808.242.4535 F 808.244.4974

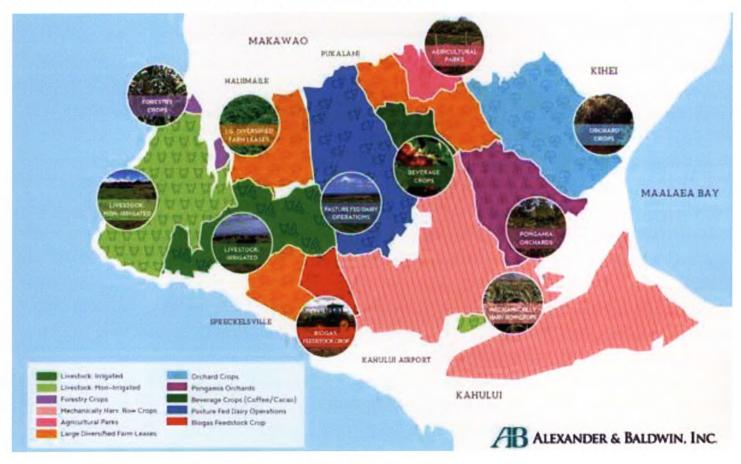
Carlsmith.com

The Maui News

A&B map shows possible uses for fallow sugar fields

LEE IMADA

Managing Editor leeimada@mauinews.com



A&B planning pongamia project on former HC&S land



A demonstration project to grow pongamia on old Hawaiian Commercial & Sugar Co. land in the Maalaea/north Kihei area could get underway in mid-May, an Alexander & Baldwin official said. The tree from India and Australia could produce 400 gallons of biofuel per acre from its seeds. -- TerViva photo

TRI-ISLE RESOURCE CONSERVATION AND DEVELOPMENT COUNCIL, INC.

The MISSION of Tri-Isle Resource Conservation & Development is to protect, preserve, develop and serve island communities with a focus on Maui County through the implementation, management and fiscal sponsorship of agricultural, civic, cultural, economic and environmental projects.

Our VISION is of a community where partnerships address problems and their solutions, and needs and opportunities in order to enrich the lives of all its members.



Who We Are

The Tri-isle RC&D Council is a community-based non-profit 501(c)(3) organization. A 12-member volunteer Board of Directors, representing all of Maui County governs the Tri-Isle RC&D Council.

History

In 1962, Congress established a unique program within the U.S. Department of Agriculture that empowered rural communities to improve themselves while protecting and developing their natural resources. The focus on local direction and control made Resource Conservation and Development one of the most successful rural development programs of the Federal Government. Currently there are three hundred seventy-five approved RC&D areas.

What We Do

TIRCD provides a mechanism for local residents and community leaders to work together and actively address community, economic, environmental, and agricultural needs. We help utilize the abilities, knowledge and energy of local volunteers to get projects done. Interested groups may approach TIRCD for project sponsorship by submitting a project proposal for consideration by the TIRCD Council.

The Council has taken a strong leader-ship role in community economic development, water quality issues, and environmental projects. In FY 2015 and FY 2016, TIRCD brought in and managed \$4,056,652.00 in public and private sector grants for over 200 different programs in Maui County. We administer, expend and audit these grant funds on a FY16 Operating Budget of \$372,000.00, of which \$161,568.00 are non-payroll costs.



Newly Installed 2017 Board of Directors of MNPDA

As Tri-Isle RC&D renews its membership with the Maui Non Profit Directors Association, we would like to congratulate our non profit colleagues/leaders. MNPDA 2017 Officers and Board of Directors, Photo (I-r): Immediate Past President Paul Tonnessen, Friends of the Children's Justice Center; Director Caroline Killhour, Hui Noeau; Treasurer Sherri Dodson, Habitat for Humanity; Vice President Bevanne Bowers, Mediation Services of Maui; Secretary Richard Carr, Habitat for Humanity; President Debbie Cabebe, MEO, Inc.; Director Laksmi Abraham, Maui United Way; Director Cesar Gaxiola, J. Walter Cameron Center

Contact Us or Donate to:

Tri-Isle RC&D, P.O. Box 338, Kahului, HI 96733 244 Papa Place, Suite 101, Kahului, HI 96732 Phone: (808) 871-1010, Email: Tri-Isle@Tri-Isle.org

Tri-Isle Resource Conservation and Development Council, Inc. has these major programs around which its functional expenses are expended from its grants and other income.

Environment and Watershed Protection and Restoration

Projects in this category are important to watersheds on each island in Maui County. These watersheds, which are in the uplands, are important to the environmental health of the lands below them. It is crucial that these projects continue to protect all lands and ecosystems of our ahupua'a, the traditional mountain-to-the-sea land divisions on each island. All of Maui County's watersheds are recipients of these projects. It is important to realize that these watershed projects enjoy public funding support from all governments; federal, state and county and, increasingly, from private foundations as well. It is also important that we become facilitative and collaborative in an inter-active and inter-connected system of watershed protection, restoration and management.

Invasive Species Eradication, Mitigation and Remediation

Projects in this category become more important each year, as new invasive species on the islands of Maui County, and throughout Hawai'i, are identified. These species not only upset the ecosystems and habitats of our native species, but also infringe on the quality of life of an increasingly urban population, especially on the island of Maui. It is important that these projects continue as many of our native flora and fauna continue to be on endangered species lists. These projects also need resources to continue to educate the general public, including visitors to these islands, about the importance of conservation, environmental protection and natural resource development. Of particular concern is the increase of invasive species, especially ungulates, on former sugar cane lands now lying fallow. It is important that we keep in touch with the Maui County Government, as it becomes more pro-active, at the local level, to eradicate, mitigate and remediate invasive species on all three islands.

Native Forests, Ecosystems, and Habitat Protection and Restoration

The indigenous ecosystems of the islands of Maui County continue to be compromised and are in demise, decreasing in size and less able to positively contribute to the environments and climates so important to island life. These projects need to continue, as our native flora and fauna (contribute to how our environments and ecosystems) are major contributors to the nurturing of our climate and weather. These projects also need resources to continue to educate the general public, and visitors to these islands, about the importance of conservation, environmental protection, and natural resource development. Our membership in the Maui Conservation Alliance (MCA) helps us to understand and seek new funding streams, as well as to work with new and emerging environmental and resource conservation projects.

Indigenous Species Protection and Restoration

As a critical number of our native flora and fauna are on endangered species lists, projects in this category help keep these species as viable components within our environments and ecosystems. It is important to understand that we have already lost many of our indigenous species and that we must protect, replenish and repopulate the remaining species on all the island of Maui County. These projects also need resources to continue to educate the general public, and visitors to these islands, about the importance of conservation, environmental protection and natural resource development. Our membership in the Maui Conservation Alliance (MCA) helps us to understand and seek new funding streams, as well as to work with new and emerging environmental and resource conservation projects.

Social, Community, Cultural, Civic and Economic Development

Maui County is a culturally, socially and ethnically diverse jurisdiction. Our mission was expanded, through a strategic planning process in 2012, and revised in 2015, to include projects that build, nurture and improve quality of life for the people living in our communities. These projects contribute to social, cultural, environmental, health, and political factors important to civic and community life on all the islands of Maui County. These projects become more important as the population of Maui County continues to grow both in numbers and diversity. We work with emerging community organizations that have innovative projects, including events, which need a combination of public and private funding, as well as donations from the general public, in order to fulfill their goals and objectives.



HPHA Conference



Phase II Bench Installation, Kamaole Beach Park



Planners of the 2017 4-H
Upcountry Fair: Former Tri-Isle
RC&D Project Coordinator
Barry Gay, Ginger Camara,
Kumu Napua Greig, and Tri-Isle
RC&D Executive Director
John Hau'oli Tomoso



Annual Strategic Planning October 4, 2016

We are fortunate to have legislators who believe farming is the backbone of our community, and that the soil and water conservation program will preserve our resources for future generations. They have helped our program with financial aid both locally and statewide

The Maui Soil and Water Conservation Districts and the people of Maui want to express our thanks and appreciation to the following Senators and Representatives for their active support of the SWCDs in Maui County. Due to their efforts, the Maui Soil and Water Conservation Districts have been able to accomplish their objectives.



Senator J. Kalani English District 7 Hana, East and Upcountry Maui, Molokai, Lanai, Ka-



Senator Rosalyn H. Baker District 6 South and West Maui



Senator Gilbert S.C. Keith-Agaran District 5 Wailuku, Waihee, Kahului







Representative Kyle T. Yamashita District 12 Sprecklesville, Pukalani, Makawao, Kula, Keokea, Ulupalakua, Kahului

Representative Angus L.K. McKelvey District 10 West Maui, Maalaea, North Kihei





Representative Lvnn DeCoite District 13 Haiku, Hana, Kaupo, Kipahulu, Nahiku, Paia, Kahoolawe, Molokini, Lanai, Molokai, Molokini

Representative Kaniela Ing District 11 Kihei, Wailea, Makena





Representative Justin Woodson District 9 Kahului, Puunene, Old Sand Hills, Maui Lani

The Maui Soil and Water Conservation Districts sincerely appreciate and thank the Maui County Council Members for their active support for the SWCD program in Maui County.

The Maui County Council Members are our strongest unifying factor in the soil and water conservation movement. They help our program with financial aid and believe the soil and water conservation district program will preserve our community for future generations.

Mike White Council Chair Makawao-Haiku-Paia






Don S. Guzman Council Vice Chair Kahului



Yuki Lei Sugimura Council Member Upcountry



Alika Atay Council Member Wailuku, Waihe'e, Waikapu



Robert Carroll Council Member East Maui



Elle Cochran Council Member West Maui



Riki Hokama Council Member Lanai



Kelly T. King Council Member South Maui



Stacy Crivello Council Member Molokai









FARM CREDIT SERVICES OF HAWAII, ACA

Federal Land Bank Assn. of Hawaii, FLCA • Hawaii Production Credit Assn.

Farmers, Ranchers, Fishermen and Country Home Owners NEED AN AGRICULTURAL LOAN?

To purchase open land, build a dwelling, operating loans, line of credit, equipment purchase, truck or automobile purchase, livestock purchase, refinance a mortgage or an agreement of sale.

Both the Federal Land Bank Association of Hawaii, FLCA and Hawaii Production Credit Association can custom design a loan to meet your needs.

We offer long term loans, short term loans, competitive interest rate programs, flexible repayment schedules, and excellent loan servicing options.

We also have programs for young, beginning, and minority farmers, as well as small farming operations.



CALL ONE OF OUR LOAN OFFICERS

OAHU OFFICE • 99-860 Iwaena Street, Aiea, HI 96701 • Phone: 808-836-8009 • Fax: 808-836-8610 • www.hawaiifarmcredit.com

HILO OFFICE • 988 Kinoole Street, Hilo, HI 96720 Phone: 808 836-8009 • Fax: 808 961-5494

NEIGHBOR ISLANDS • Toll Free 1-800-894-4996

FCS of Hawaii, ACA is part of the Farm Credit System, a nationwide system of leading agricultural financial institutions which started in 1917. FCS of Hawaii, ACA has been doing business in Hawaii since 1966 through its subsidiary the Federal Land Bank Association of Hawaii, FLCA. The FCS of Hawaii, ACA is not a Federal Agency of the Federal Government.

Nationwide Mortgage Licensing System ID# 613610