

WPOD ZONE A

WPOD ZONE B - 2 year

WPOD ZONE C - 10 year

2013 PARCEL



WPOD zones were delineated by the University of Hawaii Department of Geology & Geophysics utilizing fixed distance for the ZONE A nearest the well and Time of Travel (TOT) criteria for Zones B and C using the USGS 3-dimensional numerical groundwater model, MODFLOW, followed by the particle tracking program, MODPATH.

ZONE A - Direct chemical contamination zone. A 50-foot radius around each well to provide protection from vandalism, tampering, or other threats to each well site.

ZONE B - Indirect microbial contamination zone. Consists of the surface area overlying the portion of the aquifer that contributes water to the well within a 2-year time-of-travel distance.

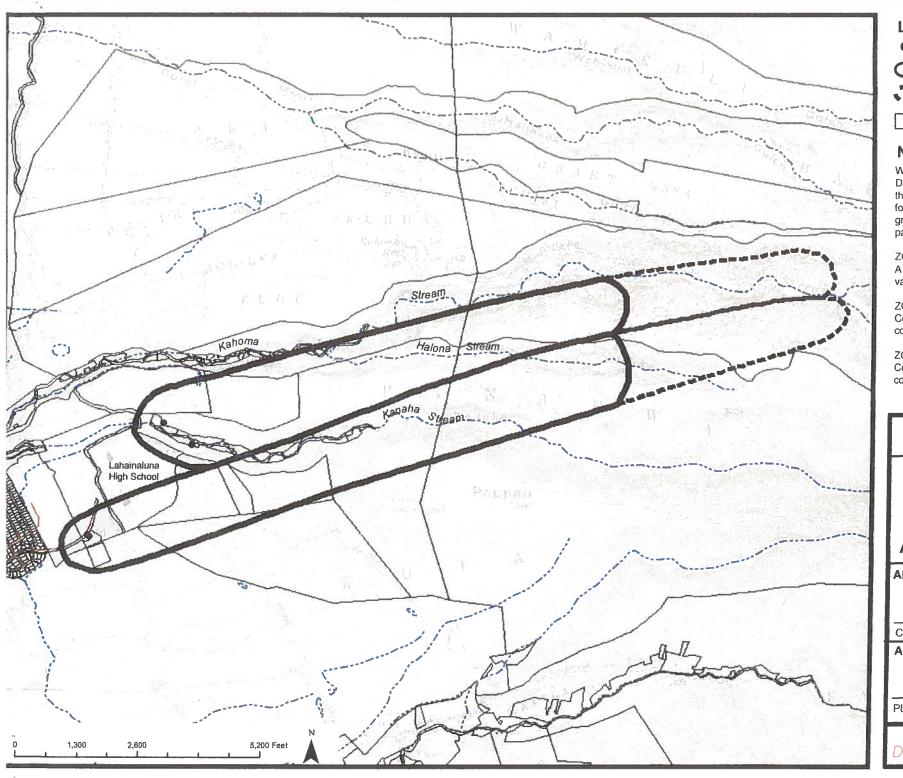
ZONE C - Indirect chemical contamination zone. Consists of the surface area overlying the portion of an aquifer that contributes water to the well within a 10-year time-of-travel distance.

OFFICE OF THE COUNTY CLERK

200 SO. HIGH ST., WAILUKU, MAUI, HAWAII 96793

WELLHEAD PROTECTION OVERLAY DISTRICT MAP No. 1 **AREA SOUTH-EAST OF NAPILI, MAUI**

APPROVED:		PUBLIC HEARING:
COUNTY CLERK	DATE	ADOPTED BY COUNCIL:
APPROVED:		ADOPTED BY MAYOR:
PLANNING DIRECTOR	DATE	BILL No./YEAR

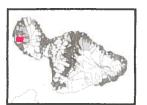


WPOD ZONE A

WPOD ZONE B - 2 year

WPOD ZONE C - 10 year

2013 PARCEL



NOTE:

WPOD zones were delineated by the University of Hawaii Department of Geology & Geophysics utilizing fixed distance for the ZONE A nearest the well and Time of Travel (TOT) criteria for Zones B and C using the USGS 3-dimensional numerical groundwater model, MODFLOW, followed by the particle tracking program, MODPATH.

ZONE A - Direct chemical contamination zone.

A 50-foot radius around each well to provide protection from vandalism, tampering, or other threats to each well site.

ZONE B - Indirect microbial contamination zone.

Consists of the surface area overlying the portion of the aquifer that contributes water to the well within a 2-year time-of-travel distance.

ZONE C - Indirect chemical contamination zone. Consists of the surface area overlying the portion of an aquifer that contributes water to the well within a 10-year time-of-travel distance.

OFFICE OF THE COUNTY CLERK

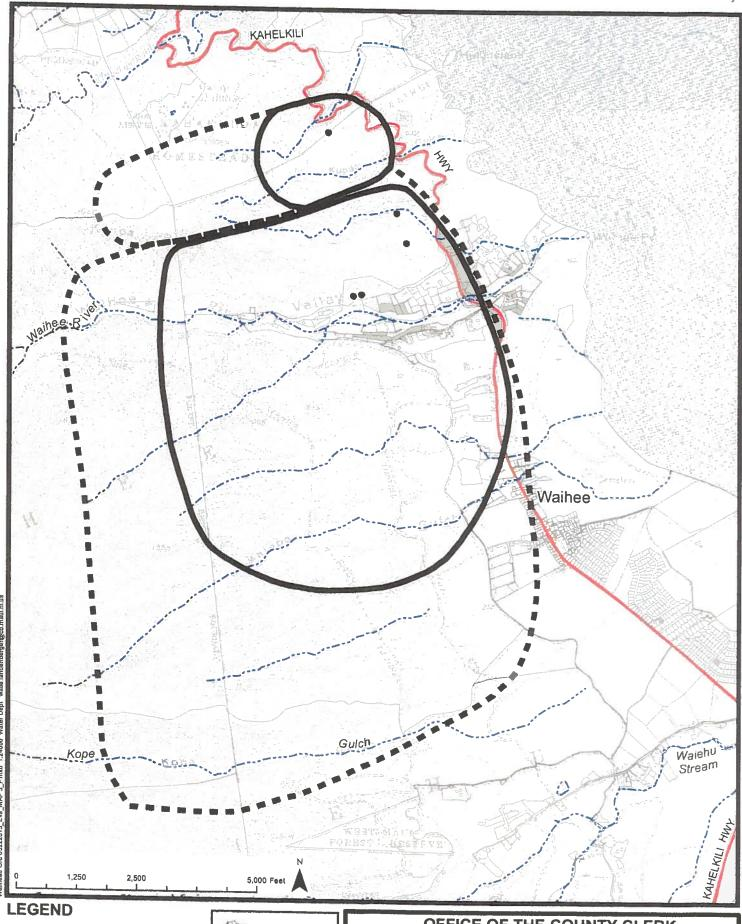
200 SO. HIGH ST., WAILUKU, MAUI, HAWAII 96793

WELLHEAD PROTECTION OVERLAY DISTRICT MAP No. 2

AREA NORTH-EAST OF LAHAINA TOWN, MAUI

APPROVED:		PUBLIC HEARING:
COUNTY CLERK	DATE	ADOPTED BY COUNCIL:
APPROVED:		ADOPTED BY MAYOR:
PLANNING DIRECTOR	DATE	BILL No./YEARORDINANCE No

DRAFT 04



WPOD ZONE A

WPOD ZONE B - 2 year

WPOD ZONE C - 10 year

2013 PARCEL

NOTE:

WPOD zones were delineated by the University of Hawaii Department of Geology & Geophysics utilizing fixed distance for the ZONE A nearest the well and Time of Travel (TOT) criteria for Zones B and C using the USGS 3-dimensional numerical groundwater model, MODFLOW, followed by the particle tracking program, MODPATH.

ZONE A - Direct chemical contamination zone. A 50-foot radius around each well to provide protection from vandalism, tampering, or other threats to each well site.

ZONE B - Indirect microbial contamination zone. Consists of the surface area overlying the portion of the aquifer that contributes water to the well within a 2-year time-of-travel distance.

ZONE C - Indirect chemical contamination zone.

Consists of the surface area overlying the portion of an aquifer that contributes water to the well within a 10-year time-of-travel distance.

OFFICE OF THE COUNTY CLERK

200 SO. HIGH ST., WAILUKU, MAUI, HAWAII 96793

WELLHEAD PROTECTION OVERLAY DISTRICT MAP No. 3 KAHAKALOA TO WAIHEE, MAUI

APPROVED:

PUBLIC HEARING:

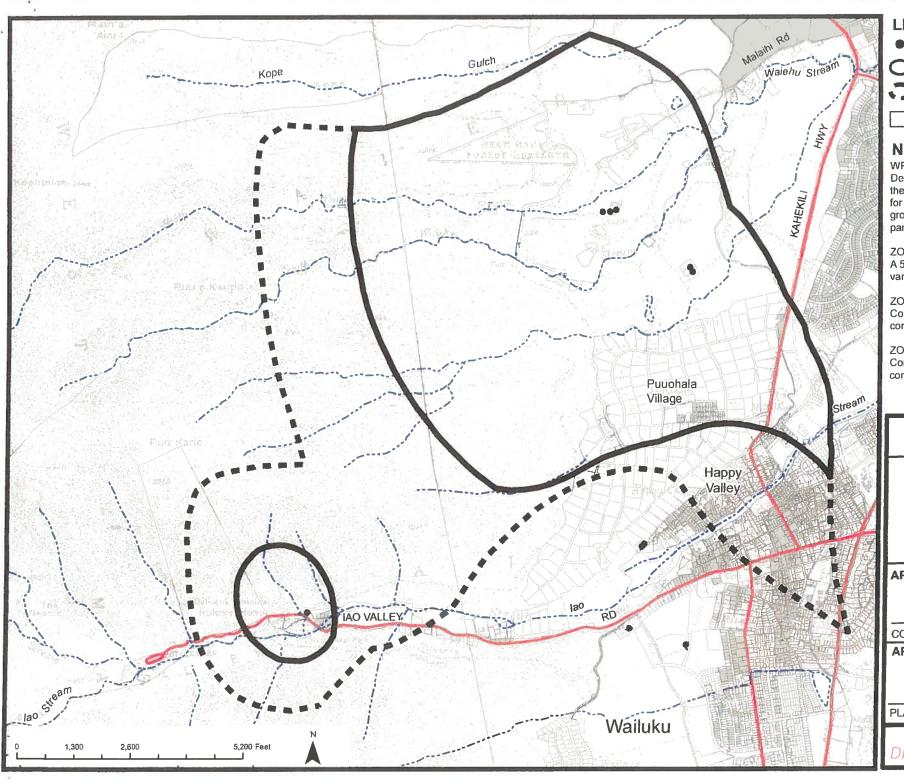
ADOPTED BY COUNCIL:

APPROVED:

ADOPTED BY MAYOR:

PLANNING DIRECTOR DATE ORDINANCE No.

DRAFT 04 WPOD Map 3



WPOD ZONE A





2013 PARCEL



NOTE:

WPOD zones were delineated by the University of Hawaii Department of Geology & Geophysics utilizing fixed distance for the ZONE A nearest the well and Time of Travel (TOT) criteria for Zones B and C using the USGS 3-dimensional numerical groundwater model, MODFLOW, followed by the particle tracking program, MODPATH.

ZONE A - Direct chemical contamination zone. A 50-foot radius around each well to provide protection from vandalism, tampering, or other threats to each well site.

ZONE B - Indirect microbial contamination zone. Consists of the surface area overlying the portion of the aquifer that contributes water to the well within a 2-year time-of-travel distance.

ZONE C - Indirect chemical contamination zone.

Consists of the surface area overlying the portion of an aquifer that contributes water to the well within a 10-year time-of-travel distance.

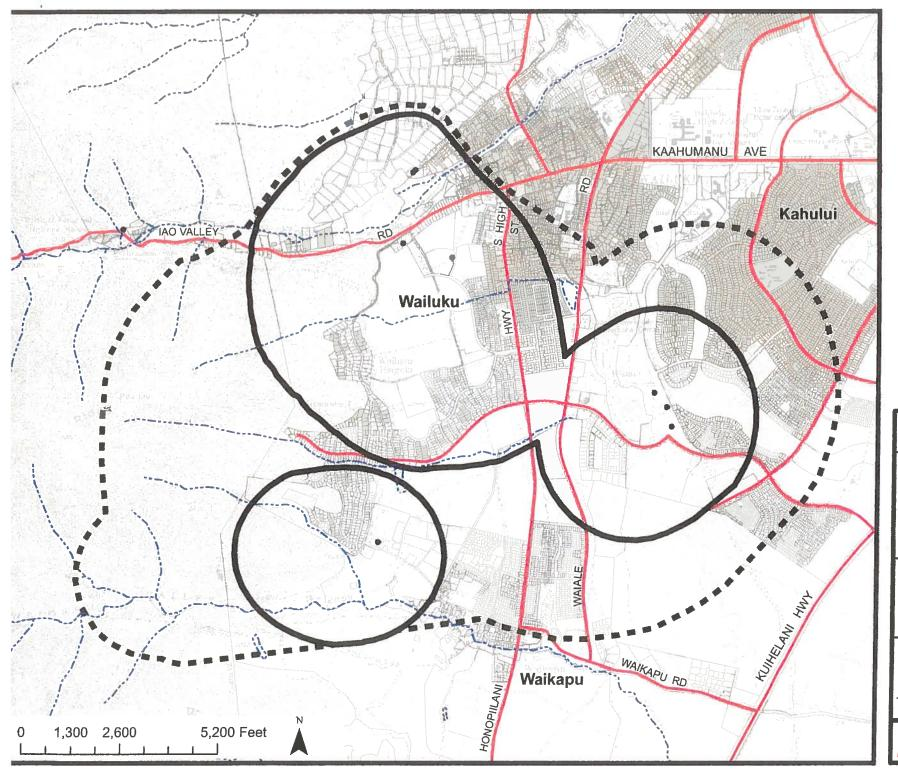
OFFICE OF THE COUNTY CLERK

200 SO. HIGH ST., WAILUKU, MAUI, HAWAII 96793

WELLHEAD PROTECTION OVERLAY DISTRICT MAP No. 4 KOPE GULCH TO IAO STREAM, MAUI

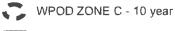
APPROVED:		PUBLIC HEARING:
		ADOPTED BY COUNCIL:
COUNTY CLERK D	ATE	OGGINGIE.
APPROVED:		ADOPTED BY MAYOR:
		BILL No./YEAR
PLANNING DIRECTOR D	ATE	ORDINANCE No.

DRAFT 04



WPOD ZONE A









NOTE:

WPOD zones were delineated by the University of Hawaii Department of Geology & Geophysics utilizing fixed distance for the ZONE A nearest the well and Time of Travel (TOT) criteria for Zones B and C using the USGS 3-dimensional numerical groundwater model, MODFLOW, followed by the particle tracking program, MODPATH.

ZONE A - Direct chemical contamination zone. A 50-foot radius around each well to provide protection from vandalism, tampering, or other threats to each well site.

ZONE B - Indirect microbial contamination zone. Consists of the surface area overlying the portion of the aquifer that contributes water to the well within a 2-year time-of-travel distance.

ZONE C - Indirect chemical contamination zone.

Consists of the surface area overlying the portion of an aquifer that contributes water to the well within a 10-year time-of-travel distance.

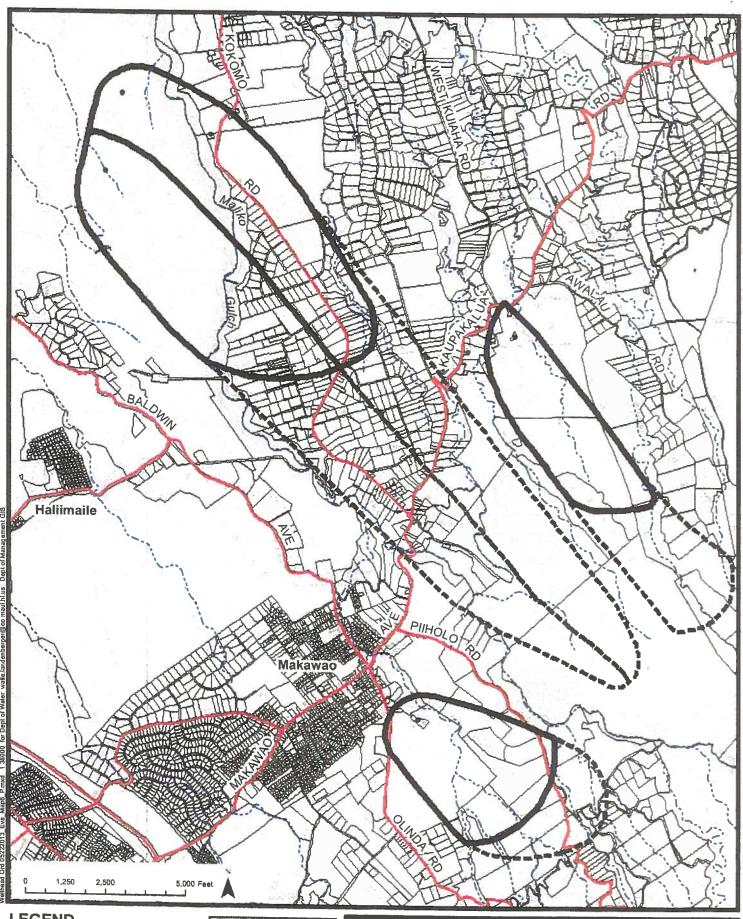
OFFICE OF THE COUNTY CLERK

200 SO. HIGH ST., WAILUKU, MAUI, HAWAII 96793

WELLHEAD PROTECTION OVERLAY DISTRICT MAP No. 5 IAO STREAM TO WAIKAPU, MAUI

<u> </u>		
APPROVED:		PUBLIC HEARING:
COUNTY CLERK DA	TE	ADOPTED BY COUNCIL:
APPROVED:		ADOPTED BY MAYOR:
PLANNING DIRECTOR DA	TE	BILL No./YEAR

DRAFT 04



WPOD ZONE A

WPOD ZONE B - 2 year

WPOD ZONE C - 10 year

2013 PARCEL



NOTE:

WPOD zones were delineated by the University of Hawaii Department of Geology & Geophysicsutilizing fixed distance for the ZONE A nearest the well and Time of Travel (TOT) criteria for Zones B and C using the USGS 3-demensional numerical groundwater model, MODFLOW, followed by the particle tracking program, MODPATH.

ZONE B is intended to designate a conservatiive estimate of the area that may contribute bacteria and viruses to the wellhead.

A 2-year TOT criterion is based on survival times for bacteria and viruses in soil and groundwater.

ZONE C is based on a 10-year TOT to allow sufficient time to implament management and remedial measures to mitigate contamination from accidential contaminant spills and other causes.

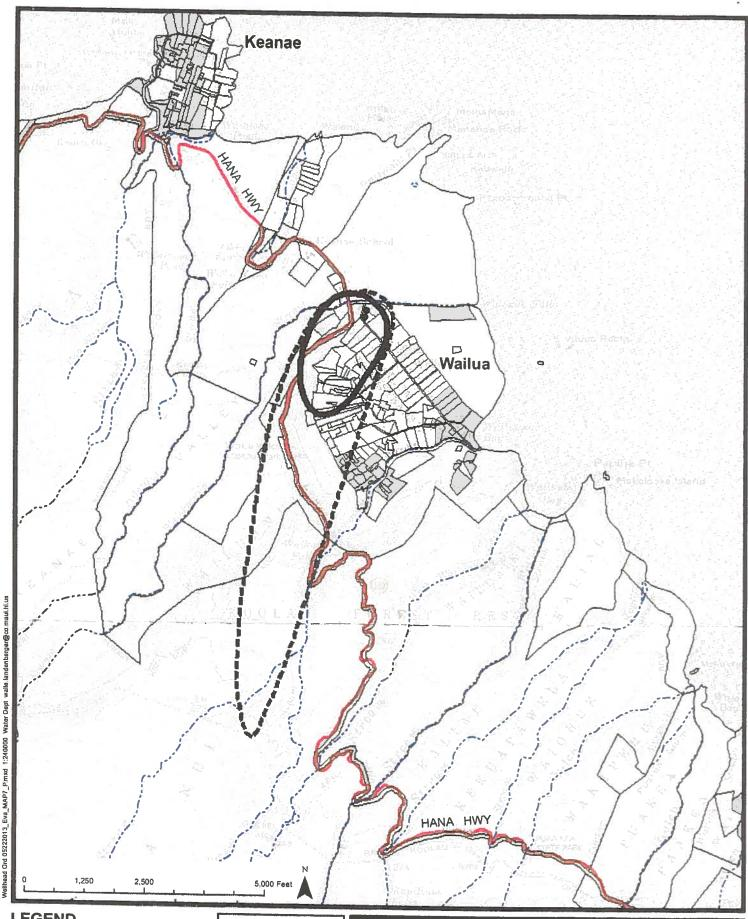
OFFICE OF THE COUNTY CLERK

200 SO. HIGH ST., WAILUKU, MAUI, HAWAII 96793

WELLHEAD PROTECTION OVERLAY DISTRICT

NONOWO - PIINOLO - AVVALAU, IVIAUI		
APPROVED:	PUBLIC HEARING:	
COUNTY CLERK DATE	ADOPTED BY COUNCIL:	
APPROVED:	ADOPTED BY MAYOR:	
DI ANNINO SIDESTOR	BILL No./YEAR	
PLANNING DIRECTOR DATE	ORDINANCE No.	

DRAFT 03 WPOD Map



WPOD ZONE A

WPOD ZONE B - 2 year

WPOD ZONE C - 10 year

2013 PARCEL

NOTE:

WPOD zones were delineated by the University of Hawaii Department of Geology & Geophysics utilizing fixed distance for the ZONE A nearest the well and Time of Travel (TOT) criteria for Zones B and C using the USGS 3-dimensional numerical groundwater model, MODFLOW, followed by the particle tracking program, MODPATH.

ZONE A - Direct chemical contamination zone. A 50-foot radius around each well to provide protection from vandalism, tampering, or other threats to each well site.

ZONE B - Indirect microbial contamination zone. Consists of the surface area overlying the portion of the aquifer that contributes water to the well within a 2-year time-of-travel distance.

ZONE C - Indirect chemical contamination zone. Consists of the surface area overlying the portion of an aquifer that contributes water to the well within a 10-year time-of-travel distance.



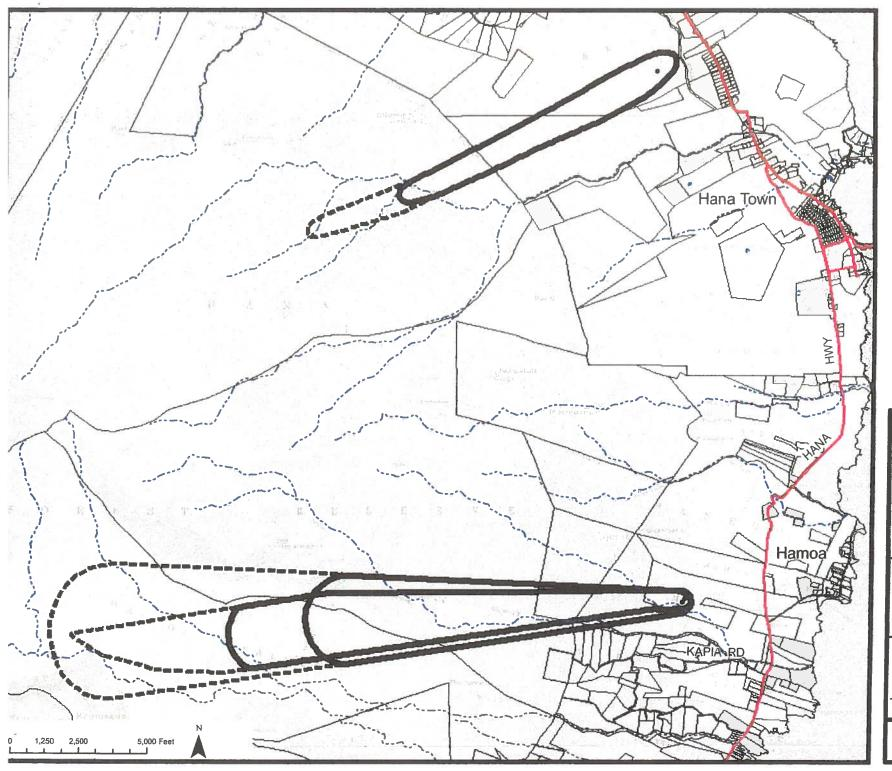
200 SO. HIGH ST., WAILUKU, MAUI, HAWAII 96793

WELLHEAD PROTECTION **OVERLAY DISTRICT** MAP No. 7

KEANAE - WAILUA, MAUI

APPROVED:		PUBLIC HEARING:
		ADOPTED BY
COUNTY CLERK	DATE	COUNCIL: ————
APPROVED:		ADOPTED BY MAYOR:
		BILL No./YEAR
PLANNING DIRECTOR	DATE	ORDINANCE No.
MOD Man 7		

DRAFT 03



WPOD ZONE A





2013 PARCEL



NOTE:

WPOD zones were delineated by the University of Hawaii Department of Geology & Geophysics utilizing fixed distance for the ZONE A nearest the well and Time of Travel (TOT) criteria for Zones B and C using the USGS 3-dimensional numerical groundwater model, MODFLOW, followed by the particle tracking program, MODPATH.

ZONE A - Direct chemical contamination zone.
A 50-foot radius around each well to provide protection from vandalism, tampering, or other threats to each well site.

ZONE B - Indirect microbial contamination zone. Consists of the surface area overlying the portion of the aquifer that contributes water to the well within a 2-year time-of-travel distance.

ZONE C - Indirect chemical contamination zone.

Consists of the surface area overlying the portion of an aquifer that contributes water to the well within a 10-year time-of-travel distance.

OFFICE OF THE COUNTY CLERK

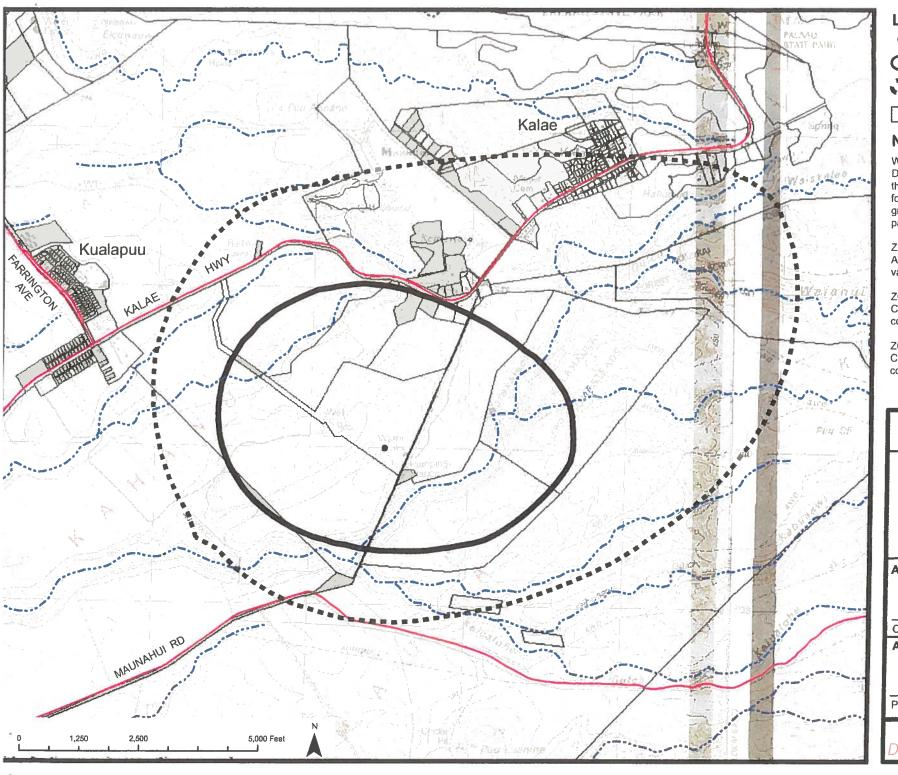
200 SO. HIGH ST., WAILUKU, MAUI, HAWAII 96793

WELLHEAD PROTECTION OVERLAY DISTRICT MAP No. 8

KAWAIPAPA GULCH TO WAIHOI VALLEY, MAUI

APPROVED:		PUBLIC HEARING:
COUNTY CLERK	DATE	ADOPTED BY COUNCIL:
APPROVED:		ADOPTED BY MAYOR:
PLANNING DIRECTOR	DATE	BILL No./YEAR
PLANNING DIRECTOR	DATE	ORDINANCE No. ————

DRAFT 03



WPOD ZONE A



WPOD ZONE C - 10 year

2013 PARCEL

NOTE:

WPOD zones were delineated by the University of Hawaii Department of Geology & Geophysics utilizing fixed distance for the ZONE A nearest the well and Time of Travel (TOT) criteria for Zones B and C using the USGS 3-dimensional numerical groundwater model, MODFLOW, followed by the particle tracking program, MODPATH.

ZONE A - Direct chemical contamination zone.
A 50-foot radius around each well to provide protection from vandalism, tampering, or other threats to each well site.

ZONE B - Indirect microbial contamination zone.

Consists of the surface area overlying the portion of the aquifer that contributes water to the well within a 2-year time-of-travel distance.

ZONE C - Indirect chemical contamination zone.

Consists of the surface area overlying the portion of an aquifer that contributes water to the well within a 10-year time-of-travel distance.

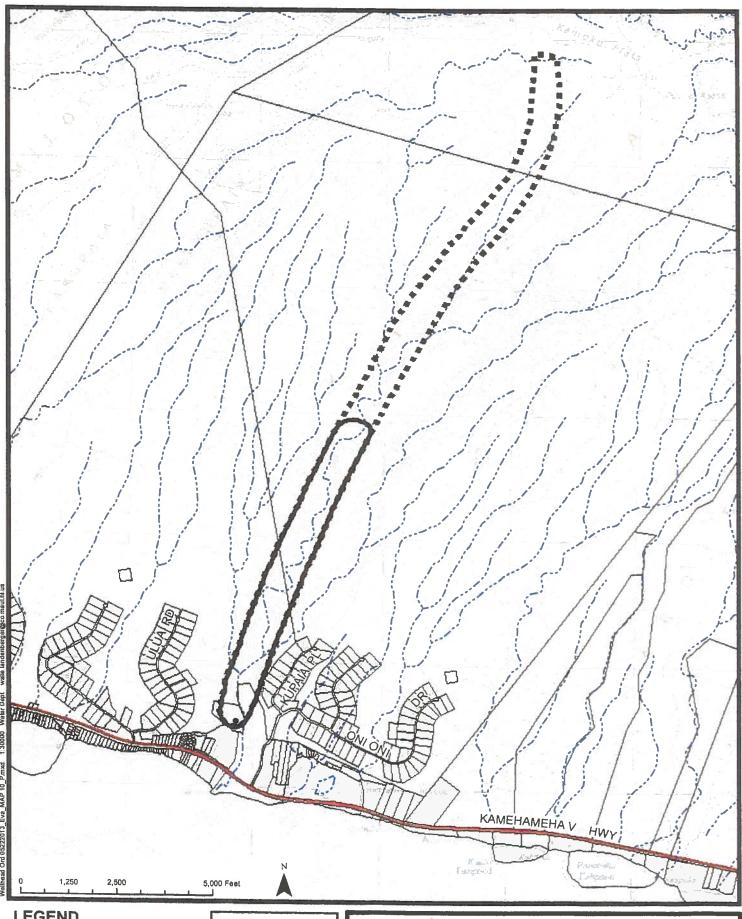
OFFICE OF THE COUNTY CLERK

200 SO. HIGH ST., WAILUKU, MAUI, HAWAII 96793

WELLHEAD PROTECTION OVERLAY DISTRICT MAP No. 9 AREA SOUTH OF KALAE, MOLOKAI

		
APPROVED:		PUBLIC HEARING:
COUNTY CLERK DA	TE	ADOPTED BY COUNCIL:
APPROVED:		ADOPTED BY MAYOR:
PLANNING DIRECTOR DA	TE	BILL No./YEAR

DRAFT 03



WPOD ZONE A

WPOD ZONE B - 2 year

WPOD ZONE C - 10 year

2013 PARCEL

NOTE:

WPOD zones were delineated by the University of Hawaii Department of Geology & Geophysicsutilizing fixed distance for the ZONE A nearest the well and Time of Travel (TOT) criteria for Zones B and C using the USGS 3-demensional numerical groundwater model, MODFLOW, followed by the particle tracking program, MODPATH.

ZONE B is intended to designate a conservatiive estimate of the area that may contribute bacteria and viruses to the wellhead.

A 2-year TOT criterion is based on survival times for bacteria and viruses in soil and groundwater.

ZONE C is based on a 10-year TOT to allow sufficient time to implament management and remedial measures to mitigate contamination from accidential contaminant spills and other causes.

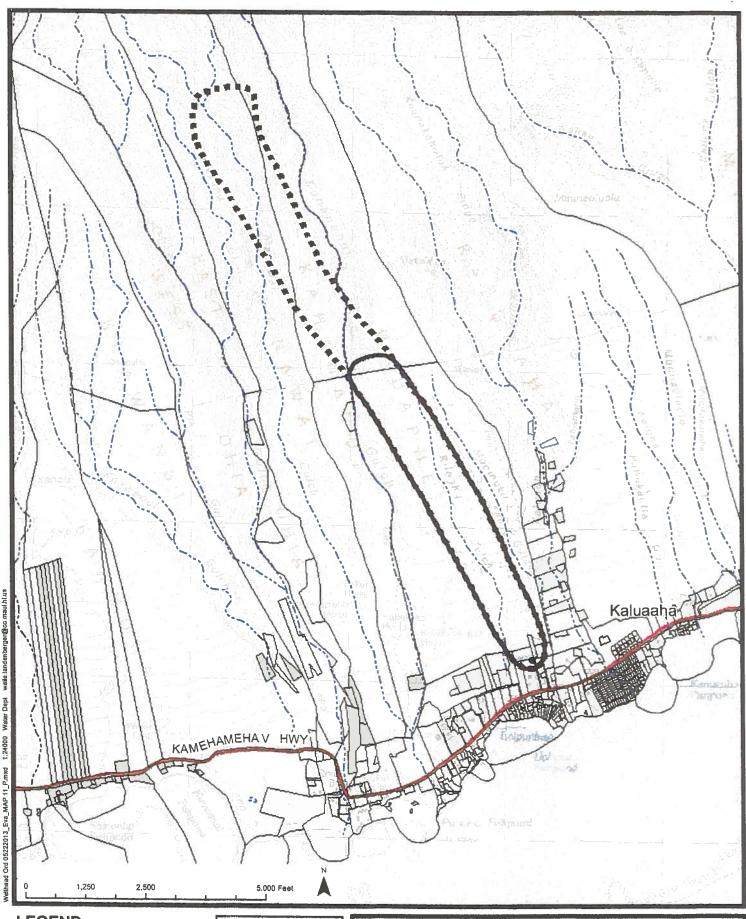


200 SO. HIGH ST., WAILUKU, MAUI, HAWAII 96793

WELLHEAD PROTECTION **OVERLAY DISTRICT MAP No. 10** KAWELA, MOLOKAI

APPROVED:	PUBLIC HEARING:
DATE_ COUNTY CLERK	ADOPTED BY COUNCIL:
APPROVED:	ADOPTED BY MAYOR:
PLANNING DIRECTOR DATE	BILL No./YEARORDINANCE No

WPOD Map DRAFT 03



WPOD ZONE A

WPOD ZONE B - 2 year
WPOD ZONE C - 10 year

2013 PARCEL



NOTE:

WPOD zones were delineated by the University of Hawaii Department of Geology & Geophysicsutilizing fixed distance for the ZONE A nearest the well and Time of Travel (TOT) criteria for Zones B and C using the USGS 3-demensional numerical groundwater model, MODFLOW, followed by the particle tracking program, MODPATH.

ZONE B is intended to designate a conservatiive estimate of the area that may contribute bacteria and viruses to the wellhead.

A 2-year TOT criterion is based on survival times for bacteria and viruses in soil and groundwater.

ZONE C is based on a 10-year TOT to allow sufficient time to implament management and remedial measures to mitigate contamination from accidential contaminant spills and other causes.

OFFICE OF THE COUNTY CLERK

200 SO. HIGH ST., WAILUKU, MAUI, HAWAII 96793

WELLHEAD PROTECTION OVERLAY DISTRICT MAP No. 11

UALAPUE, MOLOKAI		
APPROVED:	PUBLIC HEARING:	
DATE_ COUNTY CLERK	ADOPTED BY COUNCIL:	
APPROVED:	ADOPTED BY MAYOR:	
PLANNING DIRECTOR DATE	BILL No./YEAR	
14/00014 44		

DRAFT 03 WPOD Map 11