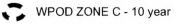
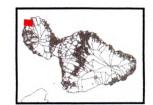


WPOD ZONE A





2013 PARCEL



NOTE:

WPOD zones were delineated by the University of Hawaii Department of Geology & Geophysics utilizing fixed distance for the ZONE A nearest the well and Time of Travel (TOT) criteria for Zones B and C using the USGS 3-dimensional numerical groundwater model, MODFLOW, followed by the particle tracking program, MODPATH.

ZONE A - Direct chemical contamination zone.

A 50-foot radius around each well to provide protection from vandalism, tampering, or other threats to each well site.

ZONE B - Indirect microbial contamination zone. Consists of the surface area overlying the portion of the aquifer that contributes water to the well within a 2-year time-of-travel distance.

ZONE C - Indirect chemical contamination zone.

Consists of the surface area overlying the portion of an aquifer that contributes water to the well within a 10-year time-of-travel distance.

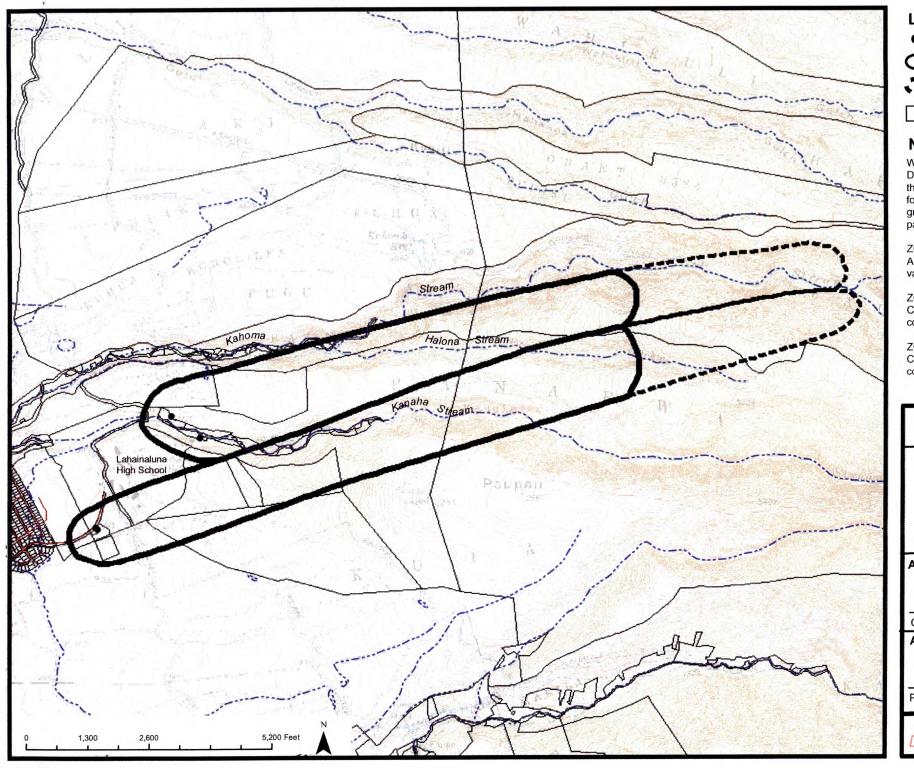
OFFICE OF THE COUNTY CLERK

200 SO. HIGH ST., WAILUKU, MAUI, HAWAII 96793

WELLHEAD PROTECTION OVERLAY DISTRICT MAP No. 1 AREA SOUTH-EAST OF NAPILI, MAUI

APPROVED:		PUBLIC HEARING:
COUNTY CLERK	DATE	ADOPTED BY COUNCIL:
APPROVED:		ADOPTED BY MAYOR:
		BILL No./YEAR
PLANNING DIRECTOR	DATE	ORDINANCE No. —————

DRAFT 03

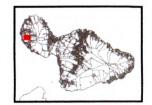


WPOD ZONE A

WPOD ZONE B - 2 year

WPOD ZONE C - 10 year

2013 PARCEL



NOTE:

WPOD zones were delineated by the University of Hawaii Department of Geology & Geophysics utilizing fixed distance for the ZONE A nearest the well and Time of Travel (TOT) criteria for Zones B and C using the USGS 3-dimensional numerical groundwater model, MODFLOW, followed by the particle tracking program, MODPATH.

ZONE A - Direct chemical contamination zone.
A 50-foot radius around each well to provide protection from vandalism, tampering, or other threats to each well site.

ZONE B - Indirect microbial contamination zone. Consists of the surface area overlying the portion of the aquifer that contributes water to the well within a 2-year time-of-travel distance.

ZONE C - Indirect chemical contamination zone. Consists of the surface area overlying the portion of an aquifer that contributes water to the well within a 10-year time-of-travel distance.

OFFICE OF THE COUNTY CLERK

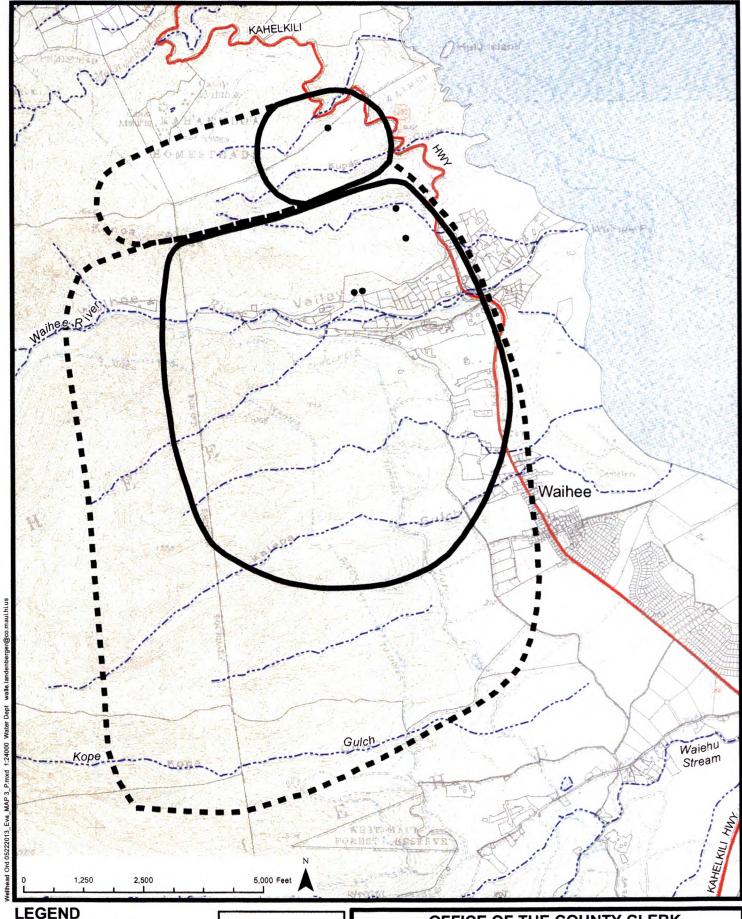
200 SO. HIGH ST., WAILUKU, MAUI, HAWAII 96793

WELLHEAD PROTECTION OVERLAY DISTRICT MAP No. 2

AREA NORTH-EAST OF LAHAINA TOWN, MAUI

APPROVED:		PUBLIC HEARING:
		ADOPTED BY
COUNTY CLERK	DATE	COUNCIL: ————
APPROVED:		ADOPTED BY MAYOR:
		BILL No./YEAR
PLANNING DIRECTOR	DATE	ORDINANCE No. ————

DRAFT 04



WPOD ZONE A

WPOD ZONE B - 2 year

WPOD ZONE C - 10 year



NOTE:

WPOD zones were delineated by the University of Hawaii Department of Geology & Geophysics utilizing fixed distance for the ZONE A nearest the well and Time of Travel (TOT) criteria for Zones B and C using the USGS 3-dimensional numerical groundwater model, MODFLOW, followed by the particle tracking program, MODPATH.

ZONE A - Direct chemical contamination zone. A 50-foot radius around each well to provide protection from vandalism, tampering, or other threats to each well site.

ZONE B - Indirect microbial contamination zone. Consists of the surface area overlying the portion of the aquifer that contributes water to the well within a 2-year time-of-travel distance.

ZONE C - Indirect chemical contamination zone. Consists of the surface area overlying the portion of an aquifer that contributes water to the well within a 10-year time-of-travel distance.

OFFICE OF THE COUNTY CLERK

200 SO. HIGH ST., WAILUKU, MAUI, HAWAII 96793

WELLHEAD PROTECTION OVERLAY DISTRICT MAP No. 3 KAHAKALOA TO WAIHEE, MAUI

APPROVED:

COUNTY CLERK

APPROVED:

APPROVED:

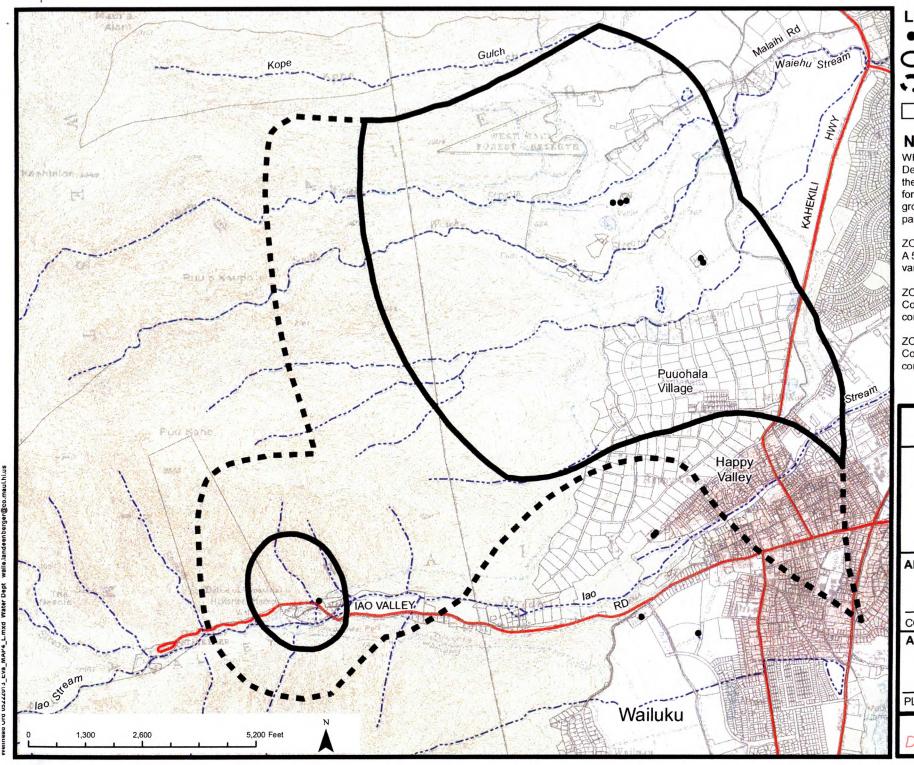
APPROVED:

ADOPTED BY
COUNCIL:

ADOPTED BY
MAYOR:

BILL No./YEAR
ORDINANCE No.

DRAFT 04



WPOD ZONE A

WPOD ZONE B - 2 year

WPOD ZONE C - 10 year

2013 PARCEL



NOTE:

WPOD zones were delineated by the University of Hawaii Department of Geology & Geophysics utilizing fixed distance for the ZONE A nearest the well and Time of Travel (TOT) criteria for Zones B and C using the USGS 3-dimensional numerical groundwater model, MODFLOW, followed by the particle tracking program, MODPATH.

ZONE A - Direct chemical contamination zone.
A 50-foot radius around each well to provide protection from vandalism, tampering, or other threats to each well site.

ZONE B - Indirect microbial contamination zone. Consists of the surface area overlying the portion of the aquifer that contributes water to the well within a 2-year time-of-travel distance.

ZONE C - Indirect chemical contamination zone.

Consists of the surface area overlying the portion of an aquifer that contributes water to the well within a 10-year time-of-travel distance.

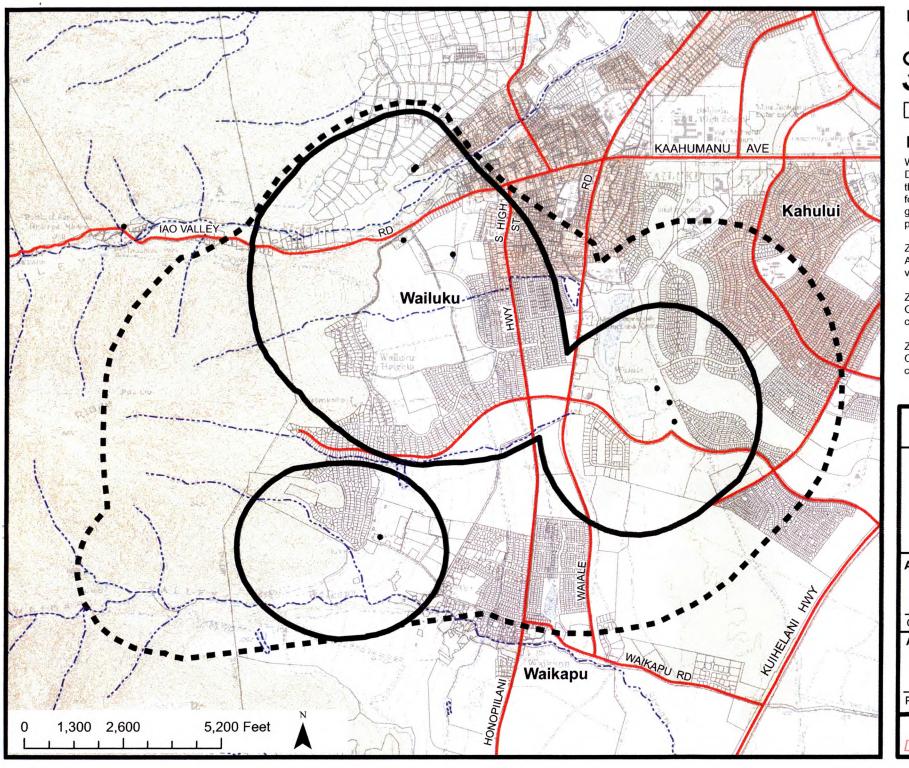
OFFICE OF THE COUNTY CLERK

200 SO. HIGH ST., WAILUKU, MAUI, HAWAII 96793

WELLHEAD PROTECTION OVERLAY DISTRICT MAP No. 4 KOPE GULCH TO IAO STREAM, MAUI

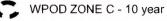
APPROVED:		PUBLIC HEARING:
COUNTY CLERK	DATE	ADOPTED BY COUNCIL:
APPROVED:		ADOPTED BY MAYOR:
PLANNING DIRECTOR	DATE	BILL No./YEAR
E ANTINIO BINEO FOR	DATE	CINDING INC.

DRAFT 04



WPOD ZONE A





2013 PARCEL



NOTE:

WPOD zones were delineated by the University of Hawaii Department of Geology & Geophysics utilizing fixed distance for the ZONE A nearest the well and Time of Travel (TOT) criteria for Zones B and C using the USGS 3-dimensional numerical groundwater model, MODFLOW, followed by the particle tracking program, MODPATH.

ZONE A - Direct chemical contamination zone. A 50-foot radius around each well to provide protection from vandalism, tampering, or other threats to each well site.

ZONE B - Indirect microbial contamination zone. Consists of the surface area overlying the portion of the aquifer that contributes water to the well within a 2-year time-of-travel distance.

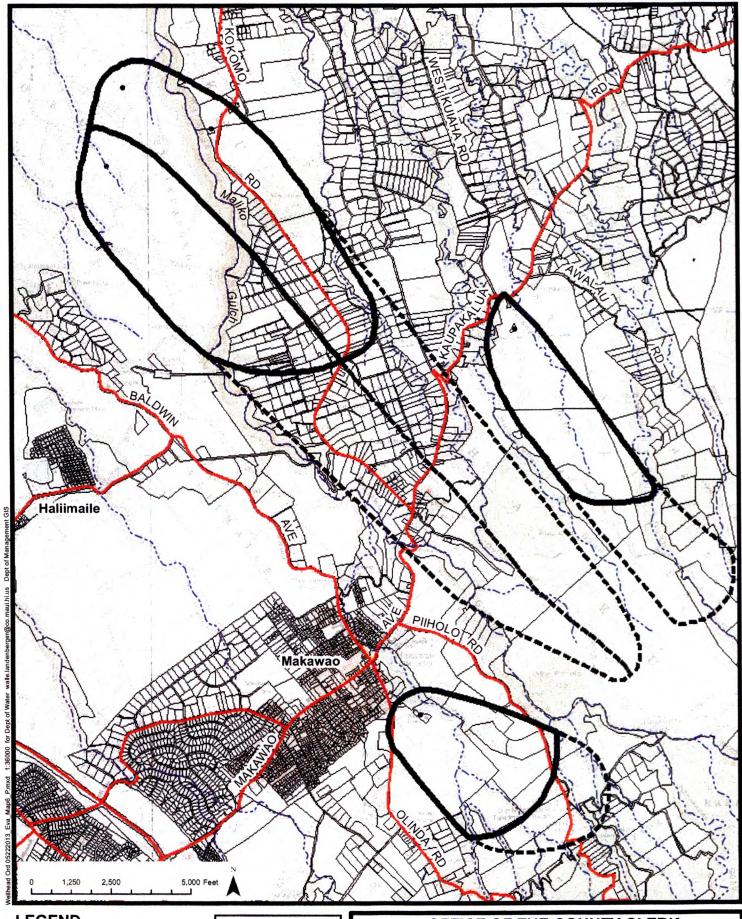
ZONE C - Indirect chemical contamination zone. Consists of the surface area overlying the portion of an aquifer that contributes water to the well within a 10-year time-of-travel distance.

OFFICE OF THE COUNTY CLERK

200 SO. HIGH ST., WAILUKU, MAUI, HAWAII 96793

WELLHEAD PROTECTION OVERLAY DISTRICT MAP No. 5 IAO STREAM TO WAIKAPU, MAUI

APPROVED:		PUBLIC HEARING:
COUNTY CLERK	DATE	ADOPTED BY COUNCIL:
APPROVED:		ADOPTED BY MAYOR:
PLANNING DIRECTOR	DATE	BILL No./YEAR
ORAFT 04 WPOD Map 5		



WPOD ZONE A

WPOD ZONE B - 2 year

WPOD ZONE C - 10 year

2013 PARCEL



NOTE:

WPOD zones were delineated by the University of Hawaii Department of Geology & Geophysicsutilizing fixed distance for the ZONE A nearest the well and Time of Travel (TOT) criteria for Zones B and C using the USGS 3-demensional numerical groundwater model, MODFLOW, followed by the particle tracking program, MODPATH.

ZONE B is intended to designate a conservatiive estimate of the area that may contribute bacteria and viruses to the wellhead.

A 2-year TOT criterion is based on survival times for bacteria and viruses in soil and groundwater.

ZONE C is based on a 10-year TOT to allow sufficient time to implament management and remedial measures to mitigate contamination from accidential contaminant spills and other causes.

OFFICE OF THE COUNTY CLERK

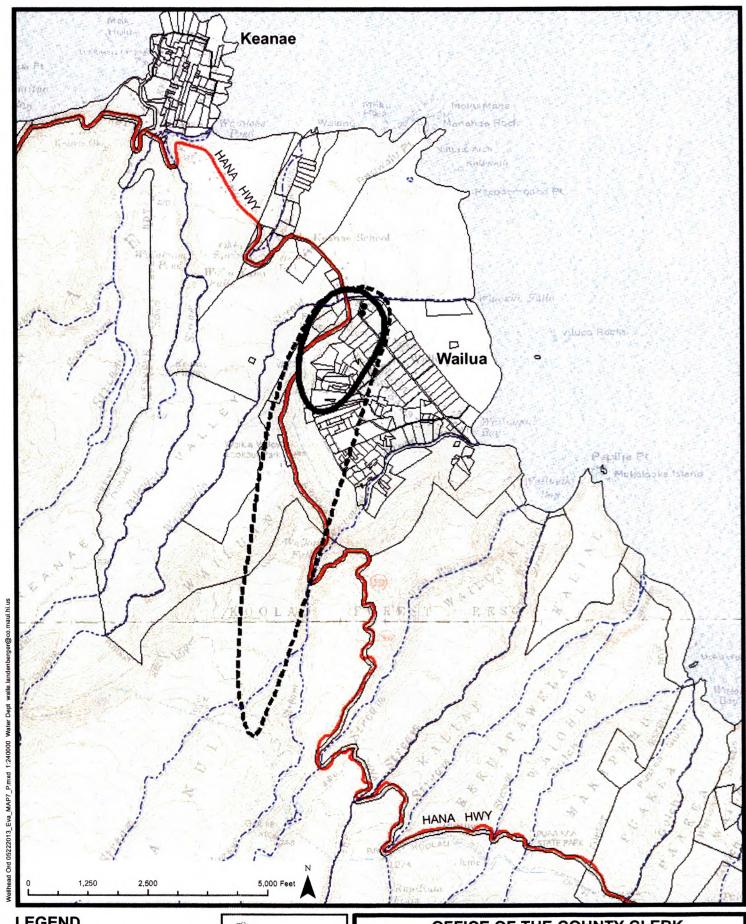
200 SO. HIGH ST., WAILUKU, MAUI, HAWAII 96793

WELLHEAD PROTECTION OVERLAY DISTRICT MAP No. 6

KOKOMO - PIIHOLO - AWALAU, MAUI

itoitoino		/
APPROVED:		PUBLIC HEARING:
COUNTY CLERK	DATE	ADOPTED BY COUNCIL:
APPROVED:		ADOPTED BY MAYOR:
		BILL No./YEAR
PLANNING DIRECTOR	DATE	ORDINANCE No. ————

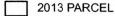
DRAFT 03 WPOD Map 6



WPOD ZONE A

WPOD ZONE B - 2 year

WPOD ZONE C - 10 year



NOTE:

WPOD zones were delineated by the University of Hawaii Department of Geology & Geophysics utilizing fixed distance for the ZONE A nearest the well and Time of Travel (TOT) criteria for Zones B and C using the USGS 3-dimensional numerical groundwater model, MODFLOW, followed by the particle tracking program, MODPATH.

ZONE A - Direct chemical contamination zone. A 50-foot radius around each well to provide protection from vandalism, tampering, or other threats to each well site.

ZONE B - Indirect microbial contamination zone. Consists of the surface area overlying the portion of the aquifer that contributes water to the well within a 2-year time-of-travel distance.

ZONE C - Indirect chemical contamination zone. Consists of the surface area overlying the portion of an aquifer that contributes water to the well within a 10-year time-of-travel distance.

OFFICE OF THE COUNTY CLERK

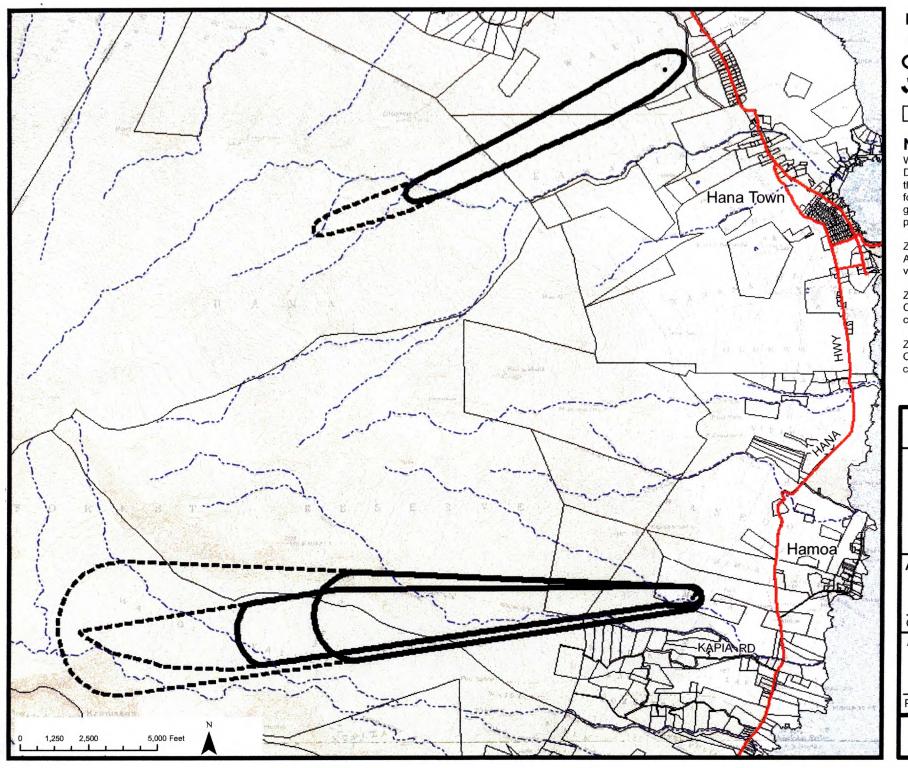
200 SO. HIGH ST., WAILUKU, MAUI, HAWAII 96793

WELLHEAD PROTECTION **OVERLAY DISTRICT** MAP No. 7

KEANAF - WAILUA MAUI

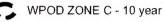
NEANAL - WAILON, MAOI		
APPROVED:		PUBLIC HEARING:
COUNTY CLERK	DATE	ADOPTED BY COUNCIL:
APPROVED:	DATE	ADOPTED BY
AFFROVED.		MAYOR:
		BILL No./YEAR
PLANNING DIRECTOR	DATE	ORDINANCE No.

DRAFT 03

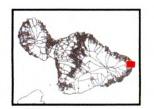


WPOD ZONE A

WPOD ZONE B - 2 year



2013 PARCEL



NOTE:

WPOD zones were delineated by the University of Hawaii Department of Geology & Geophysics utilizing fixed distance for the ZONE A nearest the well and Time of Travel (TOT) criteria for Zones B and C using the USGS 3-dimensional numerical groundwater model, MODFLOW, followed by the particle tracking program, MODPATH.

ZONE A - Direct chemical contamination zone. A 50-foot radius around each well to provide protection from vandalism, tampering, or other threats to each well site.

ZONE B - Indirect microbial contamination zone. Consists of the surface area overlying the portion of the aquifer that contributes water to the well within a 2-year time-of-travel distance.

ZONE C - Indirect chemical contamination zone. Consists of the surface area overlying the portion of an aquifer that contributes water to the well within a 10-year time-of-travel distance.

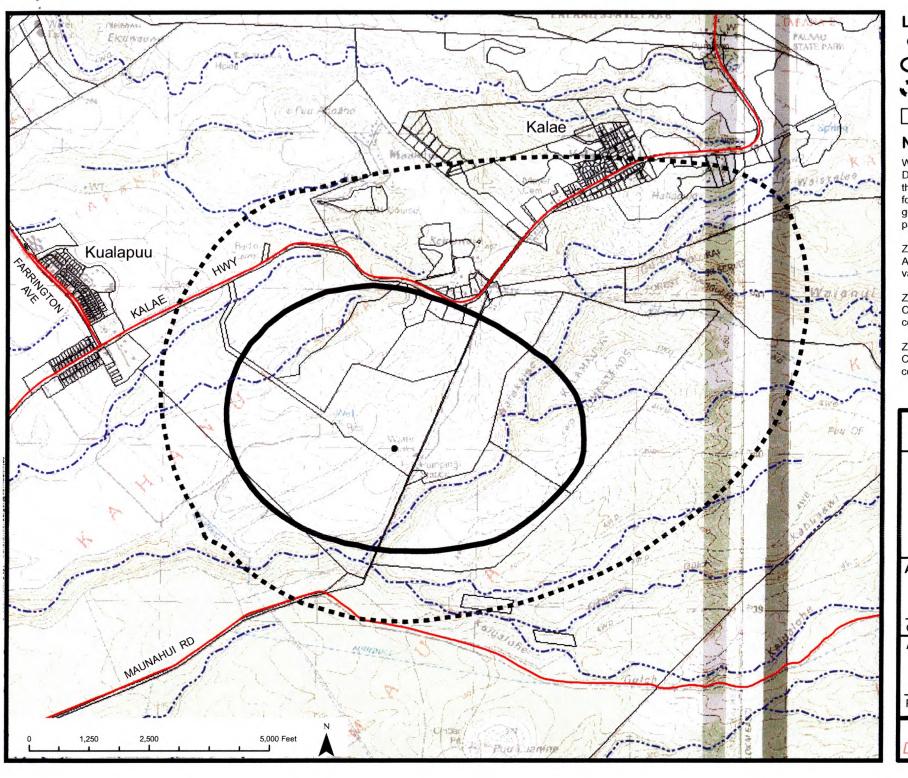
OFFICE OF THE COUNTY CLERK

200 SO. HIGH ST., WAILUKU, MAUI, HAWAII 96793

WELLHEAD PROTECTION OVERLAY DISTRICT MAP No. 8

KAWAIPAPA GULCH TO WAIHOI VALLEY, MAUI

APPROVED:		PUBLIC HEARING:
COUNTY CLERK	DATE	ADOPTED BY COUNCIL:
APPROVED:		ADOPTED BY MAYOR:
		BILL No./YEAR
PLANNING DIRECTOR	DATE	ORDINANCE No.



WPOD ZONE A

WPOD ZONE B - 2 year

WPOD ZONE C - 10 year

2013 PARCEL

NOTE:

WPOD zones were delineated by the University of Hawaii Department of Geology & Geophysics utilizing fixed distance for the ZONE A nearest the well and Time of Travel (TOT) criteria for Zones B and C using the USGS 3-dimensional numerical groundwater model, MODFLOW, followed by the particle tracking program, MODPATH.

ZONE A - Direct chemical contamination zone. A 50-foot radius around each well to provide protection from vandalism, tampering, or other threats to each well site.

ZONE B - Indirect microbial contamination zone. Consists of the surface area overlying the portion of the aquifer that contributes water to the well within a 2-year time-of-travel distance.

ZONE C - Indirect chemical contamination zone. Consists of the surface area overlying the portion of an aquifer that contributes water to the well within a 10-year time-of-travel distance.

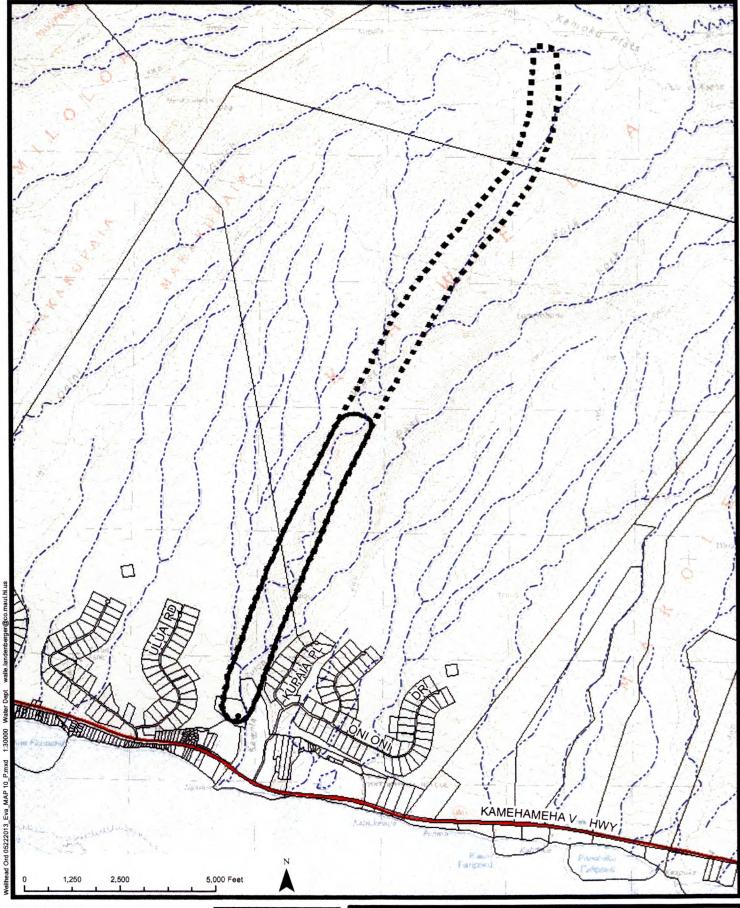
OFFICE OF THE COUNTY CLERK

200 SO. HIGH ST., WAILUKU, MAUI, HAWAII 96793

WELLHEAD PROTECTION OVERLAY DISTRICT MAP No. 9 AREA SOUTH OF KALAE, MOLOKAI

APPROVED:	PUBLIC HEARING:
COUNTY CLERK DATE	ADOPTED BY COUNCIL:
APPROVED:	ADOPTED BY MAYOR:
	BILL No./YEAR
PLANNING DIRECTOR DATE	ORDINANCE No. —————

DRAFT 03



WPOD ZONE A



WPOD ZONE B - 2 year



WPOD ZONE C - 10 year



2013 PARCEL



WPOD zones were delineated by the University of Hawaii Department of Geology & Geophysicsutilizing fixed distance for the ZONE A nearest the well and Time of Travel (TOT) criteria for Zones B and C using the USGS 3-demensional numerical groundwater model, MODFLOW, followed by the particle tracking program, MODPATH.

ZONE B is intended to designate a conservatiive estimate of the area that may contribute bacteria and viruses to the wellhead.

A 2-year TOT criterion is based on survival times for bacteria and viruses in soil and groundwater.

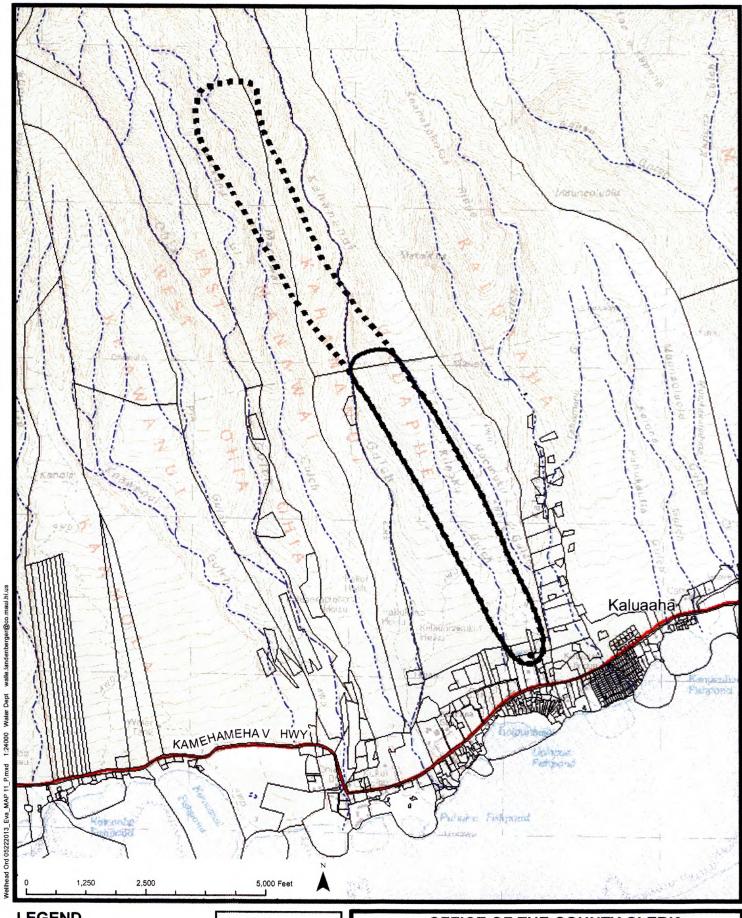
ZONE C is based on a 10-year TOT to allow sufficient time to implament management and remedial measures to mitigate contamination from accidential contaminant spills and other causes.



200 SO. HIGH ST., WAILUKU, MAUI, HAWAII 96793

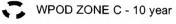
WELLHEAD PROTECTION **OVERLAY DISTRICT** MAP No. 10 KAWELA, MOLOKAI

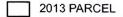
APPROVED:		PUBLIC HEARING:
COUNTY CLERK	DATE	ADOPTED BY COUNCIL:
APPROVED:		ADOPTED BY MAYOR:
PLANNING DIRECTOR	DATE	BILL No./YEAR



WPOD ZONE A

WPOD ZONE B - 2 year





WPOD zones were delineated by the University of Hawaii Department of Geology & Geophysicsutilizing fixed distance for the ZONE A nearest the well and Time of Travel (TOT) criteria for Zones B and C using the USGS 3-demensional numerical groundwater model, MODFLOW, followed by the particle tracking program, MODPATH.

ZONE B is intended to designate a conservatiive estimate of the area that may contribute bacteria and viruses to the wellhead.

A 2-year TOT criterion is based on survival times for bacteria and viruses in soil and groundwater.

ZONE C is based on a 10-year TOT to allow sufficient time to implament management and remedial measures to mitigate contamination from accidential contaminant spills and other causes.

OFFICE OF THE COUNTY CLERK

200 SO. HIGH ST., WAILUKU, MAUI, HAWAII 96793

WELLHEAD PROTECTION **OVERLAY DISTRICT MAP No. 11**

UALAPUE, MOLOKAI

APPROVED:		PUBLIC HEARING:
COUNTY CLERK	DATE	ADOPTED BY COUNCIL:
APPROVED:		ADOPTED BY MAYOR:
		BILL No./YEAR
PLANNING DIRECTOR	DATE	ORDINANCE No. ————

DRAFT 03