# REQUEST FOR LEGAL SERVICES

By Corporation Counsel at 4:09 pm, Feb 15, 2024

February 15, 2024

Date:

hlu:ltr:011acc01:alkl

Attachment

| From:                       | Tasha Kama, Chai  | r                               | Ву согрога  | tion Counser at 4.09 pm, 1 eb 15, 202 |  |  |  |
|-----------------------------|---|---------------------------------|---|---------------------------------------|--|--|--|
|                             | Housing and Land  | Use Commit                      | ttee  |                                       |  |  |  |
| TRANSMITTAL Memo to:        | DEPARTMENT OF THE CORPORATION COUNSEL Attention: Kristina Toshikiyo, Esq.                   |                                 |   |                                       |  |  |  |
| -                           | RICT BOUNDARY A   |                                 |   | IN ZONING FOR MOLOKAI                 |  |  |  |
|                             |   |                                 |   | Please submit a response to           |  |  |  |
|                             | e@mauicounty.us wit   |                                 |   |                                       |  |  |  |
| Work Requested              |   |                                 |   |                                       |  |  |  |
| Requestor's signature       |   |                                 | Contact Person  Ana Lillis or Paige Greco                 |                                       |  |  |  |
| Tasha Kama                  |   |                                 | (Telephone Extension: <u>7659 or 7660, respectively</u> ) |                                       |  |  |  |
| [X] SPECIFY DUREASON: For H | ITHIN 10 WORKING DAY  JE DATE (IF IMPOSED B'  LU February 21, 2024, as  TION COUNSEL'S RESP | Y SPECIFIC CIR<br>genda.        | ENT (WITHIN 3 WO  | February 20, 2024                     |  |  |  |
|                             | MJH for KCT   |                                 | 2023-0141   | maa<br><sub>BY:</sub>                 |  |  |  |
| COMMENTS (NO                | THE PERCENTAGE OF THE SECTION NOT   | EXPAND AND PRO<br>TO BE USED FO | OVIDE DETAILS REGAI<br>R LEGAL ADVICE): _                 | RDING ITEMS AS NOTED                  |  |  |  |
|                             |   |                                 | DEPARTMENT  | OF THE CORPORATION COUNSEL            |  |  |  |
| 7                           | 120/24  |                                 | - MTU   |                                       |  |  |  |
| Date                        | I CU CU   |                                 | By <b>  '\   f</b>  | (Rev. 7/03)                           |  |  |  |

| ORDINANCE NO. |          |  |  |  |  |
|---------------|----------|--|--|--|--|
|               |          |  |  |  |  |
| BILL NO.      | _ (2024) |  |  |  |  |

A BILL FOR AN ORDINANCE TO AMEND THE STATE LAND USE DISTRICT CLASSIFICATION FROM AGRICULTURAL DISTRICT TO URBAN DISTRICT (CONDITIONAL BOUNDARY AMENDMENT) FOR PROPERTY SITUATED AT KAUNAKAKAI, MOLOKAI, HAWAII, TAX MAP KEYS (2) 5-3-003:013 AND (2) 5-3-003:014

BE IT ORDAINED BY THE PEOPLE OF THE COUNTY OF MAUI:

SECTION 1. Under Section 205-3.1, Hawai'i Revised Statutes, and Chapter 19.68, Maui County Code, the State Land Use District classification is reclassified from Agricultural District to Urban District (Conditional Boundary Amendment) for lands situated at Kaunakakai, Molokai, Hawai'i, and identified for real property tax purposes as tax map keys (2) 5-3-003:013 and (2) 5-3-003:014, together comprising 5.27 acres, attached as Exhibit "A", and in District Boundary Amendment Map 109, attached as Exhibit "B".

SECTION 2. Under Section 19.68.040, Maui County Code, the State Land Use District classification granted by this ordinance is subject to the conditions in Exhibit "C", as attached, and the Unilateral Agreement and Declaration of Conditions for State Land Use District Boundary Amendment in Exhibit "D", as attached.

SECTION 3. This Ordinance takes effect on approval.

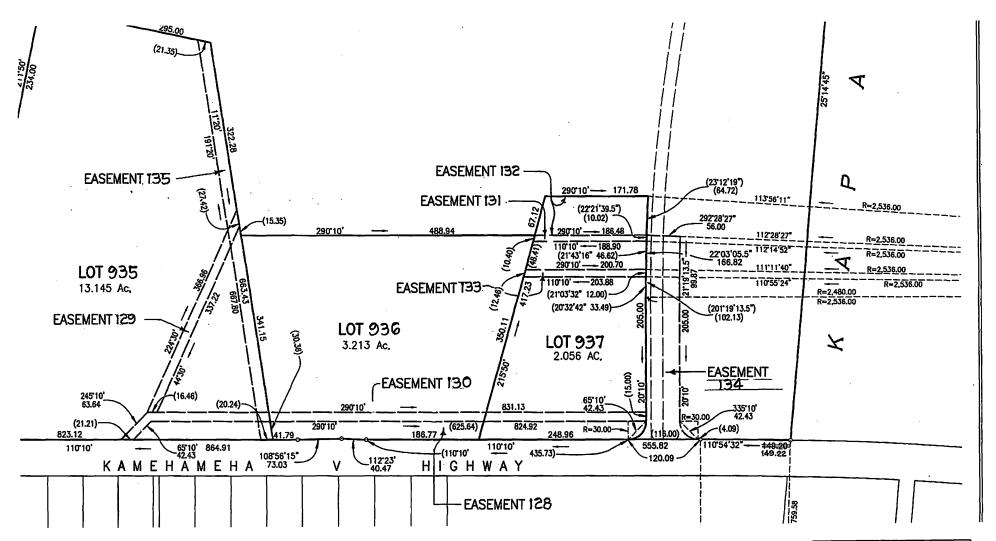
## APPROVED AS TO FORM AND LEGALITY:

Deputy Corporation Counsel
Department of the Corporation Counsel
County of Maui

hlu:misc:011abill01:alkl



Legal Meets and Bounds Lot 936 and Lot 937



## **LOT 936**

Being Lot 936 as shown on Map 98 of Land Court Application 632.

Land situated at Kaunakakai, Molokai, Hawaii

Beginning at the Southwest corner of this piece of land, being also the Southeast corner of Lot 935 as shown on Map 98 of Land Court Application 632, the coordinates of said point of beginning referred to Government Survey Triangulation Station "PUU LUAHINE" being 15,688.66 feet South and 648.84 feet West and running by azimuths measured clockwise from true South:

| 1. | 191° | 20' |     | 341.15 feet | along Lot 935 as shown on Map 98 of Land Court Application 632;              |
|----|------|-----|-----|-------------|--|
| 2. | 290° | 10' |     | 488.94 feet | along Lot 938-A as shown on Map<br>104 of Land Court Application 632;        |
| 3. | 395° | 50' |     | 350.11 feet | along Lot 937 as shown on Map 98 of Land Court Application 632;              |
| 4. | 110° | 10' |     | 186.77 feet | along the North side of<br>Kamehameha V Highway;                             |
| 5. | 112° | 23' |     | 40.47 feet  | along the same;  |
| 6. | 108° | 56' | 15" | 73.03 feet  | along the same;  |
| 7. | 110° | 10' |     | 41.79 feet  | along same, to the point of beginning and containing an area of 3.213 acres. |

Subject, however, to Easements 128 and 130, as shown on Map 98 of Land Court Application 632.



March 22, 2019 Honolulu, Hawaii Alden S. Kajioka

Licensed Professional Land Surveyor

Certificate Number 6605

Land Court certificate No. 248 License Expires April 30, 2020

Tax Map Key: (2) 5-3-003: 013

#### **LOT 937**

Being Lot 937 as shown on Map 98 of Land Court Application 632.

Land situated at Kaunakakai, Molokai, Hawaii

Beginning at the Southwest corner of this piece of land, being also the Southeast corner of Lot 936 as shown on Map 98 of Land Court Application 632, the coordinates of said point of beginning referred to Government Survey Triangulation Station "PUU LUAHINE" being 15,806.57 feet South and 327.80 feet West and running by azimuths measured clockwise from true South:

1. 215° 50' 417.23 feet along Lot 936 and 938 as shown on Map 98 of Land Court Application 632:

2. 290° 10' 171.78 feet along the same;

3. Thence, along Westerly side of Alanui' Kaimile Street, on a curve to the left with a radius of 2,536.00 feet, the chord azimuth and distance being:

22° 03' 05.5" 166.82 feet;

4. 20° 10' 205.00 feet along the same;

5. Thence, along same, on a curve to the left with a radius of 30.00 feet, the chord azimuth and distance being:

65° 10' 42.43 feet;

6. 110° 10' 248.96 feet along the North side of

Kamehameha V Highway, to the point of beginning and containing an

area of 2.056 acres.

Subject, however, to Easements 128, 130, 131, 132 and 133 as shown on Map 98 of Land Court Application 632.



March 22, 2019 Honolulu, Hawaii Alden S. Kajioka

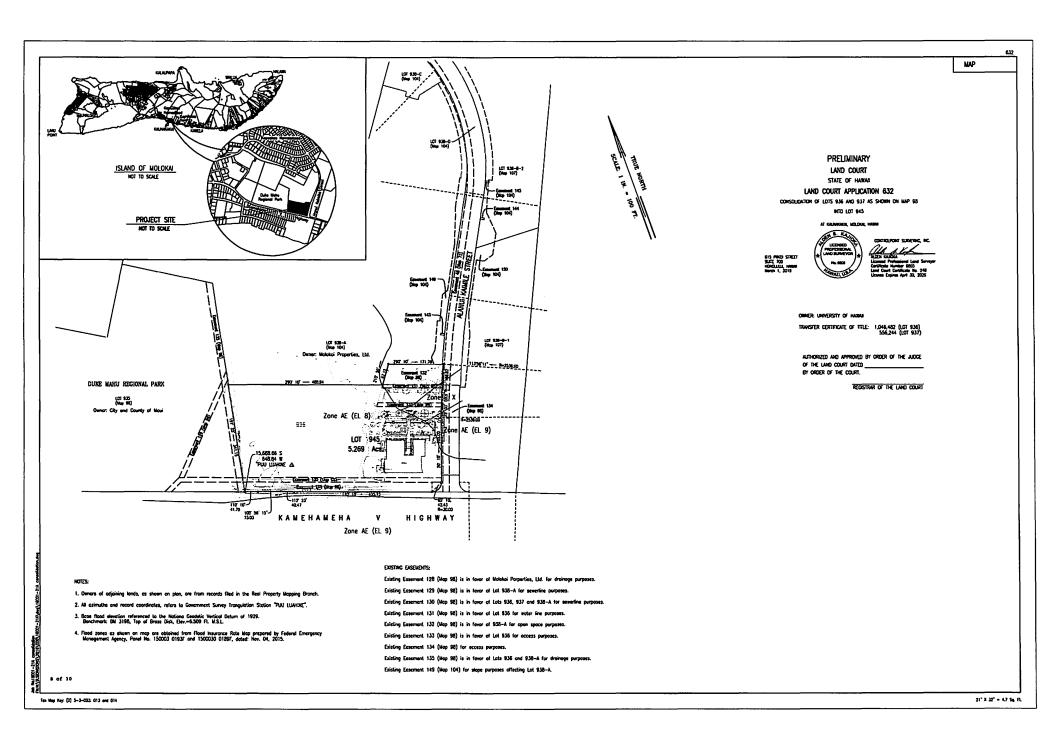
Licensed Professional Land Surveyor

Certificate Number 6605

Land Court Certificate No. 248 License Expires April 30, 2020

Tax Map Key: (2) 5-3-003: 014

**Legal Metes and Bounds Consolidated Map** 



### **LOT 945**

Being Lots 936 and 937 as shown on Map 98 of Land Court Application 632.

Land situated at Kaunakakai, Molokai, Hawaii

Beginning at the Southwest corner of this piece of land, being also the Southeast corner of Lot 935 as shown on Map 98 of Land Court Application 632, the coordinates of said point of beginning referred to Government Survey Triangulation Station "PUU LUAHINE" being 15,688.66 feet South and 648.84 feet West and running by azimuths measured clockwise from true South:

| 1.  | 191° | 20'                       | 341.15 feet         | along Lot 935 as shown on Map 98 of Land Court Application 632;                                      |
|-----|------|---------------------------|---------------------|--|
| 2.  | 290° | 10'                       | 488.94 feet         | along Lot 938-A as shown on Map<br>104 of Land Court Application 632;                                |
| 3.  | 215° | 50'                       | 67.12 feet          | along the same;  |
| 4.  | 290° | 10'                       | 171.78 feet         | along the same;  |
| 5.  | Then | ce, along Westerly side o | of Alanui' Kaimile  | Street, on a curve to the left with a radius of 2,536.00 feet, the chord azimuth and distance being: |
|     |      |                           |                     | 22° 03' 05.5" 166.82 feet;   |
| 6.  | 20°  | 10'                       | 205.00 feet         | along the same;  |
| 7.  | Then | ce, along same, on a cur  | ve to the left with | n a radius of 30.00 feet, the chord azimuth and distance being:                                      |
|     |      |                           |                     | 65° 10' 42.43 feet;  |
| 8.  | 110° | 10'                       | 435.73 feet         | along the North side of<br>Kamehameha V Highway;   |
| 9.  | 112° | 23'                       | 40.47 feet          | along the same;  |
| 10. | 108° | 56' 15"                   | 73.03 feet          | along the same;  |

11. 110° 10'

41.79 feet along same, to the point of beginning and containing an area of 5.269 acres.

Subject, however, to Easements 128, 130, 131, 132 and 133 as shown on Map 98 of Land Court Application 632.



March 15, 2019 Honolulu, Hawaii Alden S. Kajioka

Licensed Professional Land Surveyor

Certificate Number 6605

Land Court Certificate No. 248 License Expires April 30, 2020

Tax Map Key: (2) 5-3-003: 013 & 014

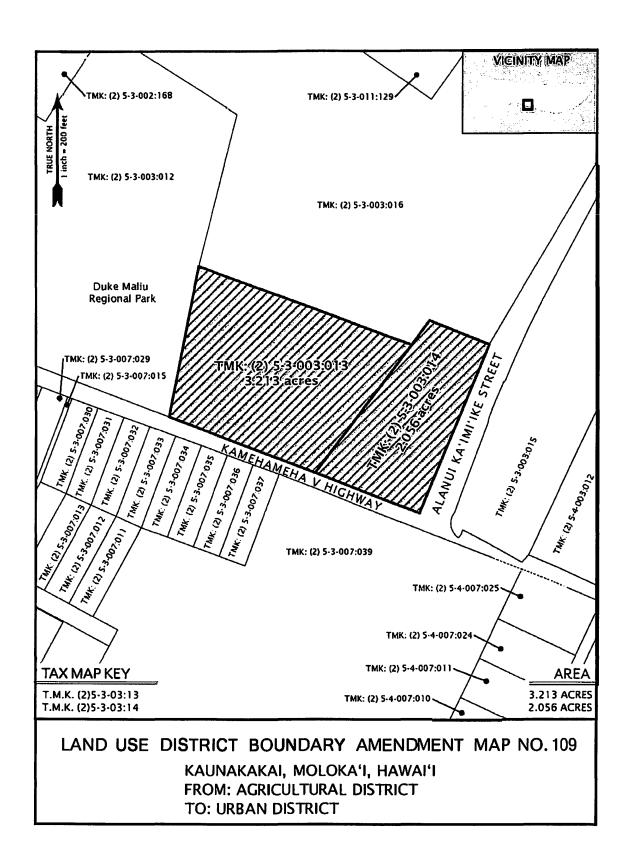


Exhibit "C"

As used in these conditions, "petition area" means tax map key (2) 5-3-003:013

or (2) 5-3-003:014, or both.

1. There shall be a prohibition on any action that would interfere with or

restrain farming operations adjacent to the petition area provided the

farming operations are conducted in a manner consistent with generally

accepted agricultural and management practices on adjacent or

contiguous lands in the agricultural district.

2. There shall be notification to all prospective developers or purchasers of

land or interest in land in the petition area and subsequent notification to

lessees or tenants of land that farming operations and practices on

adjacent or contiguous land in the agricultural district are protected under

Chapter 165, Hawaii Revised Statutes, the Hawaii Right to Farm Act, and

that the notice shall be included in any disclosures required for the sale

or transfer of real property or any interest in real property.

hlu:misc:011abill01\_conditions:alkl

#### **HLU Committee**

From: Melody Andrion <Melody.Andrion@co.maui.hi.us>

Sent: Tuesday, February 20, 2024 3:41 PM

To: HLU Committee

**Cc:** Ana L. Lillis; Paige Greco

**Subject:** HLU-11 DBA & CIZ for Molokai Education Center (Kaunakakai) **Attachments:** HLU-11 2024-02-20 RAFL Closing CIZ Molokai Education Ctr.pdf

See attached closing of RFLS received on 02/15/24 approved/signed Ordinance by Michael Hopper regarding the subject matter. Thanks! (Subject to review of UA when attached.)

## \*For HLU February 21, 2024 agenda.\*

**NOTICE:** The information in this transmittal (including attachments, if any) is privileged and confidential and is intended only for the recipient(s) listed above. Any review, use, disclosure, distribution or copying of this transmittal is prohibited except by or on behalf of, the intended recipient. If you have received this transmittal in error, please notify me immediately by reply email and destroy all copies of the transmittal. Thank you.