Council Chair G. Riki Hokama

Vice-Chair Robert Carroll

Council Members
Michelle Anderson
Jo Anne Johnson
Dain P. Kane
Danny A. Mateo
Michael J. Molina
Joseph Pontanilla
Charmaine Tavares



COUNTY COUNCIL

COUNTY OF MAUI 200 S. HIGH STREET WAILUKU, MAUI, HAWAII 96793

www.co.maui.hi.us/council/

December 14, 2006

Mr. Hans Michel 1404 Olona Place Lahaina, Hawaii 96761-1754

Dear Mr. Michel:

SUBJECT:

ACCESS THROUGH THE HANS MICHEL PROPERTY FOR MAINTENANCE AND OPERATION OF KANAHA

VALLEY STREAM (WR-27)

Please find enclosed correspondence dated September 11, 2006, from the Director of Water Supply.

Please note that, at my behest, the Water Resources Committee has recommended that this matter be referred to the Council Chair for the term beginning January 2, 2007. That recommendation is contained in Water Resources Committee Report No. 06-175, which will be considered at the Council meeting of December 19, 2006. I look forward to working with you and the Administration to resolve this matter early in the new Council term.

Should you have any questions, please contact me or the Committee staff (David Raatz at ext. 270-7663, or Pauline Martins at ext. 270-8039).

Sincerely,

MICHELLE ANDERSON, Chair

Water Resources Committee

wr:ltr:27a01:dr

Enclosure



GEORGE Y. TENGAN Director

RECEIVENICH, YAMASHIGE, P.E., L.S.
Deputy Director

SEP 12 PM 4: 01

DEPARTMENT OF WATER SUPPLY THE MAYOR

200 SOUTH HIGH STREET
WAILUKU, MAUI, HAWAII 96793-2155
www.mauiwater.org

September 11, 2006

Honorable Alan M. Arakawa Mayor, County of Maui Wailuku, Hawaii 96793

For transmittal to

Honorable Michele Anderson, Chair Water Resources Committee Maui County Council Wailuku, Hawaii 96793

Dear Chair Anderson:

SUBJECT: ACCESS THROUGH THE HANS MICHEL PROPERTY FOR MAINTENANCE AND OPERATION OF KANAHA VALLEY

STREAM (WR-27)

Thank you for the opportunity to provide comments on the status of the agreements with Mr. Hans Michel. There are two agreements, attached for reference. We identify the conditions of the agreement, the status, and an order of magnitude cost & time to accomplish the outstanding conditions.

JUNE 3, 1994 AGREEMENT between Hans Michel (Owner) and the Board of Water Supply, County of Maui (Board).

1. Water Meter for the Property: The Board shall provide a 5/8-inch water meter on property and adjacent to existing 0.30 MG Kanaha tank after (1) Owner makes request, and (2) Owner enters into elevation agreement. Owner shall pay for water consumed.

Comment: Owner has not submitted application, and elevation agreement not done.

"By Water All Things Find Life"

The Department of Water Supply is an Equal Opportunity provider and employer. To file a complaint of discrimination, write: USDA, Director, Office of Civil Rights, Room 326-W, Whitten Building, 14th and Independence Avenue, SW, Washington DC 20250-9410. Or call (202) 720-5964 (voice and TDD)

Honorable Alan M. Arakawa For transmittal to: Honorable Michelle Anderson Page 2 September 11, 2006

2. Maintenance of Dirt Roadway Located Between the Lahainaluna High School's Piggery and the Board's Kanaha Pump Station No. 2: The Board shall maintain the existing roadway and stream crossing within the property, and pursue a resolution with the State of Hawaii to maintain the existing roadway and stream crossing within the state's property. The Board shall limit maintenance work to repair of damage or wear caused by Board with crushed rock waste or base course. Damage to the stream crossing due to storm flow shall be jointly funded by Owner and Board.

Comment: The Board, or department, has delivered and placed base course on the existing roadways on multiple occasions. The stream crossing within the State property was recently damaged. Work on this crossing will require a Corps of Engineers (COE) permit for work within the stream. O/M cost: \$100,000.

3. Drainage Control Improvements Within the Board's 0.30 MG Kanaha Tank Site: Board shall repair damages to roadway adjacent to Kanaha tank site caused by runoff through the tank site. Repair work to restore ground to original condition as reasonably possible.

Comment: The department recently, upon request from Mr. Michel, delivered and spread two truckloads of base course in December 2005.

4. Board Vehicles Parking on the Property Adjacent to the 0.30 MG Kanaha Tank: Owner shall allow Board vehicles to park adjacent to tank, and grade to maintain the parking area.

Comment: As noted in condition 3, the department, upon request from Mr. Michel, delivered and spread two truckloads of base course in December 2005.

5. Grading of the Roadway Near the Tank Site Access Driveway Gate: Board shall perform excavation work, one-time to the satisfaction of Owner, for vehicle turn-around near tank site access.

Comment: Board completed this work.

6. Board 0.30 MG Kanaha Tank Site Boundary Adjustment: Board shall modify the subdivision map (SD 90-15) to delete portion of land Owner wishes to acquire. Owner shall coordinate with State to acquire State owned land.

Honorable Alan M. Arakawa For transmittal to: Honorable Michelle Anderson Page 3 September 11, 2006

Comment: This work is not complete. There are land title issues requiring resolution. The Department will research resolution and processing of subdivision.

7. Easements: Owner shall grant easements to Board for (1) Board vehicle parking, (2) 0.30 MG Kanaha tank overflow discharge, (3) Kanaha tank surface runoff discharge, (4) pump prelubrication discharges at pump stations 1 & 2, (5) vehicular access along existing dirt road to Kanaha tank site & pump stations 1 & 2, and (6) waterlines and appurtenances.

Comment: This work is not complete. There are land title issues requiring resolution. The Department will research resolution and processing of subdivision.

8. Repair Eroded Areas Within the Property and Along the Pedestrian Trail: The Board shall discuss with the State of Hawaii and Pioneer Mill the Owner's request to repair pedestrian trail along cliff eroded by overflow water from screenbox, and erosion on property caused by overflow water.

Comment: The design of the overflow allowed the water to cascade over the cliff wall. The department needs to initiate discussion with the State and Kaanapali.

9. Boulder Removal: Board, at its cost, remove or relocate 5 boulders from property.

Comment: Done.

10. Relocation of Board Waterlines: Board, at its cost, relocate portion of 6-inch waterline from pump station 2 into access easement.

Comment: In conversation with Mr. Michel, relocation of waterline at this time not cost effective, and serves no purpose. Relocate waterline into proposed easement when repairs required.

11. Ownership of the Pump Site No. 2: Owner shall dedicate to Board title to Kanaha Pump Site No. 2, as revised. Ownership revert back to Owner if pump station function abandoned.

Comment: This work is not complete. There are land title issues requiring resolution.. The Department will research resolution and processing of subdivision.

Honorable Alan M. Arakawa For transmittal to: Honorable Michelle Anderson Page 4 September 11, 2006

12. Relocation of Access Gate at Pump Station No. 2: Board shall relocate vehicle access gate to east (south?) side of site. Owner to grant easements for roadway and power pole relocation.

Comment: This work is not complete. There are land title issues requiring resolve. The Owner and Department recently entered into an agreement to reduce the pump site from 4,874 square feet to 2,000 square feet, with necessary easement adjustments. This amendment to agreement dated May 23, 2005, recorded in the Bureau of Conveyances October 10, 2005 at 2:00 PM, document no. 2005-205101.

13. Grading of Land Near Pump Station No. 2 for Access Onto Kanaha Stream: The Board discuss with State and Pioneer Mill excavation work to access stream with heavy equipment.

Comment: Done, heavy equipment access into the stream is available.

14. Flowage Easement for Discharge From the Lahaina Water Treatment Plant Improvements and the Existing State and Pioneer Mill Co., Ltd. Water System: Board pay \$25,000 for flowage easement from south boundary line of property to Kanaha Valley.

Comment: Done.

15. Payment of Attorney Fees: Board pay Owner \$900.00 for attorney fees during May 11, 1993 meeting.

Comment: Done.

16. Reimbursement to the Owner for Improvements Performed by the Owner Which Benefited the Board: Board pay Owner \$40,000.00 for materials, equipment and labor for various maintenance and improvements.

Comment: Done.

17. Damage or Injury from Landslide or Earthquake and Falling rocks: Owner not responsible or liable for damages or injury resulting from landslide, earthquake or falling rocks.

Honorable Alan M. Arakawa For transmittal to: Honorable Michelle Anderson Page 5 September 11, 2006

- 18. Stream Crossing and Heavy Flood Water: Owner not responsible for loss or injury when crossing stream.
- 19. Damage to Vehicle and Injuries to Employees and Agents: Owner's property is a farm. Owner not responsible for damage or injury caused by collision with animals.
- 20. The Board shall not grant permission over roadway easements, except employees and agents pursuing Board's business.

MAY 23, 2005 AMENDMENT TO AGREEMENT between Hans Michel (Owner) and Department of Water Supply (Department). Recorded in Bureau of Conveyances on October 10, 2005 at 2:00 PM, document no. 2005-205101.

- 1. Revise Kanaha Pump Site 2: Revise Kanaha Pump Station Site 2 (Lot B) to: (a) 2,000 square feet area reflected by existing fenced site and parking lot turn-around, and (b) revise 20-foot wide easements 9 and 12 to follow south boundary of Lot B.
- 2. Revise Exhibits A & B (1994) with Exhibits A-1 and B-1 (2005).
- 3. Other terms, covenants, and conditions of 1994 agreement unchanged.

In addition to the above noted discussion, in 2004 the Department had constructed a man bridge to provide safe crossing of the stream during high flows.

We have evaluated the intake dam, and designed reinforcing to strengthen the dam, restore the dam spillway, and reduce erosion undermining. This work requires coordination with the US COE. Order-of-magnitude cost is \$250,000, and estimated time of 1-1/2 years, subject to funding. We have also, on several occasions, hired a contractor to remove landslide materials from the dam storage basin.

Finally, several years ago a dry stack rock wall constructed by Mr. Michel was damaged by an excavator hired by the Department. After much discussion and consideration of alternatives, the Department is pursuing a contractor to re-stack the damaged rockwall in its original construction. Order-of-magnitude cost is \$100,000, and an estimated time of one year, subject to funding.

Honorable Alan M. Arakawa For transmittal to: Honorable Michelle Anderson Page 6 September 11, 2006

Thank you for the opportunity to provide this update. The Department continues to pursue the conditions of the agreement, the maintenance of the improvements, and the operation of the water system.

Sincerely,

GEORGE Y. TENGAN

Director

Attachments

AGREEMENT

THIS AGREEMENT, made and entered into this 3 day of the County of the County of MAUI, a political subdivision of the State of Hawaii, Wailuku, Maui, Hawaii, its successors and assigns, referred to as the "Board",

WITNESSETH:

WHEREAS, the Owner represents that he is the fee simple owner of a parcel of real property situated at Panaewa (Kanaha Valley), Lahaina, Maui, Hawaii, identified as Tax Map Key 4-6-17:12, referred to as the "Property"; and

WHEREAS, the Board operates and maintains the Kanaha Pump Station No. 2 located within the Property; and

WHEREAS, the Board utilizes the existing unimproved roadway located on the Property to access the Board's 0.30 MG Kanaha Tank, and the Kanaha Pump Stations No. 1 and No. 2; and

WHEREAS, the Board desires to obtain from the Owner title to the Kanaha Pump Station No. 2 site and easements for waterlines and access; and

WHEREAS, the Owner had made a request to the Board to provide compensation, improvements, water service, and

miscellaneous work in exchange for the conveyance of title to the Kanaha Pump Station No. 2 site and easements for waterlines and access; NOW, THEREFORE

WITNESSETH FURTHER THAT:

FOR AND IN CONSIDERATION of the mutual obligations of the parties to be performed as hereinafter set forth, it is hereby understood and agreed by the Owner and the Board that:

Water Meter for the Property:

The Board shall provide a five-eighth inch (5/8*) water meter for water service to the Property. The meter shall be installed after (1) the Owner makes a request to the Board for water service and (2) the Owner enters into an elevation agreement. The water meter shall be installed by the Board at no charge (no water system development fee or installation charge). The meter shall be located within the Property and adjacent to the existing 0.30 MG Kanaha tank site. The Owner shall pay the Board for water consumed through the meter at the Department's current rates at the time of water consumption.

2. Maintenance of the Dirt Roadway Located Between the Lahainaluna High School's Piggery and the Board's Kanaha Pump Station No. 2:

The Board shall maintain the existing roadway and stream crossing located within the Property. The Board shall

pursue a resolution with the State of Hawaii on the maintenance of the roadway and stream crossing located within the State of Hawaii property identified as Tax Map Key 4-6-18:7. The Board shall limit its maintenance work to repair damage or wear caused by the Board with crushed rock waste or base coarse. Damage to the stream crossing due to storm generated stream flows shall be jointly funded by the Owner and Board.

3. Drainage Control Improvements Within the Board's 0.30 MG Kanaha Tank Site:

The Board shall repair damages to the roadway adjacent to the southern boundary of the 0.30 MG Kanaha tank site, referred to as the "Tank Site", caused by rainfall surface runoff flowing through the Tank Site. Repair work shall restore the surface of the ground to their original condition to the extent that such restoration work is reasonably possible.

4. Board Vehicles Parking on the Property Adjacent to the 0.30 MG Kanaha Tank:

The Owner shall allow Board vehicles to park on the Property on the southern side adjacent to the Tank Site. The Board shall provide grading work to maintain the parking area.

5. Grading of the Roadway Near the Tank Site Access Driveway Gate:

The Board shall perform excavation work to the area near the Tank Site access driveway gate along the roadway to provide the Owner with a turn-around area for vehicles. The Board shall grade the area only one time to the satisfaction of the Owner.

6. Board 0.30 MG Kanaha Tank Site Boundary Adjustment:

The Board shall modify the subdivision map (SD 90-15)

currently being processed for the acquisition of the Tank

Site lot to delete the portion of land the Owner wishes to

acquire. The Owner shall coordinate with the State to

acquire the State owned land.

7. Easements:

The Owner shall grant easements within the Property in favor of the Board for (1) Board vehicle parking, (2) the 0.30 MG Kanaha tank overflow discharge, (3) the 0.30 MG Kanaha tank site surface runoff discharge, (4) the pump prelubrication discharges at Pump Stations No. 1 and No. 2, (5) vehicular access along the existing dirt road to the 0.30 Kanaha MG tank site and Pump Stations No. 1 and No. 2, and (6) waterlines and appurtenances. The locations of the subjects within this paragraph are shown on the map attached hereto as Exhibit *B*.

8. Repair Eroded Areas Within the Property and Along the Pedestrian Trail:

The Board shall discuss with the State of Hawaii and Pioneer Mill Co., Ltd. the request by the Owner to repair the pedestrian trail along the cliff that was eroded by the overflow water from the screenbox and also the erosion on the Property caused from the overflow water.

9. Boulder Removal:

The Board shall, at its own cost, remove the five boulders from the Property. The Owner may choose to have the Board relocate the boulders to a different location within the Property.

10. Relocation of Board Waterlines:

The Board shall, at its own cost, relocate a portion of the six-inch waterline from Pump Station No. 2 into the access easement area (onto the existing roadway area).

11. Ownership of the Pump Site No. 2:

The Owner shall grant, convey and dedicate unto the Board title to the Kanaha Pump Site No. 2 site, as revised. The Board shall transfer the title for the Kanaha Pump Station No. 2 site back to the Owner or his heirs in the event the pump station function is abandoned by the Board, at no cost to the Owner or his heirs.

- 12. Relocation of Access Gate at Pump Station No. 2:

 The Board shall relocate the vehicle access to the east side of the Pump Station No. 2. The Owner shall provide the Board the necessary easements for such access from the roadway. The Owner shall provide the necessary easements to Maui Electric Company for any power pole relocations as required.
- 13. Grading of Land Near Pump Station No. 2 for Access Onto Kanaha Stream:

The Board shall discuss with the State of Hawaii and Pioneer Mill Co., Ltd. the grading (excavation) work the Owner requested at the area east of the Pump Station No.

2. The Owner desires the grading work to provide improved access for heavy construction equipment into the Kanaha Stream bed.

14. Flowage Easement for Discharge From the Lahaina Water
Treatment Plant Improvements and the Existing State and
Pioneer Mill Co., Ltd. Water Systems:

The Board shall pay Owner TWENTY FIVE THOUSAND AND NO/100 DOLLARS (\$25,000.00) for the flowage easement. The easement path shall extend from the southern boundary line of the Property to the Kanaha Valley. Owner shall not interfere with, terminate, or in any way restrict or affect the Board's easement for any reason, including suspected or actual unauthorized use by anyone other than the Board.

The Board shall not give permission to anyone to use the flowage easement, except its employees and agents who are pursuing business of the Board.

15. Payment of Attorney Fees:

The Board shall pay the Owner for his attorney expenses in the sum of NINE HUNDRED AND NO/100 DOLLARS (\$900.00) incurred during the May 11, 1993 meeting.

16. Reimbursement to the Owner for Improvements Performed by the Owner Which Benefitted the Board:

The Board shall pay FORTY THOUSAND AND NO/100 DOLLARS (\$40,000.00) to the Owner for the materials, equipment and labor the Owner had expended for various maintenance and improvements performed which benefits the Board.

The locations of the subjects within paragraphs 1, 2, 3, 4, 5, 6, 7, 8, 9, 10, 11, 12, 13, 14 and 16 are shown on the map attached hereto as Exhibit "A", as revised.

17. Damage or Injury from Landslide or Earthquake and Falling Rocks:

The Owner shall not be responsible or liable for any damage to property or vehicles or injuries to person caused by landslide or earthquake and rocks from the hillside. Board shall indemnify and protect Owner from any and all claims for damage to Board's property or vehicle or injury to its employees resulting from such landslide, earthquake or falling rocks, including attorney's fees and costs.

- 18. Stream Crossing and Heavy Flood Water:
 - Owner shall not be held responsible for loss of vehicles or injury to person (its employees and agents) when crossing the stream. The Board shall indemnify and protect Owner from any or all claims for loss of Board's vehicles, or injury to its employees and agents, when crossing the stream during heavy flood water, including attorney's fees and costs.
- 19. Damage to Vehicle and Injuries to Employees and Agents:

 The property belonging to Owner is a farm. Owner shall not be held responsible for any damage to Board's vehicles or its employees and agents caused by collisions with the Owner's animals. The Board shall indemnify and protect Owner from any and all claims for damage to vehicles or injury to its employees and agents caused by collision with Owner's animals, including attorney's fees and costs.
- 20. The Board shall not give permission to anyone to use the roadway easement, except its employees and agents who are pursuing business of the Board.

IN WITNESS WHEREOF, the parties hereto have executed this Agreement on the date first above written.

W/WV

OWNER:

BOARD:

BYRON WALTERS
It's Chairperson

APPROVED AS TO FORM AND LEGALITY:

JOHN S. RAPACZ
Deputy Corporation Counsel
County of Maui

STATE OF HAWAII

SS:

COUNTY OF MAUI

On this 3 day of , 199%, before me personally appeared HANS MICHEL, to me known to be the person described in and who executed the foregoing instrument, and acknowledged that he executed the same as his free act and deed.

Notary Public, State of Hawaii

My commission expires: 2/7/95

STATE OF HAWAII

ss:

COUNTY OF MAUI

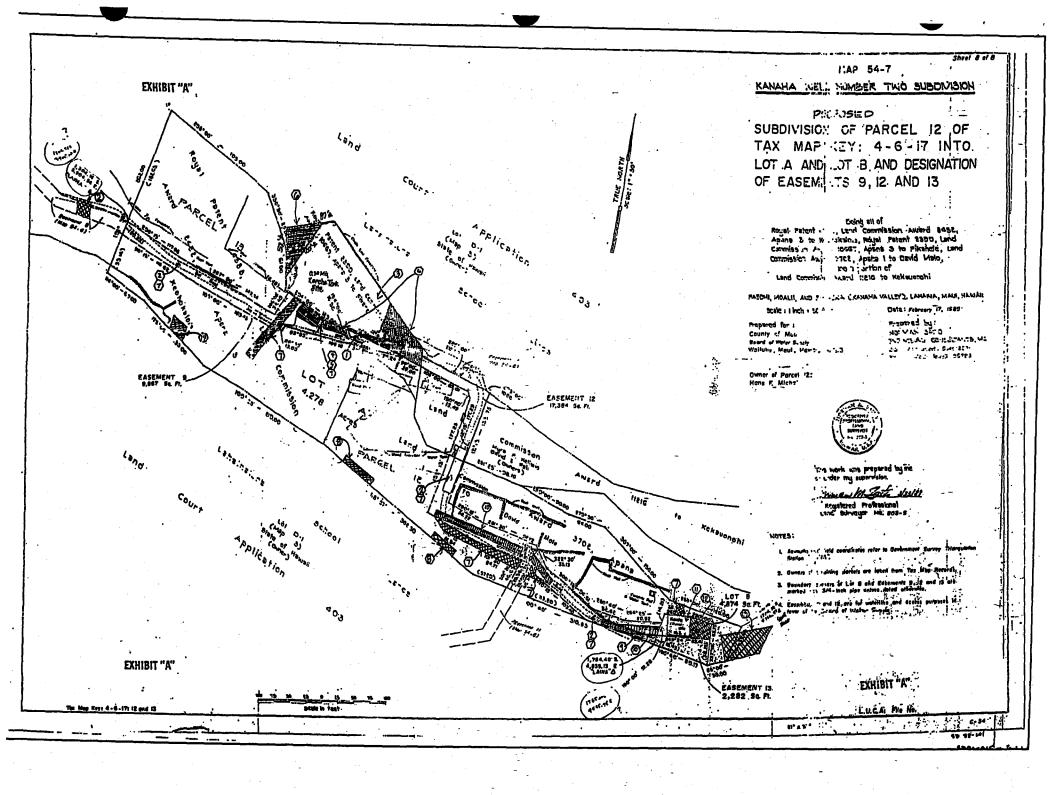
On this 28th day of Appender, 19 7th, before me appeared BYRON WALTERS, to me personally known, who, being by me duly sworn, did say that he is the Chairperson of the BOARD OF WATER SUPPLY of the County of Maui, and that the seal affixed to the foregoing instrument is the lawful seal of the BOARD OF WATER SUPPLY, and that said instrument was signed and sealed on behalf of said BOARD OF WATER SUPPLY, and said BYRON WALTERS acknowledged said instrument to be the free act and deed of said BOARD OF WATER SUPPLY.

IN WITNESS WHEREOF, I have heeunto set my hand and official seal.

Serry Public, State of Hawaii

My commission expires: 4/19/98

6



MAP 54-7

KANAHA WELL NUMBER TWO SUBDIVISION

SUBDIVISION OF PARCEL 12 OF : TAX MAP KEY: 4-6-17 INTO LOT A AND LOT B AND DESIGNATION OF EASEMENTS 9, 12 AND 13

> Being all of Royal Patent 4588, Land Commission Award 8458, Apans 3 to Kachakalote, Reyal Fatent 2500, Land
> Commission Award 10607, Apans 3 to Pikande, Land
> Commission Award 10607, Apans 1 to David Misso,
> and 3 portion of
> Land Commission Award 11816 to Kakauenchi

IAWAH RIAM AKANAS (CYSLIAV AHANAY) AKBAKAT OKA ,ILIAOM ,IHOSAT Scale ! I inch + 90 feet Date : February: 17, 1988*

frepured for : County of Mout

Welfuku , Moul , Howell 96793

Prepared by! ENGINEERING CONSULTANTS, W 2188 'Mein Street, Suke 203 Walluts, Moul, Howell 98793

Owner of Percel 12: Hans F. Michel

EXHIBIT B

APPIICO TION

EASEMENT SA PL

Tax they Keyl 4-6-17: 12 and II

19'0 A

COULT

PARCEL.

RE'IS

11000 BC'&

'PPlicotion

EASSMENT 12

Awaro

178°00' 2' 0 /

194'00' 57'±



This work was propered by me or under my supervision.

Regulared Professional

MAN 182 HOUDAN

EASEMENT :3 2,282 St ft.

Note: Motes of Bounds of Eucenosts are Approximate Only

L.U.C.A. File No.

C-84 40 St-MI

EXHIBIT B

THE ORIGINAL OF THE DOCUMENT RECORDED AS FOLLOWS: STATE OF HAWA!

BUREAU OF CONVEYANCES

DATE OCT 10 2005 TIME 200 PM DOCUMENT NO. 2005 - 205/0/

LAND COURT SYSTEM

Return by Mail ()

Pickup (X)

REGULAR SYSTEM

To:

DEPT. OF LAND AND NATURAL RESOURCES LAND DIVISION

Total Number of Pages: 11
Tax Map Key No. (2) 4-6-017:012

AMENDMENT TO AGREEMENT

AMENDMENT TO AGREEMENT

This Amendment, made and entered into this _____ day of MAY 2 3 2005 _____, by and between HANS MICHEL, whose address is 1404 Olona Place, Lahaina, Maui, Hawai'i 96761-1754, herein referred to as the "Owner", and the DEPARTMENT OF WATER SUPPLY of the COUNTY OF MAUI, a political subdivision of the State of Hawai'i, whose address is 200 South High Street, Wailuku, Maui, Hawai'i 96793-2155, herein referred to as the "Department".

WITNESSETH:

WHEREAS, the Owner and the Board of Water Supply of the County of Maui, herein referred to as the "Board", made and entered into that certain Agreement dated June 03, 1994; and

WHEREAS, the Department has succeeded to the rights and obligations of the Board under the said Agreement; and

WHEREAS, the Owner and the Department now wish to amend the said Agreement;

NOW, THEREFORE, for good and valuable consideration, it is hereby agreed by and between the parties that:

- 1. Exhibits "A" and "B" shall be revised at the Kanaha Pump Site 2 as follows:
 - a. Lot B shall be reduced to a total combined area of 2,000 square feet to reflect the existing fenced Kanaha Pump Site 2 and the parking lot turnaround (shown as shaded on Exhibits "A-1" and "B-1"); and

- b. Non-transferable Easements 9 and 12 for access to

 Kanaha Pump Site 2 by Owner and Department of Water

 Supply only shall be revised to follow the south

 boundary line at Kanaha Pump Site 2 (shown as a dashed

 line on Exhibits "A-1" and "B-1"). The easement width

 where revised shall be approximately 20 feet.
- 2. Exhibits "A" and "B" to the said Agreement shall be changed as shown on Exhibits "A-1" and "B-1", attached hereto and incorporated herein by this reference;
- 3. Other than as changed in paragraphs 1 and 2, all of the other terms, covenants, and conditions of the said Agreement shall remain in full force and effect forever.

DATED: Lahaina, Maui, Hawai'i, May. 5. 2005.

HANS MICHEL

DATED: Wailuku, Maui, Hawai'i, MAY 2 3 200

COUNTY OF MAUI

ALAN ARAKAWA

Its Mayor

APPROVED AS TO FORM AND LEGALITY:

Deputy Corporation Counsel

Dated: _

APPROVAL RECOMMENDED:

GEORGE Y. TENGAN Director, Department of Water Supply

2	TATE OF HAWAI'I)		•. • 	
(OUNTY OF MAUI) SS.			
1	on this			
	apacity.	Bastone P.H. Ro	bed	
		Notary Public, State of H	awai`i	
		Darbara P.H Ro	bert	
	en e	TYPED OR PRINTED NAME OF	NOTARY	
		My Commission expires: /	1. 1. 07	
			L.S.	
	STATE OF HAWAI'I)) SS. COUNTY OF MAUI)			
•	M	IAY 2 3 2005		
On this day of, 20, before me personally appeared ALAN ARAKAWA, to me personally known, who, being by me duly sworn or affirmed, did say that such person executed the foregoing instrument as the free act and deed of such person, and, if applicable, in the capacity shown, having been duly authorized to execute such instrument in such				
	capacity.	Main L Damach	ins	
		Notary Public, State of	Hawai`i	
12		LINDAK, TANASHINO		
·		TYPED OR PRINTED NAME OF	NOTARY	
		My Commission expires:	10/19/06	

f ·

STATE OF HAWAII)
) SS
COUNTY OF MAUI)

IN WITNESS WHEREOF, I have hereunto set my hand and official seal.

L.S.

NOTARY PUBLIC, State of Hawaii

My commission expires: ____

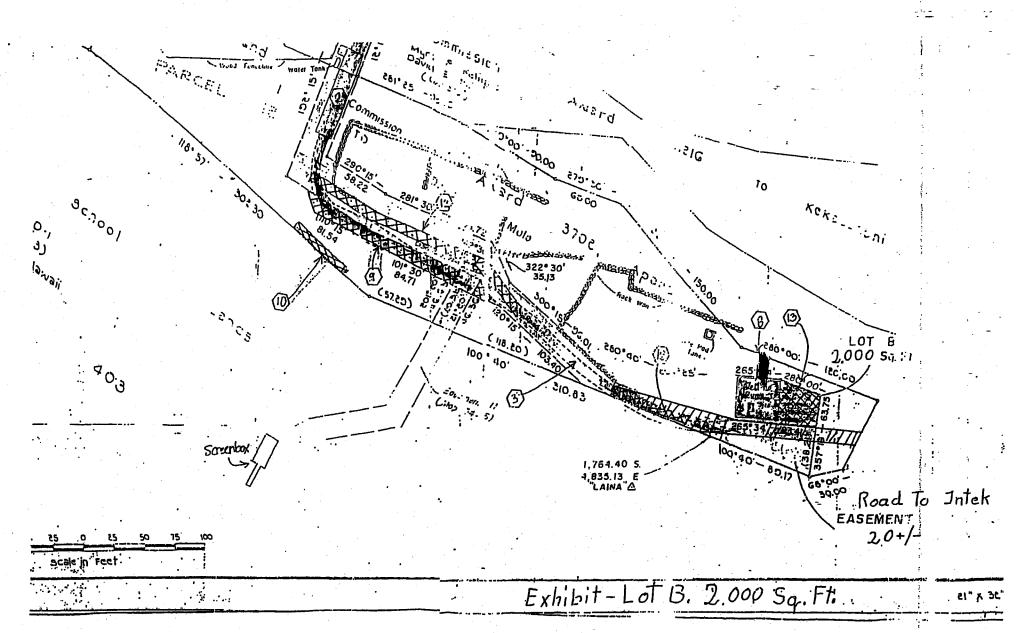


EXHIBIT "A-1"

(and COMMA APPILL DION rayairalire Colyuder J. Hairaii. To Color cos Koneha tank J. Signature of the state of th 9°.,00' Fog 10.000 Ob. Eosemen 15 Cidop 34. 51 EASEMEIII ...

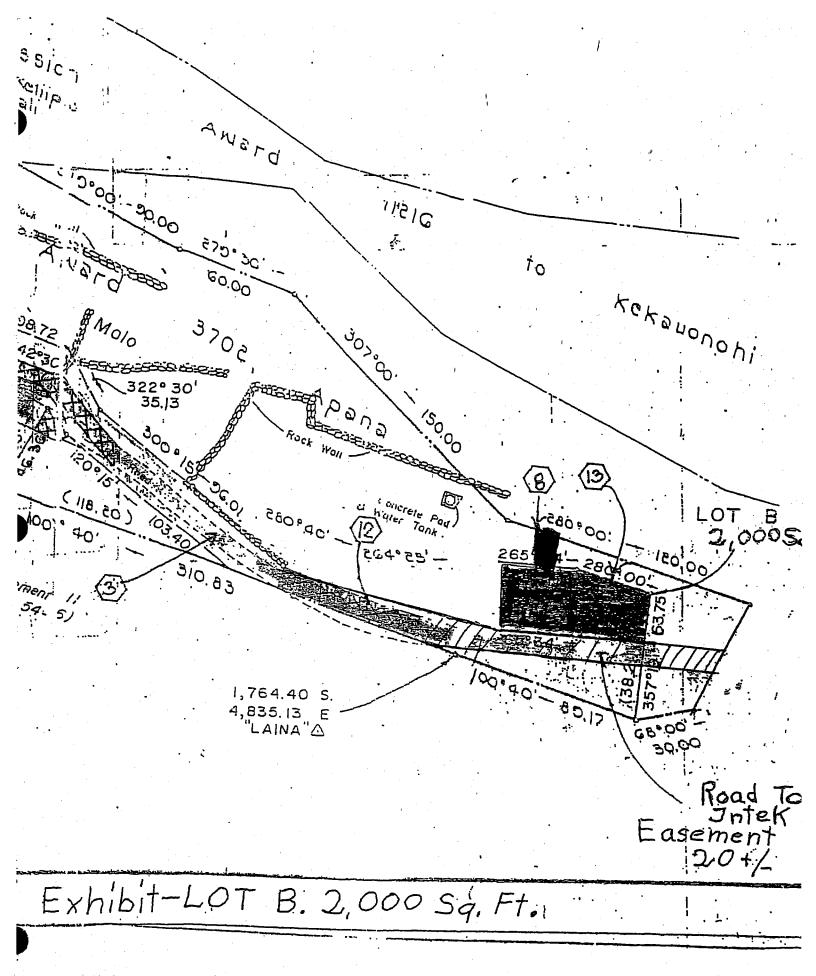


EXHIBIT "B-1"

