ALAN M. ARAKAWA Mayor



MARK R. WALKER Director

MARCI M. SATO Deputy Director

COUNTY OF MAUI **DEPARTMENT OF FINANCE**

200 S. HIGH STREET WAILUKU, MAUI, HAWAII 96793

March 12, 2018

Honorable Alan Arakawa Mayor, County of Maui 200 South High Street Wailuku, Hawaii 96793

For Transmittal to:

Honorable Michael White, Chair And Members of the Maui County Council 200 South High Street Wailuku, Hawaii 96793 APPROVED FOR TRANSMITTAL

1 - tub 3/14/13

Dear Chair White and Maui County Council Members:

SUBJECT: HAIKU ROAD DRAINAGE SUBDIVISION

ROAD WIDENING LOT, SUBDIVISION NO. 2.3226

TMK: (2) 2-7-003:056 POR

Pursuant to Section 3.44.015 H. of the Maui County Code, this letter shall serve as notice that the County of Maui has accepted a Warranty Deed for a Road Widening Lot by the Department of Public Works – Engineering Division. The parcel is identified by the subject Tax Map Key Number.

Please refer to enclosed Exhibit A for the Legal Description of the Road Widening Lot and Exhibit B for the location of the Road Widening Lot.

In addition, the Department of Public Works has provided additional information pursuant to Section 3.44.015, F.4 of the Maui County Code.

1) <u>County Funds</u>: \$300.00 from the Countywide Drainage Improvements Fund for the Haiku Culvert Replacement Project.

Warranty Deed Road Widening Lot

TMK: (2) 2-7-003:056 por

March 12, 2018

Page 2

- 2) **Purpose**: Haiku Road Widening Lot.
- 3) **Standards:** The roadway lot was constructed to county standards and provides the necessary right-of-way width.

Thank you for your attention in this matter. Should you have any questions, please feel free to contact me at Ext. 7474.

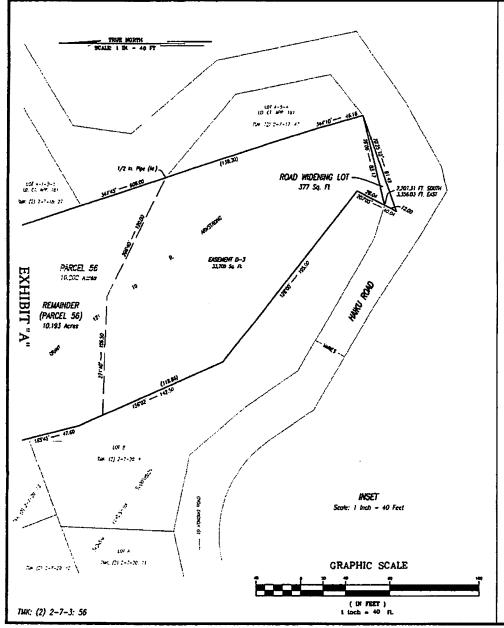
Sincerely,

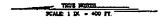
MARK R. WALKER Director of Finance

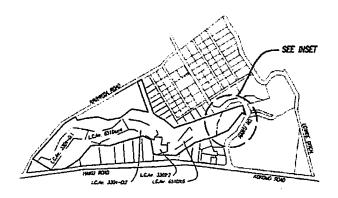
Enclosures

Cc: David Goode, Director of Public Works

MRW/gmh







HAIKU ROAD DRAINAGE SUBDIVISION

SUBDIVISION OF A PORTION OF GRANT 121 TO R. ARMSTRONG INTO ROAD WIDENING LOT AND REMAINDER OF GRANT 121 TO R. ARMSTRONG

AND DESIGNATION OF EASEMENT D-3 BEING A PORTION OF GRANT 121 TO R. ARMSTRONG HARU, HAMAKUALOA, MALI, HAWAII

> Tax Map Key (2) 2-7-3: 56 FB: M-186 February 14, 2013 Revised May 20, 2013 Revised July 31, 2013

MOTE:

- I. Azimulta and coordinates are returned to
- 7. Let B to be conveyed to the County of Hou
- J. Easement D-J is for proinage purposes in fever of County of Max.
- 4. Boundary lines not in the vicinity of the road widowing life bone not been measures.

Omer: Avvender & Balovin, LLC 17 S. Peytone Avenue Katulai, Havai 96732

Proposed by: ConsulPoint Surveying, Inc. 1129 Lever Mon Street, Suite 10



This war was proposed by the or under my

Pormer K. Marchi

Marrian K. Hurakani Literani Professional Link Surveyor Carlifecto Mt. 15-3624, Eq. 4/30/14

Subdivision Number 2.3226

HAIKU ROAD DRAINAGE SUBDIVISION ROAD WIDENING LOT

Being a portion of Grant 121 to R. Armstrong at Haiku, Hamakualoa, Maui, Hawaii.

Beginning at the northwesterly corner of this lot, on the north side of Haiku Road, the coordinates of said point of beginning referred to Government Survey Triangulation Station "HAIKU" being 2,207.31 feet south and 3,356.03 feet east and running by azimuths measured clockwise from True South:

1.	256 °	06 '		83.17 feet along a portion of Grant 121 to R. Armstrong;
2.	70 °	25 '	10 "	91.49 feet along the northerly side of Haiku Road;
3.	207 °	05 '		12.00 feet along same to the point of beginning and containing an area of 377 Square Feet.



September 30, 2013 TMK: (2) 2-7-3: 56

FN 09007-09A

Norman K. Murakami

Norman K. Murakami Licensed Professional Land Surveyor Certificate No. LS-5824, expires 04/30/14

ControlPoint Surveying, Inc. 1129 Lower Main Street, Suite 102 Wailuku, Hawaii 96793