REQUEST FOR LEGAL SERVICES

November 8, 2018

Date:

From:	Robert Carroll, Chair					
	Land Use Committee	•				
memo to:	DEPARTMENT OF THE CORPORATION COUNSEL Attention: David Galazin, Esq.					
Subject: COMMUNITY PLAN AMENDMENT AND CHANGE IN ZONING FOR 337 HOUSTON						
STREET (LAN	AI CITY) (LU-74)					
Background Data: Please revise the proposed Community Plan Amendment bill and the						
proposed Change in Zoning bill in accordance with the attached marked-up versions. Please						
also replace each map (Exhibit "B") with the revised maps attached. If appropriate, approve						
the two bills as to form and legality. A hard copy of each bill is requested with your response.						
Work Requested: [X] FOR APPROVAL AS TO FORM AND LEGALITY						
	[] OTHER:					
Requestor's signated Mayou Robert Carrol	pelias for		Contact Person Carla Nakata or Ja Telephone Extension:	ames Krueger 7659 or 7761, respectively)		
[] ROUTINE (WITHIN 15 WORKING DAYS) [X] RUSH (WITHIN 5 WORKING DAYS) [] PRIORITY (WITHIN 10 WORKING DAYS) [] URGENT (WITHIN 3 WORKING DAYS) [] SPECIFY DUE DATE (IF IMPOSED BY SPECIFIC CIRCUMSTANCES): REASON: FOR CORPORATION COUNSEL'S RESPONSE						
ASSIGNED TO:	ASS	SIGNMENT NO.		BY:		
TO REQUESTOR: [] APPROVED [] DISAPPROVED [] OTHER (SEE COMMENTS BELOW) [] RETURNINGPLEASE EXPAND AND PROVIDE DETAILS REGARDING ITEMS AS NOTED COMMENTS (NOTE - THIS SECTION NOT TO BE USED FOR LEGAL ADVICE):						
	Code a		DEPARTMENT	OF THE CORPORATION COUNSEL		
Date			Ву	(Rev. 7/03)		
				(Rev. 7/03)		

lu:ltr:074acc01:cmn Attachments

ORDINANCE NO	
BILL NO.	(2018)

A BILL FOR AN ORDINANCE TO AMEND THE LANA'I COMMUNITY PLAN AND LAND USE MAP FROM PUBLIC/QUASI-PUBLIC TO SINGLE-FAMILY FOR PROPERTY SITUATED AT LANAI CITY, LANAI, HAWAII, TAX MAP KEY (2) 4-9-007:029

BE IT ORDAINED BY THE PEOPLE OF THE COUNTY OF MAUI:

SECTION 1. Pursuant to Chapter 2.80B, Maui County Code, the Lana'i Community Plan and Land Use Map is hereby amended from Public/Quasi-Public to Single-Family for property situated at Lanai City, Lanai, Hawaii, and identified for real property tax purposes as tax map key (2) 4-9-007:029, comprising approximately 11,760 square feet, and more particularly described in Exhibit "A", attached hereto and made a part hereof, and in Community Plan Map CP-208, which is on file in the Office of the County Clerk of the County of Maui, and attached hereto as Exhibit "B" and made a part hereof.

SECTION 2. This ordinance shall take effect upon its approval.

APPROVED AS TO FORM AND LEGALITY:

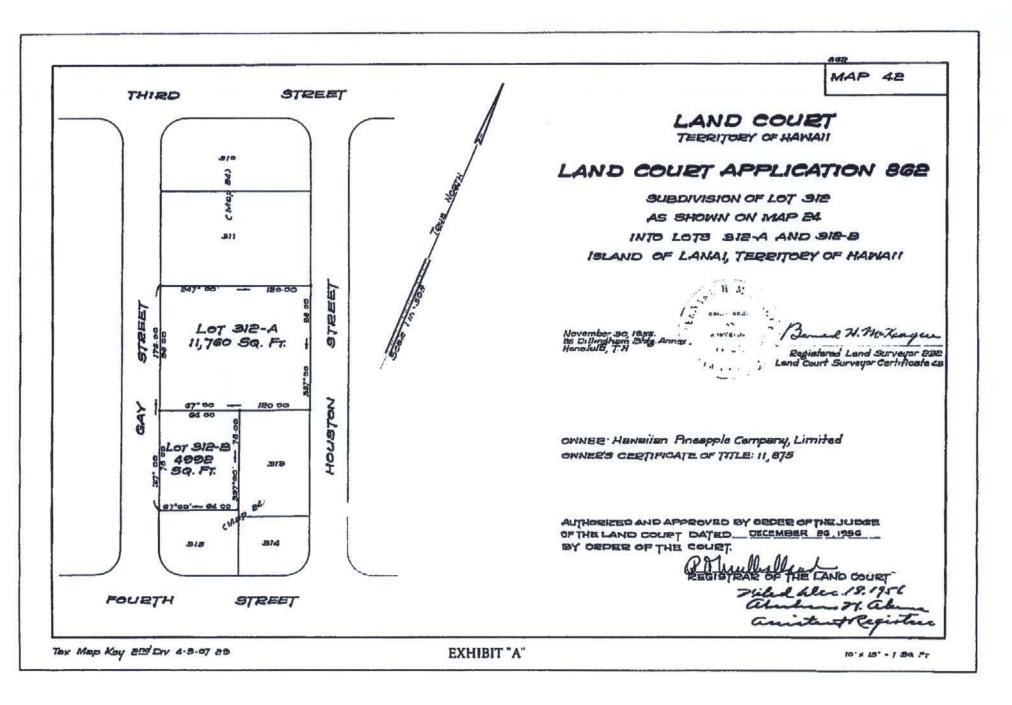
MIMI DESJARDINS

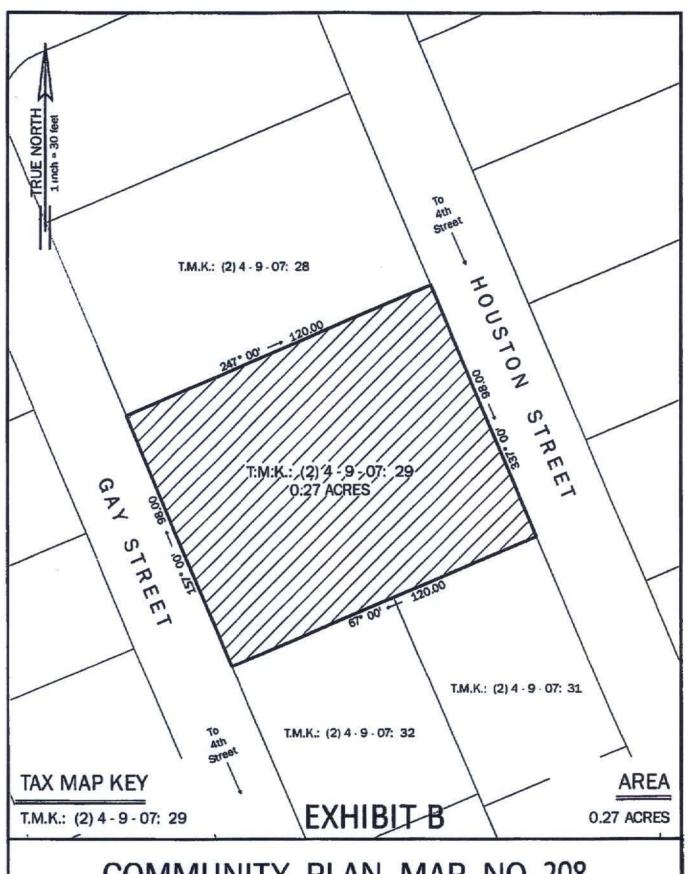
Deputy Corporation Counsel

County of Maui

LF 2018-1206

2018-09-11 CPA Ordinance





COMMUNITY PLAN MAP NO. 208

COMMUNITY PLAN AMENDMENT - LANAI CITY, LANAI, HAWAII FROM PUBLIC/QUASI-PUBLIC (P/QP) TO SINGLE FAMILY (SF)

ORDINANCE NO	
BILL NO	(2018)

DISTRICT

A BILL FOR AN ORDINANCE TO CHANGE CONING FROM P-1 PUBLIC/QUASI-PUBLIC TO R-1 RESIDENTIAL DISTRICT FOR PROPERTY SITUATED AT LANAI CITY, LANAI, HAWAII, TAX MAP KEY (2) 4-9-007:029

BE IT ORDAINED BY THE PEOPLE OF THE COUNTY OF MAUI:

SECTION 1. Pursuant to Chapters 19.08 and 19.510, Maui County Code, a change in zoning from P-1 Public/Quasi-Public District to R-1 Residential District is hereby granted for that certain parcel of land situated at Lanai City, Lanai, Hawaii, and identified for real property tax purposes as tax map key (2) 4-9-007:029, comprising approximately 11,760 square feet, and more particularly described in Exhibit "A", attached hereto and made a part hereof, and in Land Zoning Map L-2622, which is on file in the Office of the County Clerk of the County of Maui, and attached hereto as Exhibit "B" and made a part hereof.

SECTION 2. This ordinance shall take effect upon its approval.

APPROVED AS TO FORM AND LEGALITY:

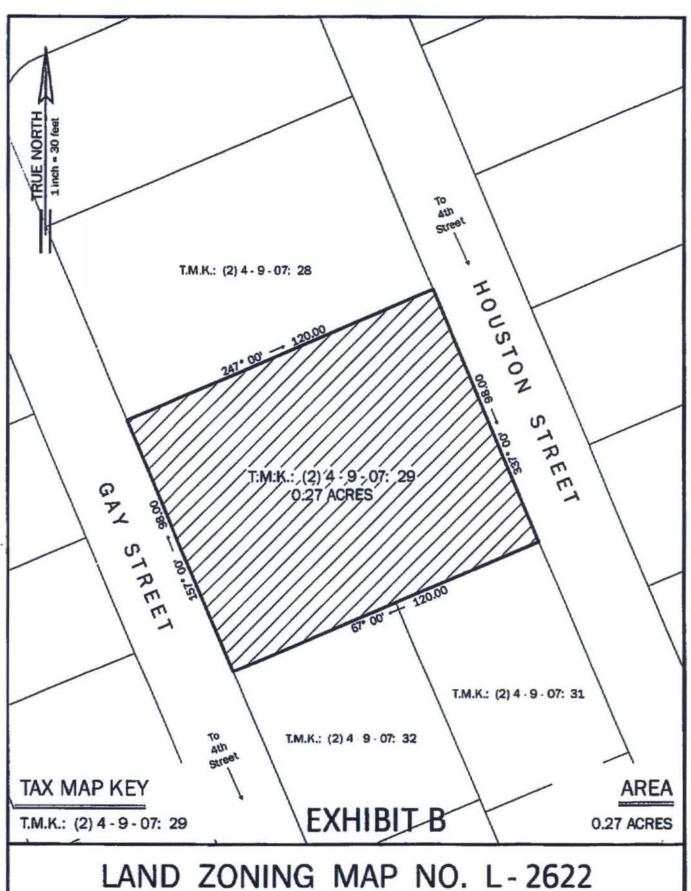
MIMI DESJARDINS

Deputy Corporation Counsel

County of Maui

LF 2018-1206 2018-09-11 CIZ Ordinance

MAP 42 STREET THIRD LAND COURT TERRITORY OF HAWAII LAND COURT APPLICATION 862 SUBDIVISION OF LOT SIE AS SHOWN ON MAP 84 INTO LOTS SIE-A AND SIE-B 311 ISLAND OF LANA! TERRITORY OF HAWAII STREET LOT BIE-A 11,760 Sq. FT. Registered Lend Surveyor 292 Lend Court Surveyor Certificate 48 HOUSTON OWNER Hawaiian Pineapple Company, Limited Lor 312-8 OWNER'S CERTIFICATE OF TITLE: 11,875 4992 312 50. FT. 97'00'-- 64 00 AUTHORISED AND APPROVED BY ORDER OFTHE JUDGE OF THE LAND COURT DATED_DECEMBER 26 1956 214 BY OSDES OF THE COURT. 315 PAR OF THE LAND COURT Tiled blec 18.1956 FOURTH STREET Tax Map Key 200 DN 4-9-07 29 **EXHIBIT "A"** 10' # 10' - 1 Ba Fr



LAND ZONING MAP NO. L-2622 CHANGE IN ZONING - LANAI CITY, LANAI, HAWAII

FROM PUBLIC/QUASI-PUBLIC (P-1) DISTRICT TO RESIDENTIAL 1 (R-1) DISTRICT



COMMUNITY PLAN MAP NO. CP-208

COMMUNITY PLAN AMENDMENT - LANAI CITY, LANAI, HAWAII FROM PUBLIC/QUASI-PUBLIC (P/QP) TO SINGLE - FAMILY (SF)



LAND ZONING MAP NO. L-2622
CHANGE IN ZONING - LANAI CITY, LANAI, HAWAII
FROM P-1 PUBLIC/QUASI-PUBLIC DISTRICT TO R-1 RESIDENTIAL DISTRICT