COUNCIL OF THE COUNTY OF MAUI

LAND USE COMMITTEE

December 11, 2018

Committee

Report No. 18-219

Honorable Chair and Members of the County Council County of Maui Wailuku, Maui, Hawaii

Chair and Members:

Your Land Use Committee, having met on November 8, 2018, makes reference to County Communication 18-376, from the Planning Director, transmitting the following:

- 1. A proposed bill entitled "A BILL FOR AN ORDINANCE TO AMEND THE LANA'I COMMUNITY PLAN AND LAND USE MAP FROM PUBLIC/QUASI-PUBLIC TO SINGLE-FAMILY FOR PROPERTY SITUATED AT LANAI CITY, LANAI, HAWAII, TAX MAP KEY (2) 4-9-007:029" ("Community Plan Amendment bill"). The purpose of the proposed bill is to grant a Community Plan Amendment from Public/Quasi-Public to Single-Family for an 11,760-square-foot parcel at 337 Houston Street, Lanai City, Hawaii, identified for real property tax purposes as tax map key (2) 4-9-007:029 ("property").
- 2. A proposed bill entitled "A BILL FOR AN ORDINANCE TO CHANGE ZONING FROM P-1 PUBLIC/QUASI-PUBLIC TO R-1 RESIDENTIAL DISTRICT FOR PROPERTY SITUATED AT LANAI CITY, LANAI, HAWAII, TAX MAP KEY (2) 4-9-007:029" ("Change in Zoning bill"). The purpose of the proposed bill is to grant a Change in Zoning from P-1 Public/Quasi-Public District to R-1 Residential District for the property.

Your Committee notes the proposed land use entitlements were initiated by the Planning Director to correct mapping errors.

At the request of the Chair of your Committee, the Department of Planning transmitted a revised Community Plan map and a revised Land Zoning map, incorporating nonsubstantive revisions.

COUNCIL OF THE COUNTY OF MAUI LAND USE COMMITTEE

Committee	
Report No.	18-219

Page 2

According to the "Maui Planning Department's Report to the Lanai Planning Commission August 15, 2018" ("Report"), the proposed bills will correct mapping oversights on the 2016 Lanai Community Plan Map and the applicable land zoning map. The Report states the existing single-family residential use is not permitted under the current land use designations. If enacted, the proposed bills will allow the property owners to make improvements or rebuild the two residential dwellings currently on the property in the event of a catastrophic loss.

The Report summarizes the history of the property and events leading to the incorrect Community Plan and zoning designations. In particular, by Ordinance 2738, the Lanai Community Plan Update was enacted. The ordinance contained a matrix changing the Community Plan designation of the parcel to Single Family; however, the Community Plan Map was not amended and the designation remained on the map as Public/Quasi-Public. By Ordinance 2852, Lanai was comprehensively rezoned, and zoning for the parcel was changed from Interim District to P-1 Public/Quasi-Public District based on the parcel's erroneous Community Plan designation, as depicted on the Lanai Community Plan map.

The Deputy Planning Director informed your Committee that the properties adjacent to the subject parcel are zoned R-1 Residential District, so the requested Change in Zoning would also be consistent with neighboring properties.

Your Committee recommended the revised maps replace the maps attached as Exhibit "B" to each proposed bill.

Your Committee voted 7-0 to recommend passage of the revised proposed bills on first reading and filing of the communication. Committee Chair Carroll and members Atay, Crivello, Guzman, King, Sugimura, and White voted "aye." Committee Vice-Chair Hokama and member Cochran were excused.

COUNCIL OF THE COUNTY OF MAUI LAND USE COMMITTEE

Page 3

Committee	
Report No.	18-219

Your Committee is in receipt of a revised proposed Community Plan Amendment bill, approved as to form and legality by the Department of the Corporation Counsel, incorporating your Committee's recommended revision and nonsubstantive revisions.

Your Committee is also in receipt of a revised proposed Change in Zoning bill, entitled "A BILL FOR AN ORDINANCE TO CHANGE ZONING FROM P-1 PUBLIC/QUASI-PUBLIC DISTRICT TO R-1 RESIDENTIAL DISTRICT FOR PROPERTY SITUATED AT LANAI CITY, LANAI, HAWAII, TAX MAP KEY (2) 4-9-007:029," incorporating your Committee's recommended revision and nonsubstantive revisions.

Your Land Use Committee RECOMMENDS the following:

- 1. That Bill _______ (2018), as revised herein and attached hereto, entitled "A BILL FOR AN ORDINANCE TO AMEND THE LANA'I COMMUNITY PLAN AND LAND USE MAP FROM PUBLIC/QUASI-PUBLIC TO SINGLE-FAMILY FOR PROPERTY SITUATED AT LANAI CITY, LANAI, HAWAII, TAX MAP KEY (2) 4-9-007:029," be PASSED ON FIRST READING and be ORDERED TO PRINT;
- 2. That Bill _______ (2018), as revised herein and attached hereto, entitled "A BILL FOR AN ORDINANCE TO CHANGE ZONING FROM P-1 PUBLIC/QUASI-PUBLIC DISTRICT TO R-1 RESIDENTIAL DISTRICT FOR PROPERTY SITUATED AT LANAI CITY, LANAI, HAWAII, TAX MAP KEY (2) 4-9-007:029," be PASSED ON FIRST READING and be ORDERED TO PRINT; and
- 3. That County Communication 18-376 be FILED.

COUNCIL OF THE COUNTY OF MAUI LAND USE COMMITTEE

Page 4

Committee
Report No. 18-219

This report is submitted in accordance with Rule 8 of the Rules of the Council.

ROBERT CARROLL, Chair

Rober Carroll

lu:cr:18074aa:cmn

ORDINANCE NO.	
BILL NO.	(2018)

A BILL FOR AN ORDINANCE TO AMEND THE LANA'I COMMUNITY PLAN AND LAND USE MAP FROM PUBLIC/QUASI-PUBLIC TO SINGLE-FAMILY FOR PROPERTY SITUATED AT LANAI CITY, LANAI, HAWAII, TAX MAP KEY (2) 4-9-007:029

BE IT ORDAINED BY THE PEOPLE OF THE COUNTY OF MAUI:

SECTION 1. Pursuant to Chapter 2.80B, Maui County Code, the Lana'i Community Plan and Land Use Map is hereby amended from Public/Quasi-Public to Single-Family for property situated at Lanai City, Lanai, Hawaii, and identified for real property tax purposes as tax map key (2) 4-9-007:029, comprising approximately 11,760 square feet, and more particularly described in Exhibit "A", attached hereto and made a part hereof, and in Community Plan Map CP-208, attached hereto as Exhibit "B" and made a part hereof.

SECTION 2. This ordinance shall take effect upon its approval.

APPROVED AS TO FORM AND LEGALITY:

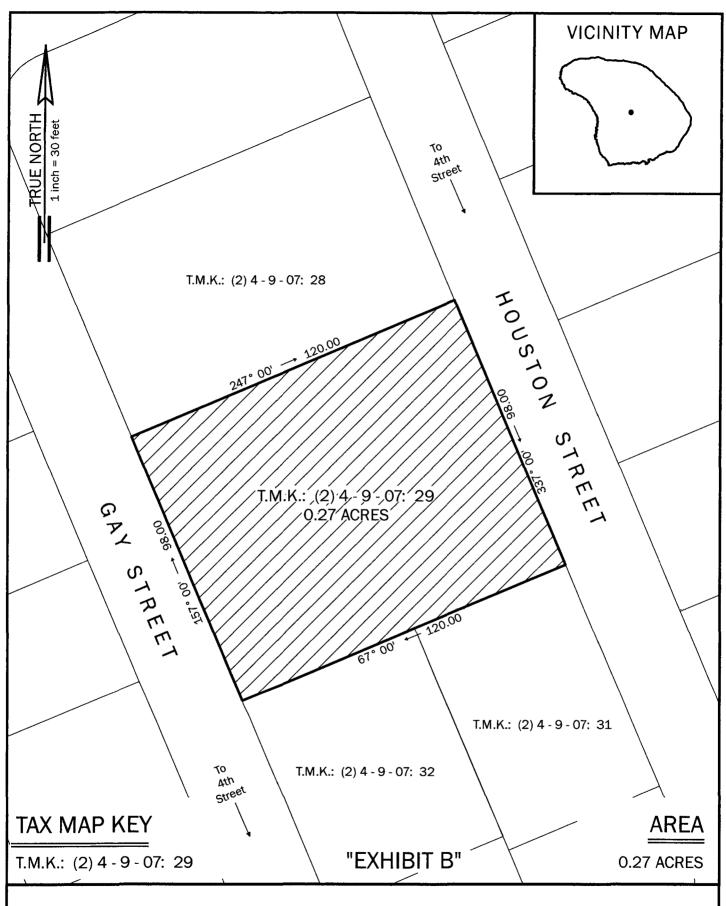
MIMI DESJARDINS

Deputy Corporation Counsel

County of Maui

LF 2017-0095 / 2018-1206 2018-11-09 CPA Ordinance

MAP 48 STREET THIRD LAND COURT TERRITORY OF HAWAII **3**/9 LAND COURT APPLICATION 862 SUBDIVISION OF LOT SIE AS SHOWN ON MAP 24 INTO LOTS SIE-A AND SIE-B ... ISLAND OF LANA!, TERRITORY OF HAWA!! TREET 972EEE Bened H. Mc Keagen LOT 312-A 11,760 Sq. Fr. Registered Land Surveyor 832 Land Court Surveyor Certificate 48 HOUSTON /Ro 90 ONNER Hawaitan Prosepple Company, Limited LOT 312-B OWNERS CERTIFICATE OF TITLE: 11,875 4992 JIP. 9q. FT. @7'05'-- @4 02 authorised and approved by order ofthejudge OF THE LAND COURT DATED DECEMBER 86, 1986 314 BY ORDER OF THE COURT. 315 Filed blec. 18.1956 FOURTH STREET **EXHIBIT "A"** Tax Map Key 200 Drv 4-9-07 29 10' x 15' • 1 89 77



COMMUNITY PLAN MAP NO. CP-208

COMMUNITY PLAN AMENDMENT - LANAI CITY, LANAI, HAWAII FROM PUBLIC/QUASI-PUBLIC (P/QP) TO SINGLE - FAMILY (SF)

ORDINANCE NO	
BILL NO.	(2018)

A BILL FOR AN ORDINANCE TO CHANGE ZONING FROM P-1 PUBLIC/QUASI-PUBLIC DISTRICT TO R-1 RESIDENTIAL DISTRICT FOR PROPERTY SITUATED AT LANAI CITY, LANAI, HAWAII, TAX MAP KEY (2) 4-9-007:029

BE IT ORDAINED BY THE PEOPLE OF THE COUNTY OF MAUI:

SECTION 1. Pursuant to Chapters 19.08 and 19.510, Maui County Code, a change in zoning from P-1 Public/Quasi-Public District to R-1 Residential District is hereby granted for that certain parcel of land situated at Lanai City, Lanai, Hawaii, and identified for real property tax purposes as tax map key (2) 4-9-007:029, comprising approximately 11,760 square feet, and more particularly described in Exhibit "A", attached hereto and made a part hereof, and in Land Zoning Map L-2622, attached hereto as Exhibit "B" and made a part hereof.

SECTION 2. This ordinance shall take effect upon its approval.

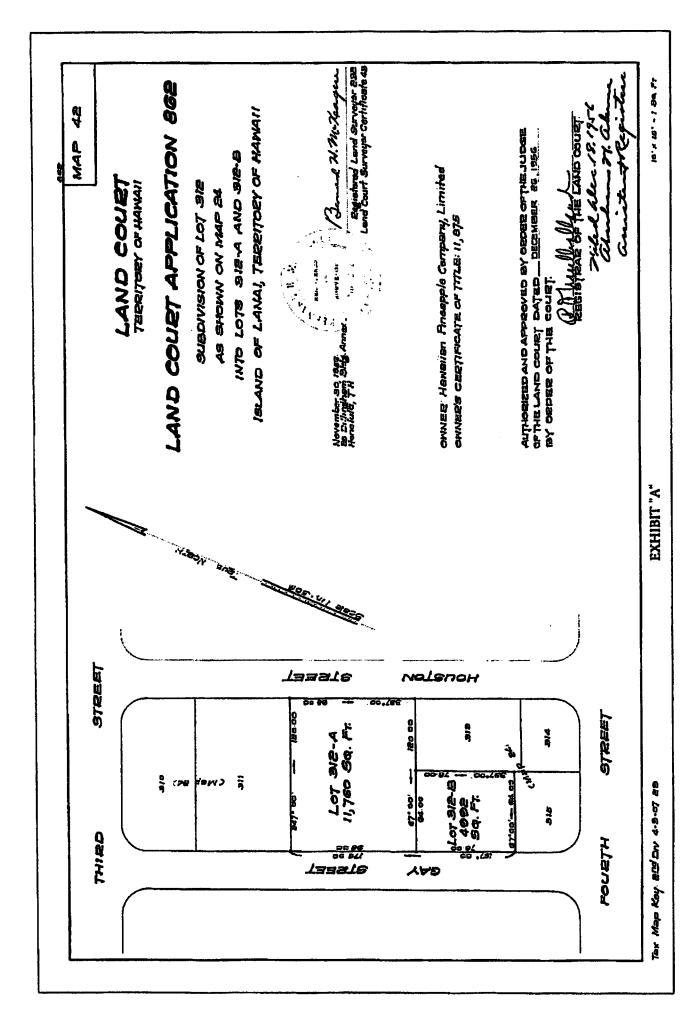
APPROVED AS TO FORM AND LEGALITY:

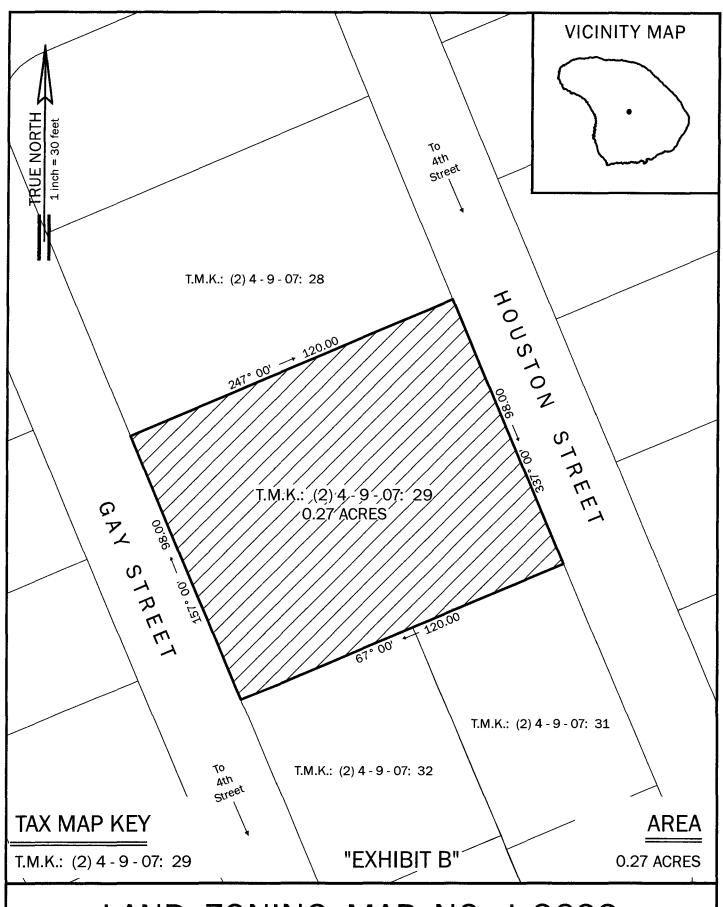
MIMI DESJARDINS

Deputy Corporation Counsel

County of Maui

LF 2017-0095 / 2018-1206 2018-11-09 CIZ Ordinance





LAND ZONING MAP NO. L-2622
CHANGE IN ZONING - LANAI CITY, LANAI, HAWAII
FROM P-1 PUBLIC/QUASI-PUBLIC DISTRICT TO R-1 RESIDENTIAL DISTRICT

			•
			,
•			
- -			