

TRANSMITTAL

TC):	Honorable	e Tamara	Paltin,	Chair
----	----	-----------	----------	---------	-------

DATE: July 23, 2019

Planning & Sustainable Land Use

Committee

County of Maui PROJECT: Saint Anthony Church &

200 South High Street Wailuku, Hawaii 96793 Schools (PSLU-31) Community Plan

Amendment & Change in

Zoning

Attention: Mr. James Krueger SUBJECT: 7/24/2019 Presentation

THE FOLLOWING ARE ENCLOSED:

FOR APPROVAL	x FOR YOUR USE	x AS REQUESTED
FOR YOUR REVIEW AND COMMENT	FOR YOUR INFORMATION	OTHER

QUANTITY	DESCRIPTION	
1	CD with Presentation (PDF & PPTX formats)	
	(Hand delivered)	

REMARKS:

Please call or email me (<u>rcabebe@chpmaui.com</u>) if you have any questions or need anything else.

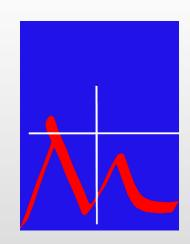
COPY TO: File BY: Raymond Cabebe



ST. ANTHONY of Padua

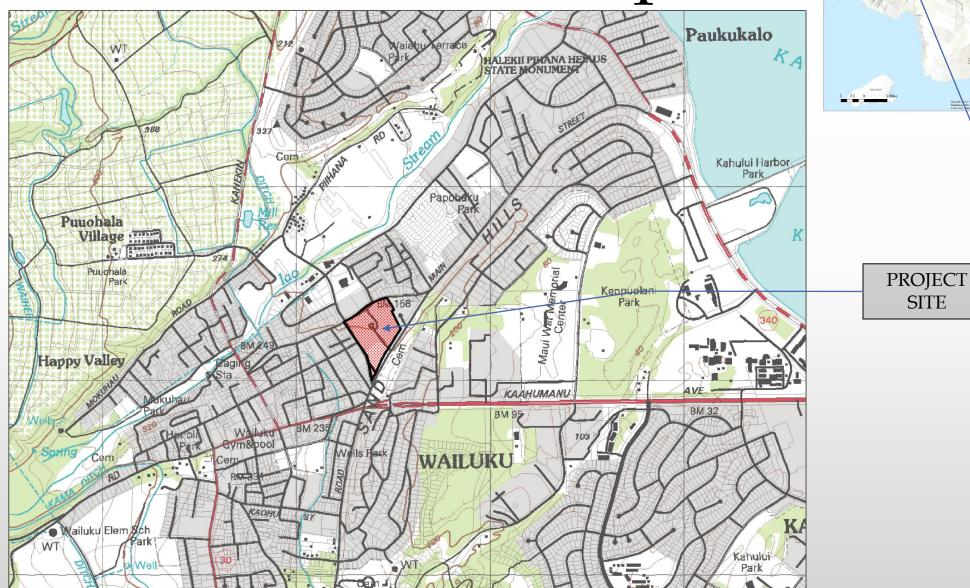


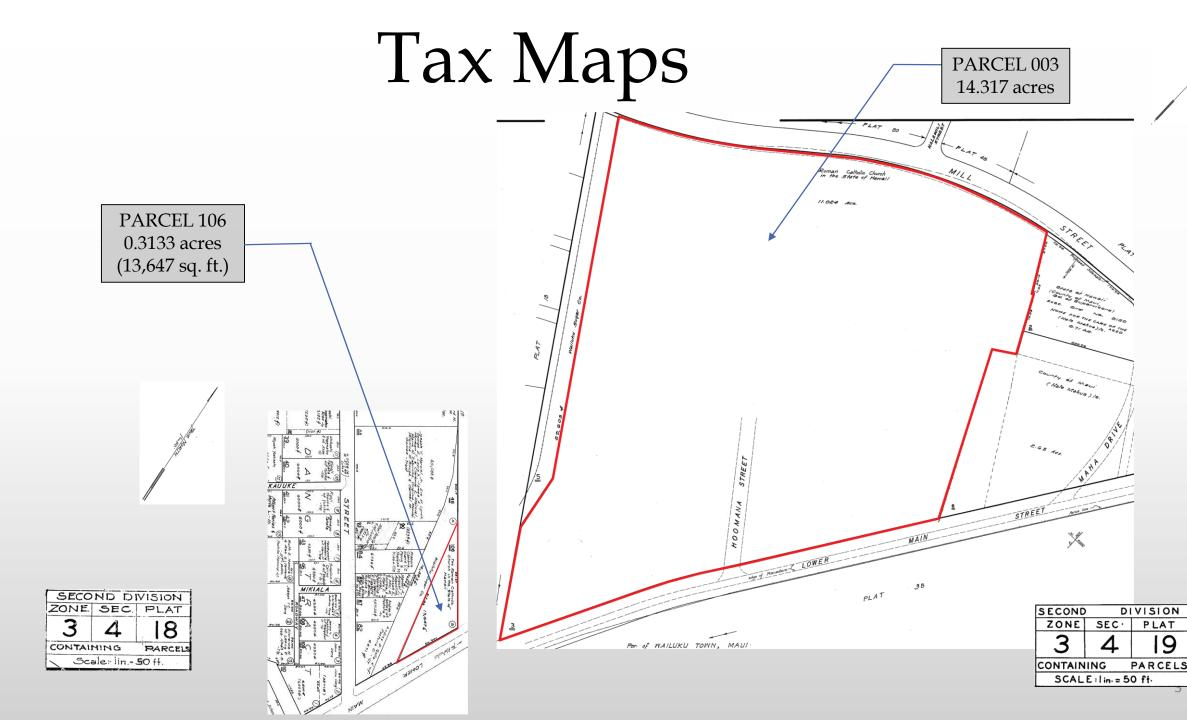






Location Map







Aerial Map

14.6303 acres





Significant Buildings

- Church (1980, previous 1873 church destroyed by fire in 1977)
- Damien Hall (1925)
- Chaminade Hall (1925)
- Maryknoll Hall (1940)
- Convent (1949)














Wailuku-Kahului Community Plan Map

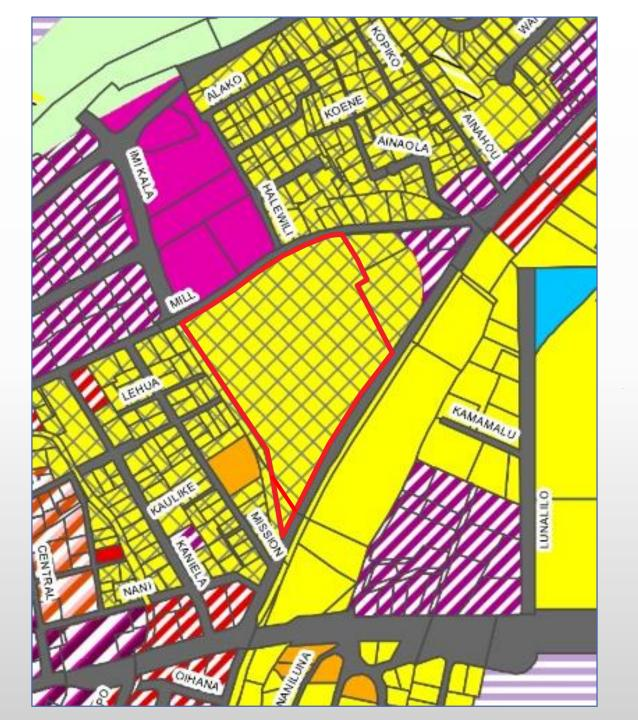
Public-Quasi
Public &
Single
Family
Residential





Maui County Zoning Map R-1 Residential District







FEMA Map

Zone X



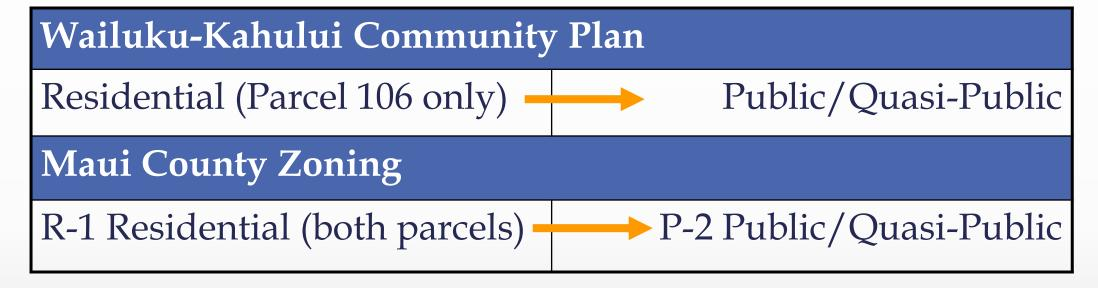
Land Use Designations

	Parcel 003	Parcel 106
Area	14.317 acres	.3133 acre
County Zoning	R-1 Residential	R-1 Residential
Wailuku-Kahului Community Plan	Public/Quasi-Public	Single Family
State Land Use	Urban	Urban





Community Plan Amendment and Change in Zoning



The requested CPA and CIZ actions are for the purpose of creating land use consistency with the established use occurring on the property since 1848.



Community Plan Amendment and Change in Zoning

The Maui Council Council's Bills for Ordinance propose to grant a Community Plan Amendment (CPA) for Parcel 106 from Single Family to Public/Quasi-Public and a Change in Zoning (CIZ) for Parcel 003 and Parcel 106 from R-1 Residential District to P-2 Public/Quasi-Public District.

- February 2, 2018 Resolution introduced by Councilmember Atay.
- February 14, 2018 Review by Land Use Committee.
- November 13, 2018 Review by Maui Planning Commission.



Purpose

The St. Anthony Master Plan, completed in 2016, concluded that land use designation updates are necessary for church and school uses. The land use entitlement changes proposed would allow for new structures as well as renovations of existing church structures.

The lack of a gymnasium is a critical issue for the school. Heights permitted by the P-2 Public/Quasi-Public District will be required for a gym structure.

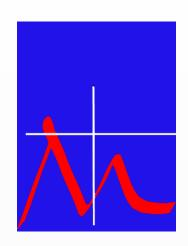
Summary/Conclusion

The proposed Community Plan Amendment and Change in Zoning actions is not anticipated to result in significant environmental impacts to the surrounding neighborhood since St. Anthony Church and Schools have existed within the community since the 1800s.





ST. ANTHONY of Padua



MAHALO

Community Plan Amendment & Change in Zoning

