## **REQUEST FOR LEGAL SERVICES**

Date:	August 2, 2019
From:	Tamara Paltin, Chair
	Planning and Sustainable Land Use Committee
TRANSMITTAL Memo to:	DEPARTMENT OF THE CORPORATION COUNSE Attention: Michael J. Hopper, Esq.

## Subject: WAIKAPU COUNTRY TOWN PROJECT (PSLU-30)

**Background Data**: <u>Please review and</u>, if appropriate, approve as to form and legality the attached unilateral agreements (three signed and notarized originals). Correspondence dated August 2, 2019, transmitting a copy of corporate resolutions from the landowners' representative, is also attached to assist with your review.

Work Requested: [X] FOR APPROVAL AS TO FORM AND LEGALITY

[] OTHER:

Contact Person Requestor's signatur n. Maay James Krueger, John Rapacz, or Carla Nakata (Telephone Extension: 7761, 7886, or 7659, respectively) Tamara Paltin

[] ROUTINE (WITHIN 15 WORKING DAYS)[] PRIORITY (WITHIN 10 WORKING DAYS)

[] RUSH (WITHIN 5 WORKING DAYS)[] URGENT (WITHIN 3 WORKING DAYS)

[] SPECIFY DUE DATE (IF IMPOSED BY SPECIFIC CIRCUMSTANCES): <u>August 2, 2019 at 11:00am</u> REASON: <u>To submit for posting on the August 9, 2019 Council meeting agenda.</u>

## FOR CORPORATION COUNSEL'S RESPONSE

ASSIGNED TO:	ASSIGNMENT NO.	BY:	
			1

TO REQUESTOR: [] APPROVED [] DISAPPROVED [] OTHER (SEE COMMENTS BELOW) [] RETURNING--PLEASE EXPAND AND PROVIDE DETAILS REGARDING ITEMS AS NOTED

COMMENTS (NOTE - THIS SECTION NOT TO BE USED FOR LEGAL ADVICE): \_\_\_\_\_

DEPARTMENT OF THE CORPORATION COUNSEL

Date

By \_\_\_\_\_

(Rev. 7/03)

pslu:ltr:030acc04:jgk

Attachments

PAUL R. MANCINI\* JAMES W. GEIGER THOMAS D. WELCH, JR.

COUNSEL ROSALYN LOOMIS

\*A LAW CORPORATION

MANCINI, WELCH & GEIGER LLP A LIMITED LIABILITY LAW PARTNERSHIP 305 E. WAKEA AVE., SUITE 200 KAHULUI, HAWAII 96732

> TELEPHONE: (808) 871-8351

FACSIMILE: (808) 871-0732

2019

NG

2

3

8:27

....

70

. er .

 $\bigcirc$ 

## LETTER OF TRANSMITTAL

August 2, 2019

- To: Councilmember Tamara Paltin Maui County Council Office of Council Services 200 South High Street Wailuku, Hawaii 96793
- Re: Project: Waikapu Country Town Number: pslu-30

We are submitting the following:

3 originals of Unilateral Agreement and Declaration for Conditional Zoning 1 copy of Letter to Michael Hopper dated August 2, 2019

MANCINI, WELCH & GEIGER

James W. Geiger

Encls.

# MANCINI. WELCH & GEIGER LLP

A LIMITED LIABILITY LAW PARTNERSHIP

August 2, 2019

COUNSEL **ROSALYN LOOMIS** 

\*A LAW CORPORATION

305 E. WAKEA AVE., SUITE 200 KAHULUI, HAWAII 96732-1681

> TELEPHONE: (808) 871-8351

FACSIMILE: (808) 871-0732

Department of Corporation Counsel County of Maui 200 S. High Street, 3<sup>rd</sup> Floor Wailuku, Hawaii 96793

Attention: Michael Hopper

Re: Unilateral Agreement and Declaration For Conditional Zoning Tax Map Key Nos. (2) 3-6-004:003 (portions), (2) 3-6-004:006, (2) 3-6-006:036, (2) 3-6-005:007, and (2) 3-6-002:003 (portion)

Gentlemen:

This office is counsel for Waikapu Properties, LLC, MTP Land Partners, LLC, William S. Filios, Trustee of the William S. Filios Separate Property Trust dated April 3, 2000 and Waiale 905 Partners, LLC, all of whom are parties to the Unilateral Agreement and Declaration For Conditional Zoning referenced above. This is to advise you that the entities or persons who signed the above-referenced agreement are the members holding all or a significant majority of the membership interests of each of the companies that are parties to that agreement and that as the members they are authorized to act on behalf of the respective companies to bind the companies to the terms of that agreement. This authority was reflected in the resolutions previously provided to the County of Maui that authorized the members to sign the agreement. For ease of reference, I attach copies of the resolutions that were signed by a manager of the respective companies.

If you have any questions about this, please feel free to contact me.

Very truly yours, 6102 23 AUG MANCINI WELCH & GEIGER  $\sim$ 2 James W. Geige 2 ç J

Jwg Enclosures as noted

cc: Office of Council Services 🖊 Waikapu Properties, LLC MTP Land Partners, LLC William S. Filios, Trustee Waiale 905 Partners, LLC

## WAIALE 905 PARTNERS, LLC Resolution to Authorize Signing of Unilateral Agreement

WAIALE 905 PARTNERS, LLC, a Hawaii limited liability company ("Company") that is Manager managed, adopts the following resolution:

WHEREAS, Company is a signatory to a Unilateral Agreement and Declaration for Conditional Zoning ("Agreement"), and,

WHEREAS, the members of the Company determined on July 1, 2019 that the Agreement should be signed by its Members; and,

WHEREAS, Lodi Development, Inc., The Larry W. Anderson and Georgeann M. Anderson Revocable Family Trust Dated August 9, 2004, Filios Family Holdings, LLC, Boyce Holdings, Inc., Boyce Resource Development Company, and Trust B Created under the Last Will and Testament of Albert G. Boyce, Sr., dated November 2, 1978 are the Members of the Company who will sign the Agreement; and,

WHEREAS, the Company is willing to authorize said members to act on behalf of the Company to sign the Agreement on the Company's behalf with the intent that such signatures will bind the Company to the terms of the Agreement the same as if the Agreement had been signed by the managers of the Company;

BE IT RESOLVED that the Company, hereby authorizes Lodi Development, Inc., The Larry W. Anderson and Georgeann M. Anderson Revocable Family Trust Dated August 9, 2004, Filios Family Holdings, LLC, Boyce Holdings, Inc., Boyce Resource Development Company, and Trust B Created under the Last Will and Testament of Albert G. Boyce, Sr., dated November 2, 1978 to sign the Agreement on behalf of the Company, and to bind the Company to the terms of said Agreement the same as if the Agreement had been signed by the managers of the Company.

Dated: July <u>31</u>, 2019.

1

WAIALE 905 PARTNERS, LLC

Albert Boyre By:

Its Manager

## MTP LAND PARTNERS, LLC Resolution to Authorize Signing of Unilateral Agreement

MTP LAND PARTNERS, LLC, a Hawaii limited liability company ("Company") that is Manager managed, adopts the following resolution:

WHEREAS, Company is a signatory to a Unilateral Agreement and Declaration for Conditional Zoning ("Agreement"), and,

WHEREAS, the members of the Company determined on July 1, 2019 that the Agreement should be signed by its Members; and,

WHEREAS, Michael W. Atherton Development Inc.and Boyce Holdings, Inc. are the Members of the Company who will sign the Agreement; and,

WHEREAS, the Company is willing to authorize said members to act on behalf of the Company to sign the Agreement on the Company's behalf with the intent that such signatures will bind the Company to the terms of the Agreement the same as if the Agreement had been signed by the managers of the Company;

BE IT RESOLVED that the Company, hereby authorizes Michael W. Atherton Development Inc.and Boyce Holdings, Inc. to sign the Agreement on behalf of the Company, and to bind the Company to the terms of said Agreement the same as if the Agreement had been signed by the managers of the Company.

Dated: July <u>3</u>/, 2019.

ă

MTP LAND PARTNERS, LLC

By:

Albert Boyre

Its Manager

## WAIKAPU PROPERTIES, LLC Resolution to Authorize Signing of Unilateral Agreement

WAIKAPU PROPERTIES, LLC, a Hawaii limited liability company ("Company") that is Manager managed, adopts the following resolution:

WHEREAS, Company is a signatory to a Unilateral Agreement and Declaration for Conditional Zoning ("Agreement"), and,

WHEREAS, the members of the Company determined on July 1, 2019 that the Agreement should be signed by its Members; and,

WHEREAS, Lodi Development, Inc., Michael W. Atherton Development Inc., Filios Family Holdings, LLC, Boyce Holdings, Inc., and Boyce Resource Development Company are the Members of the Company who will sign the Agreement; and,

WHEREAS, the Company is willing to authorize said members to act on behalf of the Company to sign the Agreement on the Company's behalf with the intent that such signatures will bind the Company to the terms of the Agreement the same as if the Agreement had been signed by the managers of the Company:

BE IT RESOLVED that the Company, hereby authorizes Lodi Development, Inc., Michael W. Atherton Development Inc., Filios Family Holdings, LLC, Boyce Holdings, Inc. and Boyce Resource Development Company to sign the Agreement on behalf of the Company, and to bind the Company to the terms of said Agreement the same as if the Agreement had been signed by the managers of the Company.

Dated: July <u>3/</u>, 2019.

WAIKAPU PROPERTIES, LLC

By: Albert Boyce

Its Manager

LAND COURT SYSTEM Return By Mail ( ) Pickup ( ): To: Office of the County Clerk County of Maui 200 South High Street Wailuku, Hawai`i 96793 Total Number of Pages: <u>91</u>

Affects Tax Map Keys: (2) 3-6-004:003 (portions), (2) 3-6-004:006, (2) 3-6-006:036, (2) 3-6-005:007, (2) 3-6-002:003 (portion)

### UNILATERAL AGREEMENT AND DECLARATION FOR CONDITIONAL ZONING

THIS INDENTURE, made this day of 2019, hereinafter referred to as "DECLARATION" or "UNILATERAL AGREEMENT", by Waikapu Properties, LLC, a Hawaii limited liability company; MTP Land Partners, LLC, a Hawaii limited liability company; William S. Filios, Trustee of the William S. Filios Separate Property Trust dated April 3, 2000; Waiale 905 Partners, LLC, a Hawaii limited liability company; all of whose principal place of business and mailing address is PO Box 1870, Manteca, California 95336, hereinafter referred to as "DECLARANT", and who is the owner of those parcels located at Hawai`i, comprised of approximately 495.905 Waikapu, Maui, acres, and identified for real property tax purposes by Tax Map Key No(s). (2)3-6-004:003 (portions), (2) 3-6-004:006, (2) 3-6-006:036, (2) 3-6-005:007, and 3-6-002:003 (portion), hereinafter referred to as "PROPERTY".

#### WITNESSETH:

WHEREAS, the Council of the County of Maui, State of Hawai`i, hereinafter referred to as "Council", is considering the establishment of zoning for the Property, comprised of approximately 495.905 acres, which is more particularly described in Exhibit "1", which is attached hereto and made a part hereof, and which is more particularly identified in Land Zoning Map Nos. L-2705, L-2706, L-2707, L-2708, L-2709, which is attached hereto and made a part hereof as Exhibit "2"; and

WHEREAS, the Council recommends through its Planning and Sustainable Land Use Committee, Committee Report No. \_\_\_\_\_, that said establishment of zoning be approved for passage on first reading subject to certain conditions, pursuant to Section 19.510.050, Maui County Code; and

WHEREAS, the Declarant has agreed to execute this instrument pursuant to the conditional zoning provisions of Section 19.510.050, Maui County Code;

NOW, THEREFORE, the Declarant makes the following Declaration:

1. That this Declaration is made pursuant to the provisions of Section 19.510.050, Maui County Code, relating to conditional zoning;

2. That until written release by the County of Maui, the Property, and all parts thereof, is and shall be held subject to the covenants, conditions and restrictions which shall be effective as to and shall run with the land as to the Property, from and after the recording of this Declaration with the Bureau of Conveyances or the Land Court of the State of Hawai`i, without the execution, delivery or recordation of any further deed, instrument, document, agreement, declaration, covenant or the like with respect thereto by the Declarant, the County of Maui, or any heir, devisee, executor, administrator, personal representative, successor, and assign; that the acquisition of any right, title or interest in or with respect to the Property by any person or persons, entity or entities, whomsoever, shall be deemed to constitute the acceptance of all of the covenants, conditions and restrictions of this Declaration by such person or persons, entity or entities; and that upon any transfer of any right, title or interest in or with respect to the Property the same shall be subject to, and the transferee shall assume and be bound and obligated to observe and perform all of the covenants, conditions and restrictions of this Declaration;

3. That this Declaration and all of the covenants, conditions and restrictions contained herein shall continue to be effective as to and run with the land in perpetuity, or until the Declarant notifies the appropriate County Department that any of said covenants, conditions and restrictions are satisfied by the Declarant, and the appropriate County Department verifies the satisfaction and provides a written release of the covenant, condition or restriction;

4. That the term "Declarant" and any pronoun in reference thereto, wherever used herein, shall be construed to mean the singular or the plural, the masculine or the feminine, or the neuter, and vice versa, and shall include any corporation, and shall be held to mean and include the "Declarant", the Declarant's heirs, devisees, executors, administrators, personal representatives, successors, and assigns;

5. That the Declaration shall become fully effective on the effective date of the zoning ordinance approving the establishment of <u>Waikapu Country Town</u> District zoning and this Declaration shall be recorded in the Bureau of Conveyances or Land Court of the State of Hawai`i;

6. That the Declarant agrees to develop said Property in conformance with the conditions set forth in Exhibit "3", which is attached hereto and made a part hereof and which shall be made a part of the zoning ordinance;

7. That the conditions imposed are reasonable and rationally relate to the objective of preserving the public health, safety and general welfare and such conditions fulfill the need for the public service demands created by the proposed use;

AND IT IS EXPRESSLY UNDERSTOOD AND AGREED that until released in writing by the County, the conditions imposed in this Declaration shall run with the land identified hereinabove and shall bind and constitute notice to all subsequent owners, lessees, grantees, assignees, mortgagees, lienors and any other persons who claim an interest in said land, and the County of Maui shall have the right to enforce this Declaration by appropriate action at law or suit in equity against all such persons, provided that the Declarant or its successors and assigns may at any time file a petition for the removal of the conditions and terminate this Unilateral Agreement, such

3

petition to be processed in the same manner as petitions for change in zoning.

This Declaration may be executed in counterparts, each of which shall be deemed to be an original, but all of which, taken together, shall constitute one and the same Declaration.

Each person signing this Unilateral Agreement represents and warrants that he or she is duly authorized and has legal capacity to execute and deliver this Unilateral Agreement. Each party represents and warrants to the other that the execution and delivery of this Unilateral Agreement and the performance of such party's obligations hereunder have been duly authorized and that this Unilateral Agreement is a valid and legal agreement binding on such party and enforceable in accordance with its terms.

[REMAINDER OF PAGE LEFT INTENTIONALLY BLANK]

[SIGNATURE PAGES FOLLOW]

IN WITNESS WHEREOF, the undersigned has executed this Declaration the day and year first above written.

#### DECLARANT:

WAIKAPU PROPERTIES, LLC a Hawaii limited liability company

By: Lodi\_Development, Inc.

By: Lary N. Anderson Its: President

By: Michael W. Atherton Development Inc.

By: Michael W. Atherton Its: President

By Filids Family Holdings, LLC

By: William Filios Its: Manager

By: Boyce Holdings, Inc.

By: Albert G. Boyce

Its: President

By: Boyce Resource Development Company

By: Albert G. Boyce, Jr. Its: President IN WITNESS WHEREOF, the undersigned has executed this Declaration the day and year first above written.

DECLARANT:

WAIKAPU PROPERTIES, LLC a Hawaii limited liability company

By: Lodi Development, Inc.

By: Larry W. Anderson Its: President

By: Michael W. Atherton Development Inc.

By: Michael W. Atherton Its: President

By Filios Family Holdings, LLC

By: William Filios Its: Manajer

By: Boyce Holdings, Inc.

By: Albert G. Boyce V Its: President

By: Boyce Resource Development

Company By: Albert G. Boyce, Jr.

6

By: Albert G. Boyc Its: President MTP LAND PARTNERS, LLC a Hawaii limited liability company

By: Michael W. Atherton Development Inc. By: Michael W. ertor Its: President

By: Boyce Holdings, Inc.

By: Albert G. Boyce 🖊 Its: President

WILLIAM S. FILIOS SEPARATE PROPERTY TRUST DATED APRIL 3, 2000 Filos

By: William S. Its: Trustee

WAIALE 905 PARTNERS, LLC a Hawaii limited liability company

By: Lodi Development, Inc.

By: Lary W. Anderson Its: President

By: Larry W. Anderson and Georgeann M. Anderson Revocable Family Trust Dated August 9, 2004

By: Larry W. Anderson Its: Co-Trustee Conora LI By: Georgeann M. Anderson

. .

Its: Co-Trustee

By: Boyce Holdings, Inc. By: Albert G. Boyce 🗸

Its: President

By: Boyce Resource Development Company

By: Albert G. Boyce, Jr. Its: President

By: Trust B Created under the Last Will and Testament of Albert G. Boyce, Sr., dated November 2, 1978

By: Albert G. Boyce, Jr. Its: Trustee

By: Filios Family Holdings, LLC

By: William Filios Its: Manager

APPROVED AS TO FORM AND LEGALITY:

DAVID GALAZIN Deputy Corporation Counsel County of Maui Its: Co-Trustee

By: Boyce Holdings, Inc.

By: Albert G. Boyce V Its: President

By: Boyce Resource Development Company

By: Albert G. Boyce, Jr. Its: President

By: Trust B Created under the Last Will and Testament of Albert G. Boyce, Sr., dated November 2, 1978

By: Albert Ġ. Jr

Its: Trustee

By: Filios Family Holdings, LLC

By: William Filios Its: Manager

APPROVED AS TO FORM AND LEGALITY:

DAVID GALAZIN Deputy Corporation Counsel County of Maui

ACKNOWLEDGMENT A notary public or other officer completing this certificate verifies only the identity of the individual who signed the document to which this certificate is attached, and not the truthfulness, accuracy, or validity of that document. State of California SAN JOAQUIN July 26, 2019 before me, <u>HEATHER CHRISTOPHERSON</u> (insert name and title of the officer) On Albert G. Boyre V. President personally appeared who proved to me on the basis of satisfactory evidence to be the person(s) whose name(s) is/are subscribed to the within instrument and acknowledged to me that he/she/they executed the same in his/her/their authorized capacity(ies), and that by his/her/their signature(s) on the instrument the person(s), or the entity upon behalf of which the person(s) acted, executed the instrument. I certify under PENALTY OF PERJURY under the laws of the State of California that the foregoing paragraph is true and correct. **HEATHER CHRISTOPHERSON** WITNESS my hand and official seal. Commission # 2125411 Notary Public - California San Joaquin County My Comm. Expires Aug 30, 2019 Signatu e (Seal)

ACKNOWLEDG	IENT
A notary public or other officer completing this certificate verifies only the identity of the individual who signed the document to which this certificate is attached, and not the truthfulness, accuracy, or validity of that document.	
State of California County of San Joaquin)	
On <u>July 25, 2019</u> before me, <u>Heather</u> (ins personally appeared <u>William Fi</u> who proved to me on the basis of satisfactory evidence subscribed to the within instrument and acknowledged t his/her/their authorized capacity(ies), and that by his/he person(s), or the entity upon behalf of which the person I certify under PENALTY OF PERJURY under the laws paragraph is true and correct.	to be the person(s) whose name(s) is/are o me that he/she/they executed the same in r/their signature(s) on the instrument the (s) acted, executed the instrument.
WITNESS my hand and official seal. Signature	HEATHER CHRISTOPHERSON Commission # 2125411 Notary Public - California San Joaquin County My Comm. Expires Aug 30, 2019

ACKNOWLEDGMENT A notary public or other officer completing this certificate verifies only the identity of the individual who signed the document to which this certificate is attached, and not the truthfulness, accuracy, or validity of that document. State of California SAN JOAQUIN On <u>JUU 25, 2019</u> before me, <u>HEATHER CHRISTOPHERSON</u> (insert name and title of the officer) VIIST AIAA personally appeared who proved to me on the basis of satisfactory evidence to be the person(s) whose name(s) is/are subscribed to the within instrument and acknowledged to me that he/she/they executed the same in his/her/their authorized capacity(ies), and that by his/her/their signature(s) on the instrument the person(s), or the entity upon behalf of which the person(s) acted, executed the instrument. I certify under PENALTY OF PERJURY under the laws of the State of California that the foregoing paragraph is true and correct. HEATHER CHRISTOPHERSON Commission # 2125411 WITNESS my hand and official seal. Notary Public - California San Joaquin County My Comm. Expires Aug 30, 2019 Signature (Seal)


ACKNOWLEDGMENT A notary public or other officer completing this certificate verifies only the identity of the individual who signed the document to which this certificate is attached, and not the truthfulness, accuracy, or validity of that document. State of California SAN JOAQUIN ANGUST 1, 2019 before me, <u>HEATHER CHRISTOPHERSON</u> (insert name and title of the officer) On , BARP ALDENT G Pres personally appeared who proved to me on the basis of satisfactory evidence to be the person(s) whose name(s) is/are subscribed to the within instrument and acknowledged to me that he/she/they executed the same in his/her/their authorized capacity(ies), and that by his/her/their signature(s) on the instrument the person(s), or the entity upon behalf of which the person(s) acted, executed the instrument. I certify under PENALTY OF PERJURY under the laws of the State of California that the foregoing paragraph is true and correct. **HEATHER CHRISTOPHERSON** WITNESS my hand and official seal. Commission # 2125411 Notary Public - California San Joaquin County My Comm. Expires Aug 30, 2019 Signature (Seal)

ACKNOWLEDGMENT A notary public or other officer completing this certificate verifies only the identity of the individual who signed the document to which this certificate is attached, and not the truthfulness, accuracy, or validity of that document. State of California SAN JOAQUIN On <u>ANQUST 1, 2019</u> before me, <u>HEATHER CHRISTOPHERSON</u> (insert name and title of the officer) Albert B. R NCP personally appeared who proved to me on the basis of satisfactory evidence to be the person(s) whose name(s) is/are subscribed to the within instrument and acknowledged to me that he/she/they executed the same in his/her/their authorized capacity(ies), and that by his/her/their signature(s) on the instrument the person(s), or the entity upon behalf of which the person(s) acted, executed the instrument. I certify under PENALTY OF PERJURY under the laws of the State of California that the foregoing paragraph is true and correct. HEATHER CHRISTOPHERSON WITNESS my hand and official seal. Commission # 2125411 Notary Public - California San Joaquin County My Comm. Expires Aug 30, 2019 Signature (Seal)

STATE OF HAWAII	)	
	)	SS.
COUNTY OF MAUI	)	

On this 29 day of 3vly, 2019, before me personally appeared Michael W. Alwerton, to me personally known, who, being by me duly sworn or affirmed, did say that such person executed the foregoing instrument as the free act and deed of such person, and if applicable, in the capacity shown, having been duly authorized to execute such instrument in such capacity.

IN WITNESS WHEREOF, I have hereunto set my hand and official seal.



tricier C.O.K.Co

Notary Public, State of Hawaii Printed Name: Patricia C. Okuda


My Commission Expires: 8/26/20

NOTARY PUBLIC CERTIFIC	ATION
Doc. Date: 7/29/19	# Pages: <u>83</u>
Notary Name:Patricia C. Okuda	Second Circuit
Doc. Description <u>Unilateral</u> Agreement and <u>Declaration</u> For Conditional <u>Fonil</u> <u>Datica C. OKNOC</u> 7/29/17 Notary Signature Date	MOTARY PUBLIC Comm. No. 12-280

STATE OF HAWAII	)	
	)	SS.
COUNTY OF MAUI	)	

On this  $\frac{19}{W}$  day of  $\frac{50}{W}$ , 2019, before me personally appeared  $\frac{10}{W}$  w. Ander Son, to me personally known, who, being by me duly sworn or affirmed, did say that such person executed the foregoing instrument as the free act and deed of such person, and if applicable, in the capacity shown, having been duly authorized to execute such instrument in such capacity.

IN WITNESS WHEREOF, I have hereunto set my hand and official seal.



Ethio C. OKicle

Notary Public, State of Hawaii Printed Name: Patricia C. Okuda


My Commission Expires: 8/26/20

NOTARY PUBLIC CERTI	FICATION
Doc. Date:	# Pages: <u>83</u>
Notary Name:Patricia C. Okuda Doc. Description <u>Unilatoral Agreement</u> <u>and Declaration For Conditional</u> <u>Patrice C.OKucle. 7/29/17</u> Notary Signature Da	

STATE OF HAWAII)))SS.COUNTY OF MAUI)

On this 29 day of 500, 2019, before me personally appeared Georgeann M. Anderson, to me personally known, who, being by me duly sworn or affirmed, did say that such person executed the foregoing instrument as the free act and deed of such person, and if applicable, in the capacity shown, having been duly authorized to execute such instrument in such capacity.

IN WITNESS WHEREOF, I have hereunto set my hand and official seal.



Incia C. Oluca

Notary Public, State of Hawaii Printed Name: Patricia C. Okuda

My Commission Expires: 8/26/20

NOTARY PUBLIC CERTIFICA	ATION
Doc. Date: 7/29/19	# Pages: <u>83</u>
Notary Name:Patricia C. Okuda	Second Circuit
Doc. Description <u>Unilateral Agreement</u> and <u>Declaration per Conditional Zoning</u> <u>Patricie C. Otwas</u> Notary Signature Date	NOTARY PUBLIC Comm. No. 12-280

EXHIBIT "I"

Description of Property

#### DESCRIPTION

#### WAIKAPU HEMA LARGE LOT SUBDIVISION PORTION OF LOT 6

Being a portion of 1 of 6 of Waikapu Hema Large Lot Subdivision, being also a portion of Grant 3152 to Henry Cornwell situated in Waikapu, Wailuku, Island and County of Maui, State of Hawari.

Beginning at the Northeast corner of this parcel on the Westerly side of Honoapiilani Highway (Federal Aid Project No. 13-G), the coordinates of said point of beginning referred to Government Survey Triangulation Station "LUKE" being:

#### 12,973.62 feet South

#### 3,232.36 feet West

and running by azimuths measured clockwise from True South:

,

1.	47	39,	30.1	1,826.72	leet along the Westerly side of Honoapiilani Highway (Federal Aid Project No. 13-6);
2.	Theuco	v along	, same on a	curve to the	e feft with a radius of 17,223.80 feet, the radial azimuth from the radius point to the end of the curve being: 92° 29' 05.5" the chord azimuth and distance being: 3° 29' 17.75" 603.24 feet;
3.	1044	00.		47().(R)	feet along the remainder of Lot 6 of the Walkapu Hema Large ( of Subdivision, being also the remainder of Grant 3152 to Henry Cornwell;
4.	148	00.		190.00	feet along same;
5.	76 <sup>-</sup>	()()`		290.67	feet along same;
5.	106°	27.		59.40	feet along same;
6.	1785	00,		38().00	feet along same;
7.	206°	00*		475.00	feet along same:
8.	171.	(10,		100.00	feet along same;
9,	102*	00.		760.00	feet along same;

Exhibit "1"

Waikapu Hema Large Lot Subdivision, Portion of Lot 6

Page 1 of 2 Pages

10,	727	00,	60.00	feet along same;
11.	102*	00.	3.39.87	feet along same;
12.	195°	00.	287.57	feet along same:
13.	Hienu	e alon	g same on a curve to th	e left with a radius of 1,500.00 feet, the chord azimut and distance being:
				174° 00° 1,075,10 feet:
14.	153"	00.	107.13	feet along same;
15	243"	001	567.00	feet along same;
16.	Thene	e alon	g I ot 2 of the Hawaii T	ropical Plantation Subdivision, being also remainder of Grant 3152 to Henry Cornwell on a curve to the left with a radius of 400.00 feet, the chord azimuth and distance being: 309° 52' 30° 314.19 feet;
17.	2864	451	1.430.00	feet along same to the point of beginning and containing an area of 87.832 Acres.
				This work was prepared by me or under my supervision, UCENSED PROFESSIONAL LAND SURVEYOR No. 12960 HURLING SURVEYOR No. 12960 HURLING INC.
Wailu	Will Pa ku, Ha 15, 201	wali 9	. Suite 203 6793	Michael E. Silva Licensed Professional Land Surveyor Certificate Number 12960 License Expires: 4/30/18
3 P.O				

,

Waikapu Hema Large Lot Subdivision, Portion of Lot 6

Page 2 of 2 Pages

-----

٠

#### DESCRIPTION

#### WAIKAPU HEMA LARGE LOT SUBDIVISION PORTION OF LOT 6

Being a portion of Lot 6 of Waikapu Hema Large Lot Subdivision, being also all of Royal Patent 4948, Land Commission Award 2577, Apana 3 to Hakiki and being also portions of Royal Patent 3131, Land Commission Award 1048, Apana 2-3 to Napailoi, Royal Patent 3138, Land Commission Award 2394, Apana 1 to Kacha, Grant 1844 to J. Sylva, and Grant 1844, Apana 1 to J. Sylva situated in Waikapu, Wailuku, Island and County of Maui, State of Hawaii.

Beginning at the Southeast corner of this parcel, the coordinates of said point of beginning referred to Government Survey Triangulation Station "LUKE" being:

#### 11,159.99 feet South

4,938.21 feet West

and running by azimuths measured clockwise from True South:

I	101"	00,	320.00	feet along the remainder of Lot 6 of the Waikapu Hema Large Lot Subdivision, being also the remainders of Grant 1844, Apana 1 to J. Sylva, Royal Patent 3131, Land Commission Award 1048. Apana 2-3 to Napailoi, and Grant 1844 to J. Sylva;
) 	100-	00,	215.00	lect along the remainder of Lot 6 of the Waikapu Hema Large Lot Subdivision, being also the remainders of Grant 1844, Apana 1 to J. Sylva, , and Grant 1844 to J. Sylva;;
3.	120'	00'	450.00	feet along the remninder of Lot 6 of the Waikapu Hema Large Lot Subdivision, being also the remainder of Grant 1844 to J. Sylva;
4.	45"	00.	480.00	leet along same:
\$.	148°	00.	409.00	feer along same;
6.	159	(h) <sup>,</sup>	400.00	feet along same:
7.	7.5*	00.	220.00	feet along same:
8.	1792	<u>00</u> ,	750.00	feet along same:
Ŷ	271°	00,	1.235.00	feet along same;

Walkapu Hema Large Lot Subdivision, Portion of Lot 6

Page 1 of 2 Pages

10	13.	00.	367.00	feet along sume;
11.	2681	ŮŮ`	257.80	feet along the remainder of Lot 6 of the Waikapu Hema Large Lot Subdivision, being also the remainders of Grant 1844 to J. Sylva and Royal Patent 3138 Land Commission Award 2394, Apana I to Kacha;
12.	9 <u>-</u>	30,	550.00	feet along the remainder of Lot 6 of the Waikapu Hema Large Lot Subdivision, being also the remainders of Royal Patent 3138 Land Commission Award 2394, Apana 1 to Kacha and Grant 1844, Apana 1 to J. Sylva;
13	275*	10,	415.84	feet along remainder of Lot 6 of the Waikapu Hema Large Lot Subdivision, being also the remainder of Grant 1844, Apana 1 to J. Sylva:
14	20*	33.	322.87	feet along Lot 2 of the Hawaii Tropical Plantation Subdivision, being also the remainder of Grant 1844. Apana 1 to J. Sylva:
15.	357"	07.	420.08	feet along some to the point of beginning and containing an area of 48.807 Acres. This work was prepared by me or under my supervision.
				CHAEL E. SILE PROFESSIONAL LAND SURVEYOR No. 12960
				FUKUMOTO ENGINEERING, INC.

Michael F Silva

1721 Wili Pa Loop, Suite 203 Wailuku, Hawaij 96793 September 20, 2018 Michael E. Silva Licensed Professional Land Surveyor Certificate Number 12960 License Expires: 4/30/20

W Jo T

Waikapu Hema Large Lot Subdivision, Portion of Lot 6

Page 2 of 2 Pages

#### DESCRIPTION

#### HAWAII TROPICAL PLANTATION SUBDIVISION Lot 2

Being all of I of 2 of Hawaii Tropical Plantation Subdivision, being also all of a Polima, Royal Patent 3131, 1 and Commission Award 10,481, Apana 1, Mahele 1 to Napailoi, Royal Patent 3142, Land Commission Award 11,022, Apana 6 to Wahhineealii, Royal Patent 3148, Land Commission Award 10,160, Apana 1 to Mahoe, Royal Patent 3156, Land Commission Award 3527, Apana 1 to Kamohai, Royal Patent 6374, Land Commission Award 9324, Apana 2 to Keakini and being also portions of Royal Patent 498, Land Commission Award 236-1, Apana 1 to Charles Copp. Royal Patent 3130, Land Commission Award 8874, Apana 1 to Kancae, Royal Patent 4014, 1 and Commission Award 5774, Apana 2 to Kaii, Royal Patent 4115, Land Commission Award 3224, Apana 3 to Opunui, Grant 1844, Apana 1 to J. Sylva, Grant 1844, Apana 2 to J. Sylva, Grant 2069 to Kani, Grant 2069 to Kaai, Grant 3043 to J. Boardman, and Grant 3152 to Henry Cornwell situated in Waikapu, Wniluku, Island and County of Mauí. State of Hawaii.

Beginning at the Southerly corner of this parcel on the Westerly side of Honoapiilani Highway (Federal Aid Project No. 13-G), the coordinates of said point of beginning referred to Government Survey Triangolation Station "LUKE" being:

#### 12,973.62 Test South

#### 3,232.36 feet West

and running by azimuths measured clockwise from True South:

١.	106°	45'	1,430.00	<ul> <li>feet along Lot 6 of the Walkapu Herna Large-Lot Subdivision, being also the remainder of Grant 3152 to Henry Cornwell;</li> </ul>
1	Thence	along same on a	curve to th	he right with a radius of 400.00 feet, the chord azimuth and distance being:
				141" 56' 460.96 feet;
3.	177''	07`	1,460.00	J feet along Lot 6 of the Waikapu Herna Large-Lot Subdivision, being also the remainders of Grant 3152 to Henry Cornwell, Grant 1844, Apana 2 to J. Sylva, and Grant 1844, Apana 1 to J. Sylva;
4.	2005	33.	596,14	4 feet along Lot 6 of the Waikapu Hema Large-1 of Subdivision, being also the remainder of Grant 1844. Apana 1 to J. Sylva;

Hawaii Tropical Plantation Subdivision, Lot 2

Page 1 of 4 Pages

5.	291°	42,	30''	58,59	feet along Lot 6 of the Waikapu Hema Large-1 of Subdivision, being also the remainder Grant 1844, Apana 1 to J. Sylva;
6.	305*	13*		264,12	feet along Lot 6 of the Waikapu Hema Large-Lot Subdivision, being also the remainders of Grant 1844, Apana 1 to J. Sylva and Royal Patent 4014, Land Commission Award 5774, Apana 2 to Kaai;
7.	327 <sup>.</sup>	10,		111.95	fect along Lot 6 of the Waikapu Hema Large-Lot Subdivision, being also the remainder of Royal Patent 4014, Land Commission Award 5774. Apana 2 to Kaai;
8.	226°	10.		17.92	feet along the remainder of Royal Patent 4014. 1 and Commission Award 5774, Apana 2 to Kaai;
Y.	2.22°	301		81.90	feet along same;
}()	133.	20.		40,00	feet along same:
11.	154*	32'		79.57	feet along Koyal Patent 4115, Land Commission Award 3224, Apana 5 to Opunui:
12.	5413	511		99.68	feet along Grant 2069, Apana 2 to Kaai;
13,	243"	45		84.50	feet along Royal Patent 6223, Land Commission Award 3526, Apana 1 to Kekoaheewale:
14.	2.35°	39.		68.00	feet along the Grant 1713 to John Ross:
15.	307*	50.		10.00	feet along the remainder of Royal Patent 4115, Land Commission Award 3224, Apana 3 to Opunui;
1ŏ.	2250	00,		19.78	feet along Royal Patent 4115, Land Commission Award 3224. Aparts 3 to Optinui:
17.	235.,	31.	08"	318.56	feet along Royal Patent 4115, Land Commission Award 3224, Apana 3 to Opunui and Royal Patent 4122, Land Commission Award 3397, Apana 1-2 to Pubi:
18.	223°	33'		58.58	leet along Royal Patent 4122, Land Commission Award 3397, Apana 1-2 to Puhi:

Hawali Tropical Plantation Subdivision, Lot 2

Page 2 of 4 Pages

19,	321*	27`	53,55	feet along Lot 4 of Hawaii Tropical Plantation Plantation Subdivision, being also along Royal Patent 4014, Land Commission Award 5774, Apana 2 to Kaai;
30.	287*	40`	152.19	feet along same:
21	283	30'	120.00	feet along same;
22.	325	10.	88.31	feet along Lot 3 of the Hawaii Tropical Plantation Subdivision, being also along the remainder of Royal Putent 498, Land Commission Award 236-1. Apana 1 to Charles Copp:
23.	16	501	209.00	feet along same;
24.	25°	20'	195.00	feet along same:
25.	Thene	פ מוסחפ הוווור טו זו כו	irve to thi	e right with a radius of 230.00 feet, the chord azimuth and distance being: 55° 12′ 30° 229.13 feet;
26,	855	051	125.00	feet along some:
27	Then	e along Royal Paten	l 6374, L.	and Commission Award 9324, Apana 2 to Keakini. along the remainders of Royal Patent 4014. Land Commission Award 5774, Apana 2 to Kaai and Royal Patent 3130. Land Commission Award 8874. Apana 1 in Kaneae on a curve to the left with a radius of 151.00 feet, the chord azimuth and distance being: 49° [7' 30]? 176.62 feet;
28.	13"	30.	243.00	feet along the remainder of Grant 2069 to Kaai:
<u>.</u> ?9.	26 <sup>.*</sup>	15.	539,50	feet along same;
30.	2951	551	142.26	feet along same;
31.	5"	10.	285.00	feet along remainder of Grant 2069 to Kaai and Grant 2960 to Boardman;
32.	73÷	00.	91.00	) feet along the remainder of Grant 2960 to Boardmun;
33.	3461	40*	40.01	) feet along same;

Hawaii Tropical Plantation Subdivision, Lot 2

Page 3 of 4 Pages

- 14. 354° 00'
- 35 286° 45'
- 36. 4\* 29\* 30\*
- 302.03 feet along same;
- 1,319.23 feet along remainders of Cirant 2960 to J. Boardman, Cirant 3152 to Henry Cornwell, and Cirant 3043 to J. Boardman;
- 651.86 feet along the Westerly side of Honoapiilani Highway (F.A.P. No. 13-G) to the point of beginning and containing an area of 53.630 Acres.

This work was prepared by me or under my supervision,



TUKUMOTO ENGINEERING, INC.

Michaet L. Silva Licensed Professional Land Surveyor Certificate Number 12960 License Expires: 4/30/18

(72) Wili Pa Loop, Suite 203Wadhiku, Hawaii 96793March 5, 2018

What

Page 4 of 4 Pages

#### DESCRIPTION

#### PORTION OF LOT 6 OF WAIKAPU HEMA LARGE-LOT SUBDIVISION AND TAX MAP KEY (2) 3-6-006:036

Being a portion of Lot 6 of Waikapu Hema Large-Lot Subdivision, being also all of Land Commission Award 3337. Apana 4 to Naanaa and being also portions of Royal Patent 3124. Fand Commission Award 2609. Apana 1 and 5 to Poepoe, Royal Patent 3150, Land Commission Award 5551. Apana 2 to Kekua, Royal Patent 4014, Land Commission Award 5774. Apana 2 to Kaai and Cirant 1844, Apana 1 to J. Sylva situated in Waikapu, Wailuku, Island and County of Maui, State of Hawaii.

Beginning at the North corner of this parcel, the coordinates of said point of beginning referred to Government Survey Triangulation Station "LUKE" being:

#### 9.791.73 feet South

#### 4,611,04 feet West

and running by azimuths measured clockwise from True South:

١.	3125	57	197.60	feet along Royal Patent 3156, 1 and Commission Award 3527, Apana 3 to Kaalaen;
2.	257	42`	38.90	feet along Grant 1712, Apana 2 to Ibu;
3.	288°	27'	35.60	feet along same;
4.	194	27'	41.66	Feet along Royal Patent 3141, Land Commission Award 3523, Apana 3 to Kalabouka and Royal Patent 4115, Land Commission Award 3224. Apana 5 to Optimui;
5.	3435	54'	177.0	feet along Royal Patent 4115, Land Commission Award 3224, Apana 5 to Opunui:
6.	3467	561	30" 28.4	1 feet along same;
7.	286'	301	21.1	) feet along same;
8.	221'	50°	75.9	) fort along same;
9.	3131	20.	40.()	0 feet along Lot 2 of the Hawaii Tropical Plantation Subdivision, being also the remainder of Royal Patent 4014, Land Commission Award 5774, Apana 2 to Kaai;

Waikapu Hema Large-Lot Subdivision, Por. of Lot 6 and Tax Map Key (2) 3-6-006:036

Page 1 of 2 Pages

10.	42''	30,		81.90	feet along same;
14.	46.	10.		47,921	fect along same:
12	47	10.		111,95	feet along same;
12.	125	13.		264,12	feet along Lot 2 of the Hawaii Tropical Plantation Subdivision, being also the remainders of Royal Patent 4014, Land Commission Award 5774. Apana 2 to Kaai and Grant 1814. Apana 1 to J. Sylva:
13,	]   <sup>n</sup>	45.	30"	\$8,59	feet along Lot 2 of the Hawaii Tropical Plantation Subdivision, being also the remainder Grant 1844, Apana 1 to J. Sylva;
1).	192	26.	23"	143,95	feet along the remainder Lot 6 of the Waikapu Hema Large-I at Subdivision, being also the remainder of Grant 1844, Apana 1 to J. Sylva;
15.	1865	ň <u>2</u> '	53"	79.99	feet along same;
16.	210 <sup>.</sup>	()()*		196.90	feet along the remainder 1 of 6 of the Waikapu Hema Large-Lot Subdivision, being also the remainders of Grant 1844, Apana 1 to J, Sylva, Royal Patent 3150, Land Commission Award 5551, Apana 2 to Kekua, and Grant 1704 to Opunul to the point of beginning and containing on area of 2 810 Acres.
					This work was prepared by me or under my supervision.



FUKUMOTO ENGINEERING, INC.

--

1721 Will Palloop, Suite 203 Wailuku, Hawali 96793 March 5, 2018 Michael J., Silva Licensed Professional Land Surveyor Certificate Number 12960 License Expires: 4/30/18

•---

------

. .

Waikapu Hema Large-Lot Subdivision, Por. of Lot 6 and Tax Map Key (2) 3-6-006:036

Page 2 of 2 Pages

#### DESCRIPTION

#### HAWAII TROPICAL PLANTATION SUBDIVISION LOT 3

Being all of 1 of 3 of Hawaii Tropical Plantation Subdivision, being also all of Grant 1674 to F.W. Gleason: Grant 2342 to E. Bal; Royal Patent 324, Land Commission Award 455. Apana 2 to Hau; Royal Patent 4014, Land Commission Award 5774, Apana 4 to Kaui; Royal Patent 3130, Land Commission Award 8874, Apana 3 to Kancae: Land Commission Award 462, Apana 2 to Alahuka: Royal Patent 6374. Land Commission Award 5324, Apana 2 to Keakini; Royal Patent 3130, Land Commission Award 8874, Apana 2 to Kaneac; Royal Patent 3139, Land Commission Award 491. Apana 2 to Hoowahine: Grant 2747, Apana 2 to E. Bal: Royal Patent 3139, Land Commission Award 491, Apana 1 to Hoowahine: 1 and Commission Award 462, Apana 1 to Mahuka: Royal Patent 3156, Land Commission Award 3527, Apana 1 to Kamohai; Royal Patent 31.39, Land Commission Award 491, Apana 3 to Hoowahine: Grant 1146 to Antonio Sylva; Royal Patent 41, Laud Commission Award 416, Apana 1 to John Crowder; Royal Patent 41, Land Commission Award 416, Apana 2 to John Crowder; and being also portions of Grant 2904 to John Crowder: Grant 3152 to Henry Cornwell; Grant 3043 to J. Boardman; Grant 2960 to J. Buordman: Grant 2069 to Kaui; Royal Patent 3130, 1 and Commission Award 8874. Apana 1 to Kaneae: Royal Patent 4014, Land Commission Award 5774, Apana 2 to Kaai; Royal Patent 498, 1 and Commission Award 230-1, Apana 1 to Charles Copp situated in Waikapu, Wailuku, Island and County of Maui, State of Hawaji.

Beginning at the Northensterly corner of this parcel on the Westerly side of Honoaplilani Highway (Federal Aid Project No. 13-G), the coordinates of said point of beginning referred to Covernment Survey Triangulation Station "LUKE" being:

10,850.15 feet South

#### 2,816.41 feet West

and running by azimuths measured clockwise from True South;

•	1.	1 henc	c abm <u>e</u>	the Wester	rty side of t	lonoapiilani Highway (Federal Aid Project No. 13-G) on a curve to the right with a radius of 12,242,70 feet, the radial azimuth from the radius point to the beginning of the curve being: 284° 35° 07°; the radial azimuth from radius point to the end of the curve being: 287° 13° 13°; and the chord azimuth and distance being:			
									563.99 feet:
	2	17,	13.	30"	296.94		-		rly side of Honoapiilani id Project No. 13-Gi):

Hawaii Propied Plantation Subdivision, Lot 3

Page 1 of 4 Pages

3.	Thenc	e alony	g same on a c	curve to the	e left with a radius of 2,899.93 feet, the chord azimuth and distance being: 10° 51° 30° 643.15 feet:
					10° 51' 30" 643.15 feet:
÷	44	29,	30"	16.00	feet along same;
5.	106*	45		1,319.23	fect along Lot 2 of Hawaii Tropical Plantation Subdivision, being also the remainders of Grant 3043 to J. Boardman, Grant 2960 to J. Boardman, and Grant 3152 to Henry Cornwell:
6.	174۴	00,		302.03	feet along Lot 2 of Hawaii Tropical Planation Subdivision, being also the remainder of Grant 2960 to J. Boardman;
7	166°	40`		40.00	feet along same:
8.	255"	00.		91.00	feet along same;
9.	185	10.		285.00	feet along Lot 2 of Hawnii Tropical Plantation Subdivision, being also the remainder to Grant 2960 to J. Boardman;
10.	[]5"	55.		142.26	feet along Lot 2 of Hawaii Tropical Plantation Subdivision, being also the remainder to Grant 2069 to Kaal;
[].	206°	15'		539.50	feet along same:
12.	193'	301		243,00	feet along same:
13.	Thea	ce alon	g I.m 2 of 11	lawaii Trop	bical Plantation Subdivision, being also the remainders of Grant 2069 to Kaai, Royal Patent 3130, Land Commission Award 8874, Apana 1 to Kancae, and Land Commission Award 5774, Apana 2 to Kaai on a curve to the right with a radius of 151,00 feet, the chord azimuth and distance being: 229° 17' 30° 176.62 feet;
14	265°	' ()5`		125.00	Feet along Lot 2 of Hawaii Tropical Plantation Subdivision, being also the remainder Royal Patent 498, Land Commission Award 236-1, Apara 1 to Charles Copp.

Hassaii Tropical Plantation Subdivision, Lot 3

Page 2 of 4 Pages

-

30

\_\_\_\_\_

15.	Thene	e along same on a ci	urve to the	e left with a radius of 230.00 and distance being:	feet. the chord azimuth
					229.13 feet;
16.	2050	201	195,00	feet along same:	
17.	1965	su'	209.00	fect along same;	
18.	2120	10.	88.31	feet along same:	
19.	283*	301	208.78	feet along 1 of 4 of Hawaii T Subdivision, being also the Patent 4014, Land Commiss 1 to Kaai;	remainder of Royal
20.	301*	301	195.00	feet along Lot 4 of Hawaii 1 Subdivision, being also the to Henry Cornwell;	
21.	276°	46'	57.80	feet along Grant 3152 to He	nry Carnwell;
.2.	4"	14'	160.90	feet along Royal Patent 102 Award 432 to Anthony Sylv	
23.	357'	051	61,60	feet along same:	
24.	354	18.	33.54	fect along same;	
25.	86	01'	63 90	feet along Lot 12 of the Wa the remainder of Royal Pate Commission Award 432 to	ent 102, Land
26.	351 <sup>2</sup>	55`	40.00	feet along same;	
27.	3507	06,	455.70	feet along Lot 12, Lot 14, 1 Place of Walkapu Fract, be Patent 102, Land Commiss Anthony Sylva:	ing also along Royal
28.	340,	25`	172.20	Feet along Lot 8, Olo Place Tract, being also along Gra	
29.	274'	06'	222.20	<ul> <li>féct along Lot 7, Loi 6, Loi</li> <li>Waikapu Fract, being also</li> <li>Antonio Sylva;</li> </ul>	5, Lot 4, Lot 3 of along Grant 1515 to

Hawaii Tropical Plantation Subdivision, Lot 3

Puge 3 of 4 Pages

-----

- --

## 30. 2465 49'

138.02 feet along Lot 2 of the Waikapu Tract, being also along the remainder of Grant 2904 to John Crowder to the point of beginning and containing an area of 59.054 Acres.

This work was prepared by me or under my supervision.



FUKUMO TO ENGINEERING, INC.

**e**....

Michael E. Silva Licensed Professional Land Surveyor Certificate Number 12960 License Expires: 4/30/18

1721 Wili Pa Loop, Suite 203 Wailuko, Hawaii 96793 March 5, 2018

W1941

Hawali Tropical Plantation Subdivision, Lot 3

Page 4 of 4 Pages

#### DESCRIPTION

#### WAIALE PARK (LARGE-LOT) SUBDIVISION PORTION OF LOT 2

Being a portion of 1 of 2 of Waiale Park (Large-Lut) Subdivision, being also portions of Royal Patent 324, Land Commission Award 455 to Haa, Land Commission Award 411 to Poonui, Grant 2747 to Fugene Bal, and Grant 3152 to Henry Cornwell situated in Walkapu, Island and County of Maui, State of Hawaii.

Beginning at the Southerly corner of this parcel on the Easterly side of Honoapiilani Highway (Federal Aid Project No, 13-G), the coordinates of said point of beginning referred to Government Survey Triangulation Station "LUKE" being:

15.360.54 feet South

3,339.81 feet West

and running by azimuths measured clockwise from True South:

1	l henco	s alony	the leaster	rly side of H	bonoaplilani Highway (Federal Aid Project No. 13-G) on a curve to the right with a radius of 17,153.80 fvel, the radial azimuth from the radius point to the beginning of the curve being: $92^{\circ}$ 37' 04.2"; and the chord azimuth and distance being: $183^{\circ}$ 33' 17.1" 560.98 feet:
?	1841	29.	30''	2,494 86	feet along same;
3.	Thence	ះ សាលាផ្	same on t	a curve to the	e right with a radius of 2,829.93 feet, the chard azimuth and distance being: 190° 51° 30°° 627.63 feet;
ન.	197°	13'	3()"	296.94	feet along same;
5	l hene	e ຢູເຫເບັ	I SAME ON I	a curve to th	e left with a radius of 12.312.70 feet, the radial azimuth from the radius point to the end of the curve being; 280 <sup>a</sup> 59 <sup>a</sup> 15 <sup>a</sup> ; and the chord azimuth and distance being; 194 <sup>c</sup> 06 <sup>a</sup> 22.5 <sup>a</sup> 1.339.76 feet;
<u>რ</u> .	280%	481	30''	88.20	feet along the remainder of Land Commission Award 411 to Poonui;
7.	192°	04.		89.20	feet along same;

Walule Park (Large-Lot) Subdivision, Portion of Lot 2

Page 1 of 5 Pages

8.	191° 47' 171.33	feet along the remainders of I and Commission Award 411 to Poonul and Grant 2747 to Eugene Bal;
9.	266* 52' 137.19	feet along the bank of a meandering stream, being also the remainder of Grant 2747 to Eugene Bal;
10,	280" 28' 58.32	feet along same;
11.	272 38 30 99.27	feet along same:
12.	266* 20' 40' 96.78	feet along same;
13,	257' 52' 09'' 130.37	feet along same;
14.	253- 47' 10'' 106.23	feet along same;
15,	253" 18' 20" 71.30	feet along same.
16.	Thence along same on a curve to the	e rìght with a radius of 61.00 feet, chord azimuth and distance being: 286° 39° 10° 67.06 feet:
17.	.00' 00' 123.33	feet along same:
18.	Thence along same on a curve to t	the left with a radius of 172,00 feet, the radial azimuth from the radius paint to the end of the curve being; 357' 07' 20"; and the chord azimuth and distance being; 293' 33'' 40'' 153,16 feet;
19	Thence along the bank of a meand	ering stream, being also the remainders of Grant 2747 to Hugene Bal and Grant 3152 to Henry Cornwell on a curve to the right with a radius of 159.00 feet, the radial azimuth from the radius point to the beginning of the curve being: $177^{\circ}$ 07' 20"; and the chord azimuch and distance being: $281^{\circ}$ 27' 35" 78.75 feet:
20.	295" 47' 50" [35.8]	Feet along the bank of a meandering stream, being also the remainder of Grant 3152 to Henry Cornwell;
21.	Thence along same on a curve to t	he right with a radius of 172.00 feet, the radial azimuth from the radius point to the end of the curve being: 237° 54° 40°; and the chord azimuth and distance being: 311° 51° 15° 95.15 feet:

Watale Park (Large-Lot) Subdivision, Portion of Lot 2

Page 2 of 5 Puges

22.	f ti ti a	left with a radius of 458.00 feet, the radial azimuth from the radius point to the beginning of the curve being: $57^{\circ}$ 54' 40"; the radial azimuth from the radius point to the end of the curve being: $35^{\circ}$ 24'; and the chord azimuth and distance being: 316° 39' 20" 178.79 feet;
23.	1 	left with a radius of 308.00 feet, the radial azimuth from the radius point to the beginning of the curve being: $35^{\circ}$ 24'; the radial azimuth from the radius point to the end of the curve being: $7^{\circ}$ 26' 10"; and the chord azimuth and distance being: 291" 25' 05" 148.84 feet;
24	ר ע ע ע ע ע ע ע ע ע ע ע ע ע ע ע ע ע ע ע	left with a radius of 610.00 feet, the radial azimuth from the radius point to the heginning of the curve being: 7° 26' 10"; the radial azimuth from the radius point to the end of the curve being: 351° 33' 30"; and the chord azimuth and distance being: 269° 29' 50" 168.50 feet:
25		right with a radius of 198.00 feet, the radial azimuth from the radius point to the beginning of the curve being: $171^{\circ}$ 33' 30'; the radial azimuth from the radius point to the end of the curve being: $197^{\circ}$ 21'; and the chord azimuth and distance being: 274° 27' 15'' 88.38 feet;
26,	287 21 73.41	feet along same:
27.		and along Lot 1 of the Waiale Park (Large-Lot) Subdivision, being also the remainder Grant 3152 to Henry Conwell on a curve to the left with a radius of 3.960.00 feet, the radial azhnuth from the radial point to the beginning of the curve being: 106° 12° 21° and the chord azimuth and distance being: 10° 53° 40.5° 733 12 feet;

Waiałe Park (Large-Lot) Subdivision, Portion of Lot 2

Page 3 of 5 Pages

28.	5° 35'	1,498.28	feet along Lot 1 of the Waiale Park (Large-Lot) Subdivision, being also the remainders of Grant 3152 to Henry Cornwell and Grant 2747 to Eugene Bal;
29.	Thence along Lot 1	of the Waiale Pi	ark (Large-Lot) Subdivision, being also the remainders of Grant 2747 to Eugene Bal and Grant 3152 to Henry Cornwell on a curve to the right with a radius of 5,040.00 feet, the chord azimuth and distance being: 13° 16' 1,347.68 feet;
30.	20° 57'	521.33	feet along Lot 1 of the Waiale Park (Large-Lot) Subdivision, being also the remainder of Grant 3152 to Henry Cornwell;
31.	Thence along same	on a curve to the	e right with a radius of 1,800.00 feet, the chord azimuth and distance being: 28° 37' 57'' 481.26 feet;
32.	126° 18' 54''	80.00	feet along the remainder of Lot 2 of the Waiale Park (Large-Lot) Subdivision, being also the remainder of Grant 3152 to Henry Cornwell;
33.	Thence along same	on a curve to the	e right with a radius of 1,720.00 feet, the chord azimuth and distance being: 64° 19' 57'' 1,615.91 feet;
34.	92° 21'	163.44	feet along same;
35.	Thence along same	on a curve to th	e right with a radius of 40.00 feet, the radial azimuth from the radius point to the end of the curve being: 92° 37' 04.2"; and the chord azimuth and distance being: 137° 29' 02.1" S6.70 feet to the point of beginning and containing an area of 243.772 Acres.

Waiale Park (Large-Lot) Subdivision, Portion of Lot 2

Page 4 of 5 Pages

. . . . .

36

This work was prepared by me or under my supervision.



FUKUMOTO ENGINEERING, INC.

Michael L. Silva

Licensed Professional Land Surveyor Certificate Number 12960 License Expires: 4/30/18

1721 Wili Palloop, Suite 203 Wailuku, Hawaii 96793 March 5, 2018

W1991

Waiale Park (Large-Lot) Subdivision, Portion of Lot 2

Page 5 of 5 Pages

# EXHIBIT "2"

Land Zoning Map

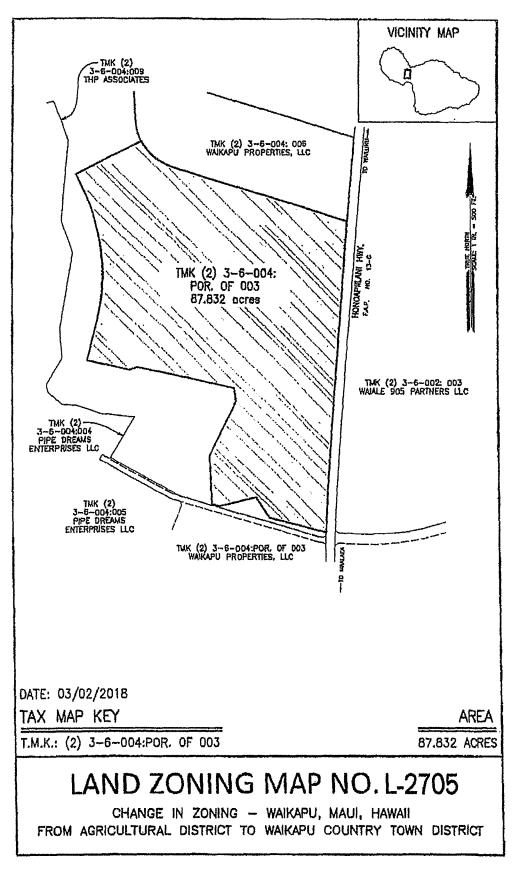
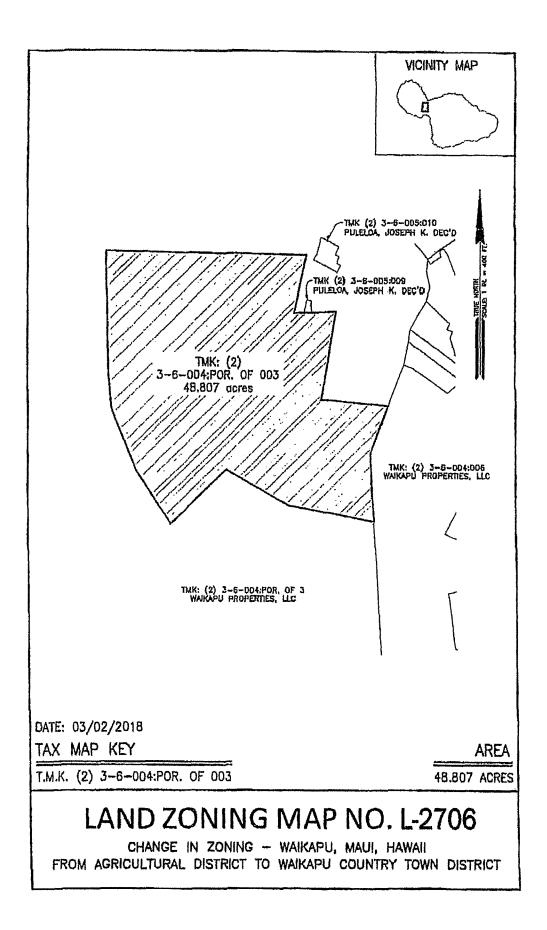
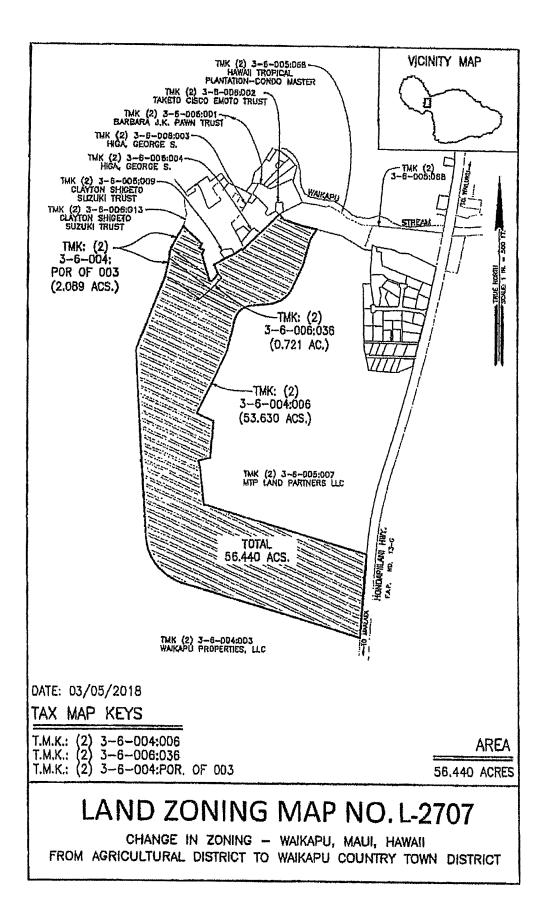
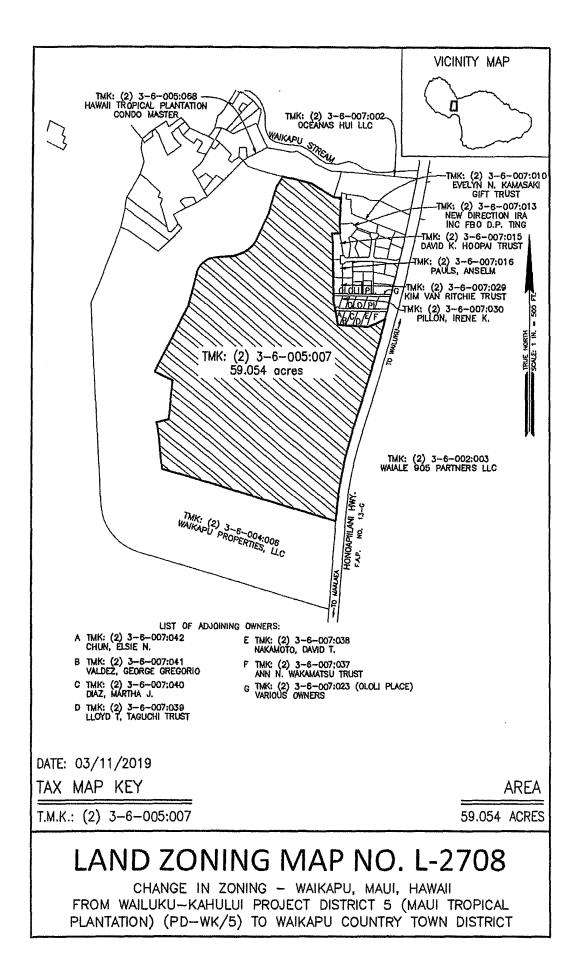
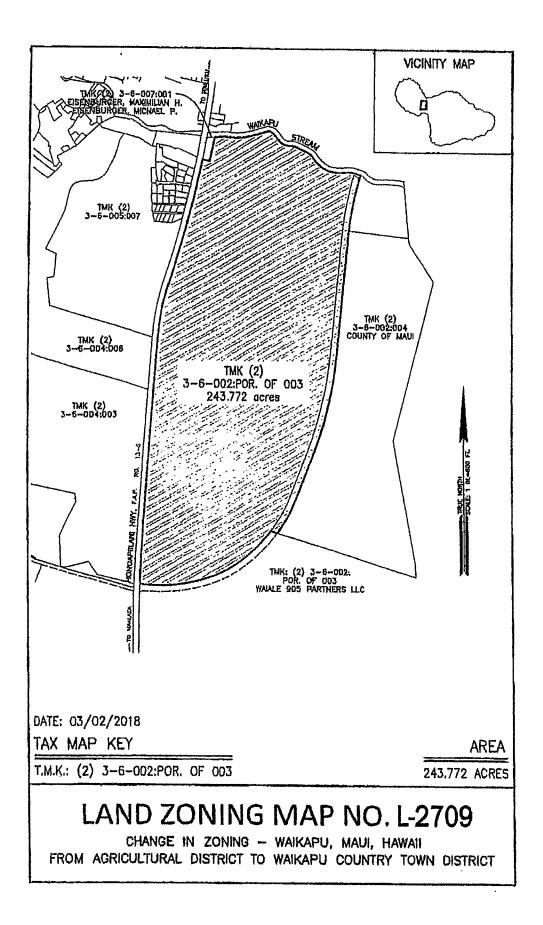


Exhibit "2"









# EXHIBIT "3"

Conditions of Zoning

#### EXHIBIT "3"

## CONDITIONS OF ZONING

As it relates to the following conditions, "Landowners" means Waikapu Properties, LLC; MTP Land Partners, LLC; the William Filios Separate Property Trust dated April 3, 2000; Waiale 905 Partners, LLC; and any future owner or lessee.

- 1. Transportation State Department of Transportation, Highways Division (SDOT-H).
  - a. Landowners shall mitigate all Project-generated traffic impacts as required by the SDOT-H. Landowners shall enter into an agreement regarding the scope and timing of required traffic improvements to mitigate the traffic related impacts of the project on SDOT-H facilities as generally indicated in the project's Pro Rata Share Calculations for Waikapu Country Town Project dated June 29, 2018, as approved by SDOT-H. The agreement shall be executed prior to the approval of the first subdivision application to the County of Maui for the project.
  - b. Landowners shall fully fund project intersections with Honoapiilani Highway only at the Main Street Intersection (also referred to as Study Intersection #9 in the TIAR/EIS) and at the Waiale Road Extension Intersection (also referred to as Study Intersection #13 in the TIAR/EIS.) Landowners are solely responsible for funding the Main Street and Waiale Road Extension intersection improvements.
  - c. Landowners shall conduct an analysis of the suitability of a roundabout at the required Honoapiilani Highway and Main Street Intersection. Landowners shall transmit its analysis with findings to the SDOT-H; County of Maui, Department of Planning (Department); and the County of Maui, Department of Public Works (DPW). The SDOT-H shall determine if such a roundabout or traffic signal must be funded by Landowners.
  - d. Landowners shall provide pedestrian crossings on Honoapiilani Highway at the intersections of Main Street and Waiale Road Extension, and ensure that the development layout provides pedestrian routes to these pedestrian crossings.

SDOT-H will confirm compliance with this condition.

2. Transportation – State Department of Transportation, Airports Division (SDOT-A). Landowners shall work with SDOT-A to confirm compliance with the Federal Aviation Administration or other relevant government agency's

guidelines and regulations regarding aircraft passage or airport operations at the Kahului Airport.

- 3. Transportation DPW.
  - a. Landowners shall conduct a pro rata traffic share study for the Waiale Road Extension and transmit it to DPW for review and approval prior to the County's approval of the first subdivision application for the project. The pro rata share study shall evaluate the project's percentage of future vehicle trips on the Waiale Road Extension from Waiko Road to Honoapiilani Highway.
  - Landowners shall enter into an agreement with DPW regarding the b. project's pro rata share contribution to the Waiale Road Extension from Waiko Road to Honoapiilani Highway. The agreement shall determine the project's pro rata share of the total anticipated costs for design and construction of the future Waiale Road Extension and the methods and timing by which the payments or similar contributions are made. The agreement will also consider the project's actual traffic generated insomuch as any reductions or increases in traffic than originally estimated may reduce or increase the pro rata share in the future. Further, Landowners shall deed the Waiale Road Extension right-of-way to DPW, upon demand, the value of which shall not be considered towards the pro rata share used in the agreement. The agreement shall be executed prior to the approval of the first subdivision application to the County of Maui for the project. DPW shall confirm compliance with this condition.
- 4. Stormwater Management and Drainage. Landowners shall maintain existing drainage patterns to the maximum extent feasible and shall implement Best Management Practices (BMPs) to: a) minimize infiltration and runoff from construction and vehicle operations, b) reduce or eliminate the potential for soil erosion and ground water pollution, and c) formulate dust control measures to be implemented during and after the construction process in accordance with Department of Health (DOH) and County of Maui guidelines, ordinances and rules. The BMPs shall include a program for the maintenance of drainage swales within the Project Area. The design of drainage improvements and maintenance approved by the DPW shall not increase runoff from the Project Area as a result of an increase in impervious surfaces. The DPW shall confirm compliance with this condition.
- 5. Residential Workforce Housing. Landowners shall provide residential workforce housing opportunities in accordance with the County of Maui's residential workforce housing requirements. The required number of residential workforce housing units as determined by the County of Maui shall be completed according to a timetable associated with the issuance of building permits for market-rate dwelling units as required by the Maui

County Code and as agreed to by the Department of Housing and Human Concerns. Landowners will not seek project approvals authorized by Chapter 201H, Hawaii Revised Statues, or similar project approvals for this project.

- 6. Wastewater. Landowners shall participate in the funding and construction of adequate private or public wastewater facilities for the Project Area. The wastewater facilities shall be in accordance with the applicable standards and requirements of the DOH and the County of Maui as applicable. If Landowners' proposed wastewater facilities are to be located within the State agricultural districts, Landowners shall apply for a State Special Permit in accordance with the provisions of Chapter 205, Hawaii Revised Statutes (HRS). If Landowners desire to request an initial or interim connection to County wastewater facilities for any dwellings, an agreement must be made to the satisfaction of the Department of Environmental Management and other applicable agencies prior to the issuance of any building permit. County or private operable wastewater facilities must be available to serve any use or structure prior to the issuance of the building permit for such use or structure.
- 7. Air Quality. Landowners shall participate in an air quality monitoring program as required by the DOH.
- 8. Education Contribution Agreement. Landowners shall contribute to the development, funding, and construction of school facilities in compliance with the Educational Contribution Agreement for Waikapu Country Town, undated but executed as of January 31, 2017, entered into by Landowners and the Department of Education. Landowners shall ensure that prospective buyers, purchasers, and subsequent owner-builders of lots are given notice of the requirement to pay the Central Maui District Impact Fee in accordance with the Educational Contribution Agreement. Such notice shall be recorded and run with the land.
- 9. Energy Conservation Measures. Landowners shall implement measures to promote energy conservation, sustainable design and environmental stewardship including the use of solar water heating and photovoltaic systems for on-site infrastructure systems, residential, commercial, and civic uses. Solar water heating systems shall be required for new single-family residential construction per Section 196-6.5, Hawaii Revised Statutes. Landowners shall provide information to home purchasers regarding energy conservation measures that may be undertaken by individual homeowners in the Project Area. Verification of compliance with this condition shall be provided to the Department prior to submitting any building permit application.
- 10. Water Conservation Measures. Landowners shall implement water conservation measures and BMPs such as the use of indigenous plants and as required by the County of Maui. Verification of compliance with this

condition shall be provided to the Department prior to submitting any building permit application.

- 11. Water System. Landowners shall participate in the funding and construction of adequate private or public water source, storage, and transmission facilities to accommodate the proposed uses for each subdivision in the Project Area in accordance with the applicable standards and requirements of the DOH and the County of Maui, with plans submitted for approval by the appropriate agency. Landowners shall coordinate with the Commission on Water Resources Management regarding the overall impact of water pumpage on the Waikapu aquifer. Further, Landowners shall submit such information to the Department of Water Supply as may be requested to reflect changes in water demand forecasts and supply for the proposed uses in accordance with the County of Maui's Water Use and Development Plan. Compliance with this condition shall be confirmed by the Department of Water Supply.
- 12. Street Lights. Landowners shall use fully shielded street lights within the Project Area to avoid impacts to avifauna and other wildlife populations and to prevent light diffusion into the night sky.
- 13. Sirens. Landowners shall fund and install three (3) civil defense warning sirens as specified by and in the locations identified by the State Department of Defense according to a timetable agreed upon by the State Department of Defense.
- 14. Parks. Landowners shall comply with the park dedication requirements of the County of Maui. Landowners shall provide a park construction and phasing plan approved by the Department of Parks and Recreation, DPW, and Department of Planning, which shall be in accordance with the Maui County Code. Landowners shall develop parks and recreational areas that may be used by all ages and are not used primarily as water retention basins.
- 15. Established Gathering and Access Rights Protected. Pursuant to Article XII, Section 7 of the Hawaii State Constitution, Landowners shall preserve and protect any established gathering and access rights of Native Hawaiians who have customarily and traditionally used the Project Area to exercise subsistence, cultural, gathering, and religious practices or for access to other areas for such purpose.
- 16. Agricultural Easement. Landowners shall submit to the Department an executed copy of the conservation easement or relevant instrument for 877.50 acres of adjacent agricultural lands as represented to the State of Hawaii Land Use Commission and to the County of Maui and depicted in Exhibit "1" prior to the first final subdivision approval. No dwelling or structure shall be constructed or used for residential or dwelling purposes,

including farm dwellings, farm labor dwellings and farm worker housing, on the agricultural lands that are subject to the agricultural easement or conservation easement, and such easement shall include this restriction. On the lands that are subject to the conservation easement, there shall be no animal hospitals and animal board facilities; riding academies; open land recreation uses, except that farm tours are allowed; parks for public use; and family child care homes. Landowners shall not seek county special use permits for open land recreation activities in the area subject to the conservation easement. There shall be no commercial agricultural structures, except farmer's markets and agricultural product stands in the area subject to the conservation easement. If any development is proposed in the area subject to the conservation easement or relevant instrument, Department of Land and Natural Resources State Historic Preservation Division (DLNR-SHPD) shall first determine whether an archaeological inventory survey shall be provided by Landowners for such area. Landowners shall notify the Department of any proposed development within the conservation easement lands and any determination made by DLNR-SHPD. Landowners shall supply adequate water for agricultural use in the areas subject to the conservation easement, to the maximum extent feasible. There shall be no removal of sand classified as Qdo in the USGS Mineral Resources Spatial Data as older dune deposits (Holocene and Pleistocene), from property identified for real property tax purposes as tax map keys (2) 3-6-002:003 and (2) 3-6-002:001.

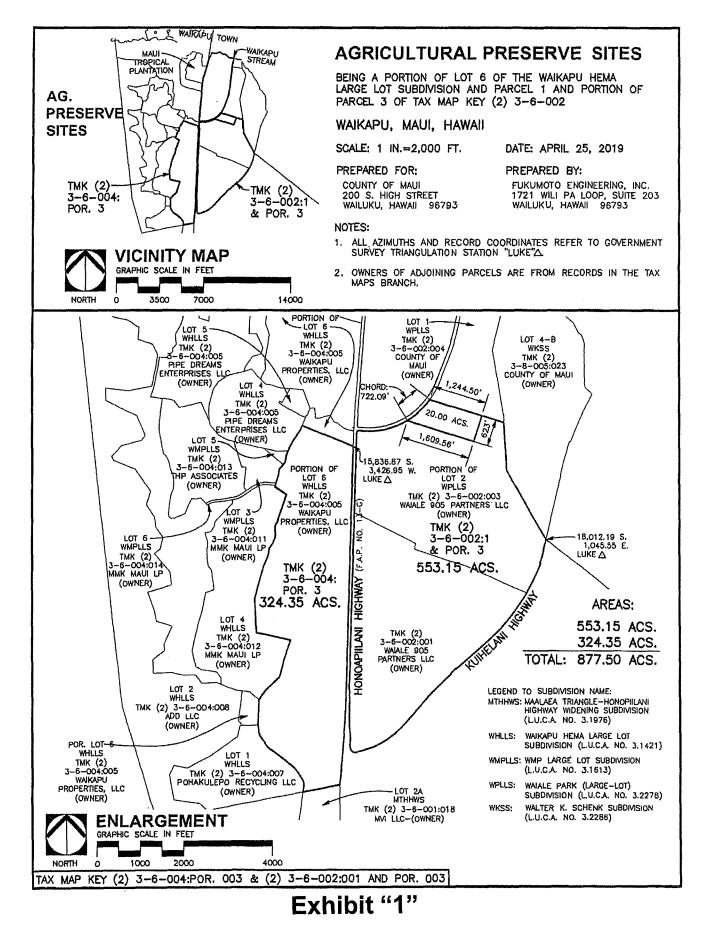
- 17. Notification of Agricultural Use. Landowners, and all subsequent owners, shall disclose to developers, purchasers, and lessees of the provisions of Chapter 165, Hawaii Revised Statutes, the Hawaii Right to Farm Act. The notice and disclosure shall be a part of any conveyance document such as a deed, lease, or agreement of sale. The notice and disclosure shall contain at least the following information: a) that the developers, purchasers, and lessees shall not take any action that would interfere with or restrain farming operations conducted in a manner consistent with generally accepted agricultural and management practices on adjacent lands in the State Land Use Agricultural District; and b) that potential nuisances from noise, odors, dust, fumes, spray, smoke, or vibration may result from agricultural uses on adjacent lands. For the purpose of this condition, the term "farming operations" shall have the same meaning as provided in Section 165-2, Hawaii Revised Statutes.
- 18. Archaeological and Historic Sites. Landowners shall provide the following prior to any ground disturbance, including the issuance of grading or grubbing permits, as agreed upon with DLNR-SHPD's acceptance of Landowners' Archaeological Inventory Survey: a) Archaeological monitoring for all ground disturbing activities pursuant to a DLNR-SHPD approved monitoring plan, which shall include data recovery of archaeological and historic sites; b) If site 50-50-04-5197 (Waihee Ditch) is impacted by the Project, it will be further documented in consultation with DLNR-SHPD; c) If any development is proposed for the area to be dedicated to agriculture,

DLNR-SHPD shall be notified and will make a determination on whether an archaeological inventory survey is to be provided by Landowners; d) Landowners shall submit a preservation plan to DLNR-SHPD for two (2) sites: the irrigation features (Site 50-50-04-7884) and the WWII bunker (Site 50-50-04-7883); and e) If there is an inadvertent discovery of single or multiple human skeletal remains, Landowners shall provide written consent to DLNR-SHPD extending for at least 30 days the statutory timeline outlined in Section 13-300-40, Hawaii Administrative Rules. The preservation plan shall be submitted to the DLNR-SHPD for review and acceptance prior to any ground disturbance in the vicinity of the two (2) sites. Landowners shall comply with all interim and permanent mitigation and preservation measures required by DLNR-SHPD. Landowners shall provide verification to the Department that DLNR-SHPD has determined that all required historic preservation measures have been implemented. Landowners shall notify DLNR-SHPD prior to the first ground disturbance activity.

- 19. Cultural. Landowners shall consult with those persons known as Waikapu Stream South Kuleana Lo'i Kalo Farmers and Hui o Na Wai 'Eha to minimize the impacts on their traditional customary rights and practices from any development in the Project Area. Additionally, Landowners shall grant access easements over the appropriate portions of the Project Area in favor of the owners of the Mahi-Puleloa parcels, identified as LCA 2944:3 to Ehunui (TMK: (2) 3-6-005:010) and as Grant 1513 to Ehunui (TMK: (2) 3-6-005:009) and in favor of the owners of the Kauihou parcels, identified as LCA 3340:1 (por.) to Nahau (TMK: (2) 3-6-005:067), as LCA 3103 to Kalawaia (TMK: (2) 3-6-005:014) and as LCA 3110:3.2 to Kuolaia (TMK: (2) 3-6-005:066). The easements shall be recorded and run with the land.
- 20. Endangered Species. Landowners shall implement the following procedures to avoid potential impacts to endangered species: a) Landowners shall not clear dense vegetation, including woody plants greater than fifteen feet (15 ft.) in height, along the periphery of the Project Area during the period from June 1 to September 15 of each year, which is the time that the Hawaiian hoary bat may be carrying young and thus could be at risk from the clearing activities; b) landowners shall consult with the United States Fish and Wildlife Service to determine measures needed with regard to the endangered Blackburn's Sphinx Moth and shall implement such measures in connection with the development of the Project Area; and c) for any nighttime work required during any construction within the Project Area and for long term features, exterior lighting shall be shielded so as to reduce the potential for interactions of or disturbance to Hawaiian Petrels and Newell's Shearwaters.
- 21. Development in Compliance with Maui Island Plan. Landowners shall develop the Project in substantial compliance with the Planned Growth Area Rationale and goals, objectives, policies, and implementing actions described in the Maui Island Plan for the Project identified as "Waikapu Tropical Plantation Town."

- 22. Infrastructure Deadline. Landowners shall complete construction of the backbone infrastructure, which consists of primary roadways and access points; internal roadways; on-site and off-site water, sewer, and electrical system improvements; and stormwater and drainage and other utility improvements within ten (10) years from February 26, 2018, the date of the State Land Use Commission Decision and Order approving Petition A15-798.
- 23. Compliance with Representations to the Maui County Council. Landowners shall develop the Project Area in substantial compliance with the representations made to the Maui County Council in its approval of the subject change in zoning. Failure to develop the Project Area in accordance with such representations may result in enforcement, including reversion of the Project Area to its former zoning and community plan classifications.
- 24. Annual Reports. Landowners shall provide the Department an annual report on the status of the development of the Project Area and Landowners' progress in complying with the conditions imposed herein. The first annual report shall be submitted within one (1) year of the effective date of the CIZ ordinance, and subsequent reports shall be submitted annually on or near the same date.
- 25. The Project Area's Agricultural Master Plan, as set forth in Chapter III, Section 5 of the project's Final EIS identifies an agricultural preserve that is subject to an agricultural conservation easement, and a balance of approximately 270 acres that is mauka of Honoapiilani Highway, for which the zoning remains agriculture. The approximately 270-acre area is depicted in Exhibit "2" as being a portion of Lot 6 and identified as the Mauka Agricultural Lands. The use of the 270-acre area is restricted as follows: principal uses: no animal sales yards are allowed; accessory uses: only the following accessory uses are allowed: two farm dwellings per lot; small scale energy systems, small-scale animal-keeping; and parks for public use. There shall be no more than two farm dwellings on each lot, and there shall be no farm labor dwellings. Landowners shall not seek county special use permits; state special permits; or approvals under Chapter 201H, Hawaii Revised Statutes. If subdivided, the 270-acre area shall consist of no more than five lots. Landowners shall record with the bureau of conveyances, or land court, as appropriate, this condition on property identified for real property tax purposes as tax map key (2) 3-6-004:003, as pertaining to the 270-acre area and provide proof of recordation to the Maui County Council prior to the first final subdivision approval, and such condition shall run with the land and bind all future owners or lessees of the area.
- 26. Landowners shall establish the Waikapū Cultural Preserve, Cultural Corridor and Riparian Buffer, as described in the Integrated Natural-Cultural Resource Preservation & Management Plan, dated June 2019, and attached as Exhibit "3," prior to the first final subdivision approval.

- 27. Landowners shall, prior to the first final subdivision approval, implement all priority projects described in the Integrated Natural-Cultural Resource Preservation & Management Plan, dated June 2019, and attached as Exhibit "3," except Waikapu Stream Priority Projects #2 and #3.
- 28. Landowners shall submit all street names in the Project Area for review and approval to the Public Works Commission. Streets in the Project Area shall be named in consideration of traditional land divisions, trade winds, and other natural and cultural factors relevant to the Project Area.



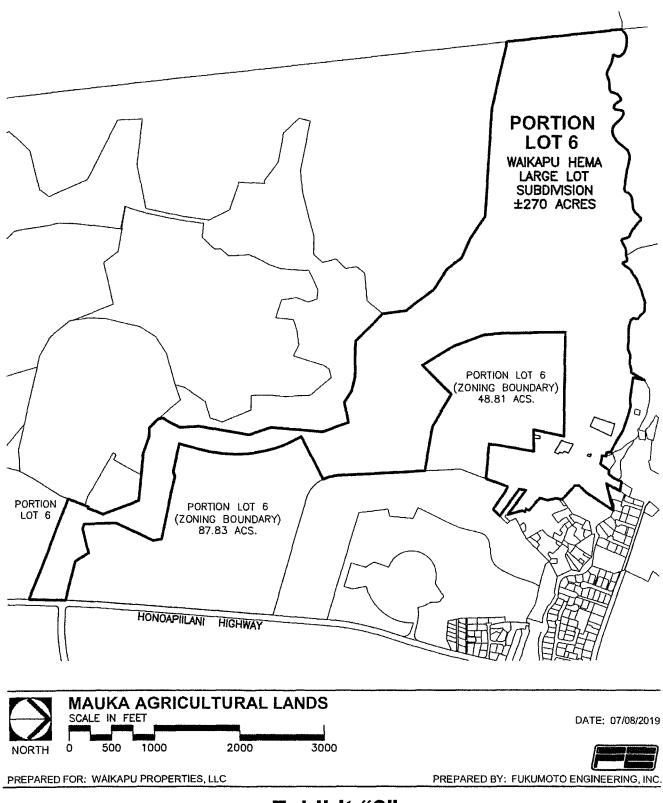


Exhibit "2"

# Integrated Natural-Cultural Resource Preservation & Management Plan

A Framework for Protecting, Enhancing and Stewarding the Natural & Cultural Resources of Waikapū set forth by the Waikapū Country Town Development



Prepared for Waikapū Properties, LLC & Wai'ale Partners, LLC PO Box 1870 Manteca, California 95336

> In Partnership with Planning Consultants Hawai'i, LLC 2231 West Main St. Wailuku, Hawai'i 96793

> > Prepared by Hōkūao Pellegrino Cultural Consultant

EXHIBIT "3" -

June 2019

# Integrated Natural-Cultural Resource Preservation & Management Plan Waikapū Properties LLC & Partners – Waikapū Country Town Development

## PAPA KUHIKUHI - TABLE OF CONTENTS

## I. INTRODUCTION

1.1	Executive Summary	3
1.2	Project Background	4
	Waikapū I Ka Makani Kokololio Brief Overview	

## II. WAIKAPŪ WATERSHED

2.1 Waikapū Watershed Overview	10
2.2 Mauna Kahālāwai Watershed Partnership Map	
2.3 Mauna Kahālāwai Watershed Partnership Map	
2.4 Priority Project 1	
2.5 Priority Project 2	

## III WAIKAPŪ SURFACE & GROUND WATER RESOURCES

3.1 Waikapü Stream & Ground Water Overview	16
3.2 Waikapü Stream & Ground Water Overview Schematic Map	17
3.3 Priority Project 1	18
3.4 Priority Project 2	
3.5 Priority Project 3	

## IV WAIKAPÜ LAND & CULTURAL RESOURCES

4.1	Waikapū Land & Cultural Resource Overview	22
4.2	Priority Project 1	29
	Priority Project 2	
	Priority Project 3	
	Priority Project 4	

#### V. PLAN SUMMARY

5.1 Final Summary	35
-------------------	----

## 



#### 1.1 HO'ULU'ULU MANA'O KO'IKO'I - EXECUTIVE SUMMARY

As the largest land owner of agricultural, conservation, rural and urban zoned land in the ahupua'a of Waikapū, Waikapū Properties, LLC & Wai'ale 905 Partners, LLC are committed to responsible land stewardship and the protection of cultural and natural resources. It was consistently recognized throughout the Waikapū Country Town (WCT) 2016 Environmental Impact Statement (EIS) along with the 2014 Cultural Impact Assessment (CIA) and 2016 Ka Pa'akai Analysis, that the ahupua'a of Waikapū has an extensive pre and post-western contact cultural history in addition to vast natural and cultural resources. Waikapū Properties, LLC & Wai'ale 905 Partners, LLC acknowledge their obligation to preserving and managing these cultural assets as well as the need to formalize collaborations with key stakeholders such as Native Hawaiian lineal and cultural descendants of Waikapū, Waikapū community members, environmental-based stewardship organizations and educational institutions.

Waikapū Properties, LLC & Wai'ale 905 Partners, LLC play a critical role in the carling for and protection of natural resources and cultural landscapes within their land asset portfolio, both within and adjacent to the WCT development project. These lands are an important part of the overall cultural identity and future well-being of the ahupua'a of Waikapū. Therefore, developers requested that an Integrated Natural-Cultural Preservation and Management Plan for the Waikapū Country Town Project be completed and to be used as a framework for protecting, enhancing and stewarding the natural and cultural resources in Waikapū.

The Cultural Impact Assessment and Ka Pa'akai Analysis were comprehensive documents that identified all of the historical, natural and cultural resources of Waikapū within the greater context of the moku of Wailuku, also known as Pū'ali Komohana and Nā Wai 'Ehā. This plan developed an expanded approach in addressing key conditions set forth by the LUC (Land Use Commission) as well as concerns that were brought forth throughout the planning, entitlement and community outreach process. Engagement with key stakeholders greatly assisted in providing clear strategies and implementation measures that align with sustainable stewardship practices throughout the Waikapū ahupua'a, while putting forth priority projects that enhance the natural and cultural resources of Waikapū and mitigate any adverse impacts.

The Integrated Natural-Cultural Resource Preservation and Management Plan is strongly tied to and in alignment with the 'olelo no'eau or Hawaiian proverb; 'O ku'u 'aina ku'u kulaiwi – My land is my homeland. I have a responsibility to love and care for the land and those who came before to serve this place and its people. This innovative plan will be a leading example and model of sustainability, in addition to how communities both new and old, can collaboratively work together to protect and steward the natural and cultural resources within their ahupua'a. Lastly, this plan will be a living document that is incorporated throughout all phases of the Walkapu Country Town Development as a way to increase community engagement and 'aina-based stewardship.

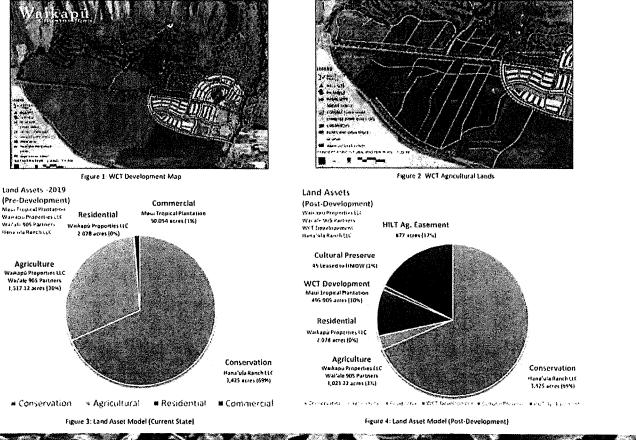
Three guiding principles have been established as a means to demonstrate a strong pilina (relationship) with each other and the ability to wili (intertwine) throughout the Integrated Natural-Cultural Resource Preservation and management plan. The guiding principles are defined below.

- I. Ho'okuluma: to be accustomed to or with; to develop an intimate relationship or understanding to 'āina.
- II. Ho'oulu: to protect; to preserve; to restore life back into; to increase productivity; to make thrive.
- III. Ho'okuleana: to bring under the care and protection of; to steward; to be responsible; to sustain.



## **1.2 PROJECT BACKGROUND**

Waikapú Country Town is a new mixed-use housing development being proposed by Waikapú Properties, LLC & Wai'ale 905 Partners, LLC. It will be situated on lands within and surrounding the Maui Tropical Plantation (MTP) and adjacent to the existing historic town of Waikapū. The development project will encompass approximately 500 acres of land and include rural lots, single family lots, cottage town houses. country town mix use, commercial, parks, open space, school and other permitted uses. 1,021 acres will remain in agriculture of which 877 acres will be protected in perpetuity under an agricultural conservation easement with the Hawaiian Islands Land Trust. In addition to protecting important agricultural lands, is the establishment of a 50 acre cultural preserve which will protect highly sensitive pre-western contact kuleana parcels and the Waikapū Stream. There were over 50 Kuleana Land Commission Awards (LCA) and Government Grants awarded to Native Hawaiians during the Great Mähele (1848), prior to any plantation and commercial uses of the proposed project area. Around 36 of these kuleana parcels were compromised during the plantation era, however, many are still intact as they were prior to western contact. Thus, it was imperative to protect these culturally sensitive lands in perpetuity by placing them in a cultural preserve to be managed in the future by a Waikapū-based community organization with a robust management and stewardship plan. Majority of the Waikapū watershed, located in both the Hana'ula and Kapilau Mountain Range, is owned by Hana'ula Ranch, LLC, which is co-owned by a partner of Waikapū Properties, LLC. Although the Waikapū Country Town development is not within the 3,425 conservation parcel, the nearest subdivision is ¾ of a mile away from the conservation boundary. Due to the sensitive nature and rarity of Waikapū's native flora and fauna, as well as invasive species control, it is important to include protective measures and management strategies to have in place for Hana'ula Ranch, LLC as part of the Integrated Natural-Cultural Resource Preservation & Management Plan.



# Integrated Natural-Cultural Resource Preservation & Management Plan Waikapű Properties LLC & Partners – Waikapů Country Town Development

## 1.3 WAIKAPŪ I KA MAKANI KOKOLOLIO - A BRIEF HISTORICAL OVERVIEW OF WAIKAPŪ

Waikapū is the first ahupua'a (land division) in the greater moku (district) of Wailuku or Pú'ali Komohana, poetically known as Nā Wai 'Ehā. Hana'ula and Kapilau are the mountain ranges in Waikapū, both of which are part of the overall West Maui Mountains, or today known as Mauna Kahālāwai. The traditional palena 'āina (boundaries) of Waikapū encompass 15,684 acres from mauka to makai (mountain to the sea). Commencing north of Waikapū Stream along the ridges of Kapilau, the boundary line descends at Kalapaoka'ilio Ridge to Põhāko'i, a known hoana (grinding stone) near the intersection of Ku'ikahi and Honoapi'ilani. It subsequently moves east to Ka'opala, located adjacent to the Central Maui Base Yard. From there, it follows south along Mokulele Highway to a point called Kiheipüko'a close to the Sugar Beach Condominiums. The boundary follows a westward




Figure 5: Waikapü Cultural Landscape Map - Hőküap Pellegrino (2015)

approach along the coast of Mā'alaea Bay and loko wai (wetlands) of Keālia to Kapoli, a spring once existing next to Buzz's Wharf Restaurant and in the 'ili (subdivision) of Mā'alaea. From Kapoli, the line veers northwards along Honoapi'ilani Highway to once prominent cinder cone and transit point, called Pu'uhele. The Waikapū boundary points culminate westward from Pu'uhele along a line of four additional storied cinder cones in the Hana'ula mountain range named Pu'uhona, Pu'ulū'au, Pu'umoe and Pu'uanu.

Waikapū is known as the "waters of the conch", a legendary and storied ahupua'a deeply connected to both its natural resources and cultural landscapes. The meaning and significance of its name derives from the mo'olelo (story) about Puapualenalena, a mischievous and magical dog who stole a pū (conch shell) from a guarded cave in the valley of Waikapū.

The landscape of Waikapū i ka makani Kokololio (Waikapū of the gusty wind) is highly diverse and includes extensive natural, cultural and water resources. The coastal region and nearshore fisheries at Mā'alaea Bay was once an expansive resource that greatly assisted in sustaining Hawaiians living throughout the Waikapū ahupua'a. The wetlands and ancient inland fishpond of Kéalia provided a habitat for native aquatic species, also another important food source. However, Keālia was truly known for their moʻo 🛛 Figure 6: Kapilau & Hana'ula Mountain Ranges, Waikapu - Hokuao Pellegrino (2017)



paka'ai or salt ponds in which Hawaiians produced some of the highest grades of pa'akai (salt) on Maui.

Included in Waikapū, was a large portion of Kama'oma'o or the central isthmus and plains. There, existed a diverse native shrub land along with a portion of the Nā Wai 'Ehā pu'u one or sand dune system. Interred in the sand dunes were iwi kūpuna (bones of ancestors) of former residents of Waikapū, the greater Nā Wai 'Ehā and possibly those who had fallen in the many infamous battles that took place there, both of ali'i and maka'āinana class. Mauka or inland of the dunes were deep interior valleys, gulches and alluvial planes, which were of great importance to mahi'ai or farmers who cultivated both wetland and dryland



# Integrated Natural-Cultural Resource Preservation & Management Plan Waikapū Properties LLC & Partners – Waikapū Country Town Development

Polynesian introduced food crops (i.e. kalo - taro, 'uala – sweet potato, mai'a - banana, 'ulu - breadfruit, kō - sugarcane, niu - coconut, wauke – paper mulberry, pū hala – pandanus).

The Waikapū Stream was and continues to be one of the most important features and an invaluable cultural resources of the Waikapū ahupua'a. A kupuna (elder) of Waikapū, the late Mr. Solomon Viela, shared stories about a valley and tributary called Kalena which feeds into the main Waikapū Stream. This valley and water source can be found on documents and maps dating back as early as 1888. Mr. Viela talked about his childhood days in the 1930s and 40s and how he spent time in the area known as Kalena, a storied place very dear to him. Thousands of years ago and prior to the arrival of Polynesians in Hawai'i, Waikapū Stream veered north and flowed into Kahului Bay. This flow created a narrow break in the coral reef, allowing modern day ships to naturally and safely enter into the



Figure 7: Waikapû Stream - Hôkûao Pellegrino (2016)

bay. For at least the last two thousand years, Waikapū Stream flows south through Kama'oma'o and into the loko wai of Keālia. This mauka to makai flow enabled Keālia to become the largest wetland on Maui. Being that it was a perennial stream, native aquatic species such as 'o'opu, 'opae and possibly hīhīwai were once commonly found. When Keālia becomes full of water, the estuary of Palalau will naturally open and water from the pond exits into Mā'aiaea Bay.

The watershed of Waikapū sustained a biodiverse dryland, mesic and wet forest. The abundance of endemic and indigenous plants allowed for rain to be captured and maintained within the Waikapū Stream. Forests included an abundance of native birds, insects, snails and mammal species. Hawaiians utilized native plants for a multitude of traditional purposes. Some examples of plants used were; olonā, a wet forest plant used for making cordage; ko'oko'olau and māmaki, used for lā'au lapa'au (herbal medicine) and wiliwili, used for recreational activities such as surfing.

Located along the Hana'ula mountain range and immediately below the dry gulches of 'Oawakilikā, Pale'a'ahu and Ka'onohua, a prominent Hawaiian settlement and agricultural complex was found during the development of the King Kamehameha and Kahili Golf Courses in the early 1990s. Archaeologists who studied the area documented over 100 sites that included burials, temporary and permanent shelters, heiau and stone wall enclosures and features related to a once extensive dryland agricultural field system. No other dryland agricultural sites of this magnitude have been discovered in any other ahupua'a in Nā Wai 'Ehā. Carbon dates conclude that this area was settled and utilized by Hawaiians around the 12<sup>th</sup> century or 1100 AD and probably predate any development of intensive wetland agricultural systems commonly found throughout the Waikapū Valley.



Figure 8: Koʻokoʻolau in Walkapū Valley - Höküao Pellegring




Figure 9: Kamehameha Golf Course - Hókűaao Pollegrino

60



# Integrated Natural-Cultural Resource Preservation & Management Plan Waikapū Properties LLC & Partners – Waikapū Country Town Development

The Great Mähele of 1848 was a process that paved the way for lands in Hawai'i to be divided, claimed and privately owned by both Hawaiians and foreigners for the first time ever. Lands that were being cultivated by hoa'āina or Hawaiian tenants were called kuleana lands. There were over 100 kuleana lands in Waikapū, located around the coastal region of Mā'alaea and Keālia as well as the current Waikapū historic town, stream and valley. Those large tracts of lands unclaimed lands were retained by the Hawaiian Kingdom under the Board of Education. Waikapū consisted of over 30 'ili (traditional subdivisions). Awarded kuleana lands included claims for traditional lo'i kalo and māla (wetland and dryland systems), 'auwai (irrigation ditches), heiau (religious structures), hale (house lots), pūnāwai (springs), ko'a (fishing shrines), mo'o pa'akai (salt ponds), loko wai (inland fish ponds), alanui (trails). ana (caves), pu'e one (sand dunes), and lua kupapa'u (burial sites), holoholona (pens for raising animals), lawai'a (fisheries), lua kupapa'u (burial sites / graves). Something quite unique to Walkapū were the numerous claims of lo'i pa'ahao (prison taro patches), lo'i Po'alima (Friday taro patches) and lo'i aupuni (government taro patches). Mähele maps and documents specify that over 1,400 lo'i kalo on around 1,000 acres were awarded. The method of wetland kalo cultivation contributed to the greater agricultural system of Nā Wai 'Ehā, making it the largest contiguous kalo growing region Hawai'i.



Figure 10: Part of 1894 Map of Waikapū - Hökůao Pellegrino



Figure 11: Walkapú fo'r kalo - Hókúao Pellegrino

Waikapū along with the other three ahupua'a in Nā Wai 'Ehā, were colonized very early on by westerners. Foreign interests in the land tenure and the water resources of Waikapū grew rapidly, especially knowing that traditional ditch systems were able to convey the water needed for early development of an industry that would forever change the landscape of Hawai'i. Though highly debated, it was thought that Waikapū was home to one of the earliest sugar plantations and processing mills in the islands, established by an Italian named Antone Catalina, around the year 1823 who made molasses. Catalina was also known as the first person to bring in cattle to Waikapū. Soon to follow, was the formation of the Waikapū Sugar

Plantation Co. in 1862 by James Louzada and brother-In-law Henry Cornwell. A large processing mill was built on the 'ili of Wahineomă'ili as seen in the picure above. In 1890, Waikapū Sugar Co. was consolidated under Wailuku Sugar Co. There were four main plantation camps in Waikapū associated with Wailuku Sugar Co.; Kimura, Pu'uhele, Hayashi and Waikapū Camp. Vast acres of sugar cane fields along with a mill, camps ad plantation infrastructure dominated a former cultural landscape once filled with verdant lo'i kalo, native forests, Hawaiian thatched hale and a beautiful stream flowing through it all.





Figure 12: Walkapü Sugar Plantation, circa 1884 - Maui Historical Society



# Integrated Natural-Cultural Resource Preservation & Management Plan Walkapū Properties LLC & Partners – Walkapū Country Town Development

Waikapū drastically changed during the plantation era, becoming a diverse and bustling little town both under the rule of the Hawaiian Kingdom and Territory of the Unites States. At the top of West Waiko Road was the former Cornwell Estate who were associated with the Waikapū Sugar Co. Both King David Kalākaua would frequent the estate to rest and gamble at times during his visits to Maul. His sister, Queen Lydia Lili'uokalani also spent time at the Cornwell Estate during her circuit around the island. Many foreigner visited the estate, such as Mark Twain (Samuel Clemens) who wrote about his love for the quaint village lifestyle and Maui. Lined up along the main road (now Honoapi'ilani Highway) and on West Waiko Road were drygood, grocery and liquor stores, Sakamoto and Ah Fat Store being one of the most well-known of them all. Throughout the town, there were three different congregational churches; Waikapü Protestant Church (Old Government Road), Waikapü Mormon Church (West Waiko Road) and St. Joseph Catholic Church (Honoapi'ilani Highway). For recreation, there was an open air theatre that played mainly Japanese films and a famous horse race track where the current Waikapū Gardens subdivision is located. Adjacent to the Waikapú Protestant Church was Waikapu Elementary School, later to be consolidated with Wailuku Elementary School. In the coastal region of Walkapū near the fishing village of Mā'alaea, the very





first commercial airport on Maui was built in 1929, named Mā'alaea Airport. Amelia Earhart landed there in the early 1930s prior to the airport being closed in 1938 due to high winds, close proximity to the West Maui Mountains and Inadequate runway space for larger planes. During World War II, there was a major training facility in the Keālia-Mā'alaea region, as well as military facilities that included an infirmary and barracks in the main part of town. Beginning in the early 1900s, the Rogers family raised cattle, pigs, chickens and established a butchery while the Vida family who are descendants of the Shaw and Cockett genealogy, were known for their perpetuation of a very important cultural practice of raising pigs and preparation of kālua pig.

A once dominant native landscape and sustainable Hawaiian community in Waikapū almost seems nonexistent. Many important cultural sites are long gone while those remaining are challenged to survive by the influx of both environmental and human impacts. A few examples of sites that have been and continue to be impacted over the course of the last 200 years are provided below.

- Kapoli Spring in Mā'alaea has dried up and was built over by harbor development and infrastructure.
- Pu'uhele has been completely excavated and used as a dump for commercial construction waste.
- 75% of all lo'i kalo ag systems on kuleana lands have been plowed under for sugar cane cultivation and now built on with housing subdivisions.
- Pu'e one sand, both of which were geologically and culturally valued have since been flattened, developed on and hundreds of iwi kupuna (burials) have been disturbed.
- Keălia wetlands are being encroached upon by an eroding shoreline and disturbed by a major highway.
- Waikapū Stream, although connecting to Keālia and the ocean, still has over 25% of its stream flow diverted away from the watershed for off-stream usage.
- Native dryland, mesic and wet forest plants, mammal, bird and insect species in Waikapū have either gone extinct or are a rarity due to the spread of invasive species and feral ungulates.



Integrated Natural-Cultural Resource Preservation & Management Plan Waikapū Properties LLC & Partners – Waikapū Country Town Development

Although drastic changes and impacts in the ahupua'a of Waikapū have occurred, consorted efforts are being made to connect both new and old residents to the remaining cultural and natural history and resources, while restoring a strong sense of place and identity amongst them. Remnant kuleana lands and 'auwai are now considered cultural kīpuka (oasis) in the midst of residential neighborhoods. Many are being restored to their original state allowing for traditional food crops such as kalo and 'ulu to flourish once again and become the staples that they once were. Watershed protection and stewardship is a major priority being facilitated by multiple Maui-based



Figure 15: Waikapú 'Auwal Restoration - Höküao Pellogrino (2004)

environmental organizations who work to ensure that native habitats are protected and can thrive again. Waikapū Stream which truly is the center piece of Waikapū, has a lot of positive attention. A lot of effort is being made by the community and community organizations to protect its health, mauka to makai connectivity, native habitat and traditional and customary access and use. Waikapū is growing into a more diverse and active community faster than it ever has, yet the people of this place are making every attempt to bridge the richness of the Hawaiian and plantation history and lifestyle together for future generations who will call this ahupua'a home. One thing remains strong and everlasting, the makani kokololio (gusty wind) which has seen the changes throughout the times. It is a fine example of the resiliency that is currently demonstrated by those who are kupa o ka 'āina – natives of this land.





Figure 16: Waikapú Village, circa 1884 - Bishop Museum Archives



#### 2.1 'ÄINA KUMU WAI O WAIKAPŪ - WAIKAPŪ WATERSHED

The upper Waikapu watershed falls within the mountain range of Hana'ula (4,616 ft.) and Kapilau (4,426 ft.). It is 1 of 10 watersheds and is approximately 7,900 acres or 16% of the overall Mauna Kahālāwai Watershed, totaling 50,000 acres. The annual rainfall ranges between 10" along the southern flank of Hana'ula to around 75" at the intersection of Hana'ula and Kapilau in the Waikapū Valley. Rain accounts for providing 3-4 MGD (million gallons per day) into the Waikapū Stream, a perennial stream that culminates at the Keälia wetlands. The sustainable yield for ground water in the Waikapū aquifer is 3 MGD. There are five dry gulches along the Hana'ula Mountain Range (Kapiliiki, 'Oawakilika, Pale'a'ahu, Ka'onohua, Põhākea) and one in the center of Kapilau



(Kalapaoka'īlio), all of which flow intermittently during heavy rainfall events. The watershed has a mixture of montane and lowland wet forest, mesic forest, dry forest and shrubland which includes an abundance of endemic and indigenous flora and fauna. Many of the plant, bird, insect and mammal species are either endangered, locally rare, species of concern or candidate for protection. The wet and mesic forests still have an abundance of 'õhi'a lehua (Metrosideros polymorpha), hala pepe (Pleomele auwahiensis), maile (Alyxia oliviformis) and olonā (Touchardia latifolia). The dryland forest still have outliers of koai'a (Acacia kogia), wiliwili (Erythring sandwicensis), koʻokoʻolau (Bidens spp.) and 'ākia (Wikstroemig oghuensis). Many of these plant species mentioned in addition to others, were utilized for various cultural purposes by Hawaiians living in the Waikapū ahupua'a. The biological value of the Waikapū watershed continues to be important to Hawaiians. Rare and endangered aviary species such as koa'e kea (Phaethon lepturus dorotheae) and nene (Branta sandvicensis) along with the 'ope'ape'a (Lasiurus cinereus semotus) an endangered hoary bat species can also be found amongst the watershed. Invasive species such as pigs and especially deer are real and actively threatening the lower Hana'ula and Kapilau forest zones.



Figure 18: Waikapů 'Õhi'a Lehua (2014)

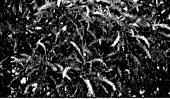






Figure 19: Waikapů Koar'a (2015)

Figure 21: Ko'oko'olau (2015)

The current land owners within the upper Waikapū Watershed are Wailuku Water Co., Hana'ula Ranch LLC, Donna and Allen Trust and the State of Hawai'i. Management of these lands is conducted by the Mauna Kahālāwai Watershed Partnership (MKWP) which oversees the entire West Maui Mountain Watersheds. MKWP conducts regular aerial and ground surveys of both native and invasive species, build and maintain strategic fences lines within critical sections of the watershed and eradicate invasive species. Currently, less than 50% of the entire Waikapū watershed is fenced for controlling feral ungulates. In addition to MKWP, is Hui Mālama o Waikapū, a community-based organization that has extensive knowledge of the entire upper and lower Waikapu watershed region. They currently lease and manage 5 acres from Waikapū Properties that is adjacent to the conservation district. The area includes rare dryland forest species that include koai'a and wiliwili. Since their establishment in 2011, they have created a dryland forest restoration, stewardship and cultural resource management program that engages with the Waikapū community and educational groups from across Maui.



# Integrated Natural-Cultural Resource Preservation & Management Plan Walkapu Properties LLC & Partners – Walkapu Country Town Development

## 2.2 MAUNA KAHĀLĀWAI WATERSHED FOREST ZONE AND SPECIES STATUS MAP

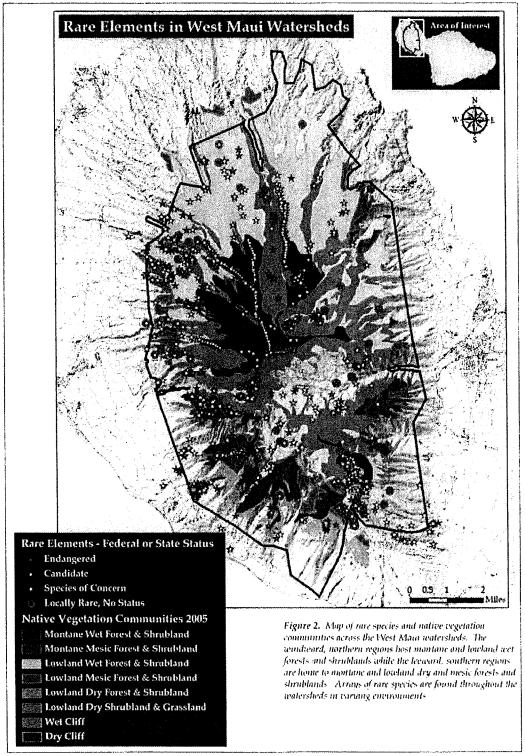


Figure 22: West Maui Mountains Watershed Forest Zone Map - Mauna Kaháláwai Watershed Partnership Management Plan (2013)



# Integrated Natural-Cultural Resource Preservation & Management Plan Waikapū Properties LLC & Partners – Waikapū Country Town Development

## 2.3 MAUNA KAHĀLĀWAI WATERSHED WATER SUPPLY DATA

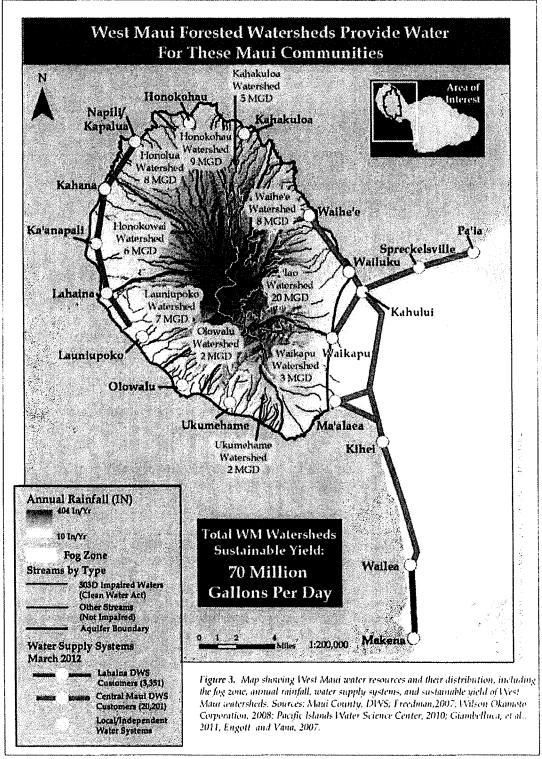


Figure 23: West Maui Mountain Water Source and Distribution Map - Mauna Kahâlâwai Watershed Partnership Management Plan (2013)



## 2.4 WAIKAPŪ WATERSHED MANAGEMENT PRIORITY PROJECT #1

Priority Project	5 Year Integrated Walkapū Watershed Management Plan							
Purpose	Due to the proximity of the WCT Development to the Waikapū Watershed (-¼ mi.) a management plan shall be developed to mitigate any risks and or impacts to that area. A watershed management plan specific to the Hana'ula Ranch, LLC (TMK 2-3-6-003-001) portion of the Waikapū watershed, which encompasses 3,425 acres will be developed. The integrated plan shall be supplementary to that of the overall Mauna Kahālāwai Watershed Partnership Management Plan and further hone in on particular management and stewardship strategies for the Waikapū watershed.							
Overview	The integrated management plan will be developed and include but not limited to the following: (A) Comprehensive analysis and forest profiles of the Waikapũ Watershed. (B) Overview of current MKWP management projects and initiatives. (C) Integrated management and community-based stewardship approaches. (D) Invasive species contro and eradication. (E) Educational outreach initiatives and community engagement. (F) Analysis of short and long term forest investments, internal and external revenue generating income, budget overview. Due to the expertise required and keen knowledge of the area and expertise required to develop such as robust plan, it is being proposed that Keah Bustamente of Hui Mālama o Waikapū will develop this plan. Keahi will work ciosely with Mauna Kahālāwai Watershed Partnership to ensure that both plans integrate and complement one another.							
Site Map	Waikapū Watershed Boundary Map - 7,900 acres total Also between the second seco							
	- 4 land owners Hana'ula RancfittC Port. (2) 3-6-003-001 3,425 acres Ting Family Trust Port. (2) 3-6-001-015 325 acres							



Кеу	Hui Mālama o Waikapū, Mauna Kahālāwai Watershed Partnership, Hana'ula Ranch, LLC,
Stakeholders	Waikapū Properties, LLC, Wai'ale 905 Partners, LLC
Project	Waikapū Properties, LLC
Owner	
Project	Waikapū Properties, LLC, Hana'ula Ranch, LLC in partnership with Hui Mālama o Waikapū &
Manager	Mauna Kahālāwai Watershed Partnership
Timeline	Project planning, stakeholder engagement, plan development and will commence in 2020 and be completed by the end of 2021. Implementation of the 5 year plan will be initiated in 2022 and conclude in 2027. The timeline may be modified to coincide with the creation of the new Mauna Kahālāwai Watershed Management plan. In 2027, all stakeholders will produce a Final Plan Summary and recommendations for any and all future plans.
Management	Mauna Kahālāwai Watershed Partnership and Hui Mālama o Waikapū will work in collaboration on the implementation and management of the plan in concert with land owners Waikapū Properties LLC and Hana'ula Ranch, LLC.
Outcomes	The development and implementation of a comprehensive management plan will ensure the sustainability of both ground and surface water sources in Waikapū via invasive species eradication-control and the protection, restoration and stewardship of the Waikapū Watershed.
Cost Analysis & Budget Overview	\$12,500 is being proposed to be allocated for the development of the integrated Waikapū Watershed Management Plan.



## 2.5 WAIKAPŪ WATERSHED MANAGEMENT PRIORITY PROJECT #2

Priority	Mauna Kahālāwai Watershed Partnership Perpetual Fund
Project	
Purpose	To establish a perpetual revenue stream for the Mauna Kahālāwai Watershed Partnership by earmarked for specific Waikapū watershed projects and initiatives in alignment with the Integrated Waikapū Watershed Management Plan.
Overview	The Waikapū Country Town Development along with agricultural sites are located in close proximity to the Waikapū watershed. In addition to location, the mix-use development will draw heavily on ground water resources from the Waikapū aquifer. The use of this resource whether it be from ground or surface water sources is solely based on the proper management of the Waikapū and overall Mauna Kahālāwai watershed. Therefore, it is vital to support key watershed management stakeholders in the work that they do. It is being proposed Waikapū Country Town Development require a certain percentage of the monthly homeowner's association fees within the Waikapū Country Town development project go towards supporting the Mauna Kahālāwai Watershed Partnership <u>www.westmauiwatershed.org</u> Funds allocated will be earmarked for stewardship projects in the Waikapū Watershed focused on native flora and fauna species protection, invasive species plant, disease and feral ungulate eradication and control, boundary fences and other key components laid out in the future Waikapū Watershed Management Plan. Community education outreach, engagement and stewardship opportunities will be initiated through collaborative efforts between Mauna Kahālāwai Watershed Partnership and Hui Mālama o Waikapū.
Site Map	Hana'ula Ranch, LLC portion of the Waikapu Watershed (See Figure 24 on Page 13)
Stakeholders	Mauna Kahālāwai Watershed Partnership, Waikapū Country Town Development, Hui Mālama o Waikapū, Hana'ula Ranch, LLC, Waikapū Properties, LLC, Wai'ale 905 Partners, LLC
Project	Waikapū Country Town Development: Waikapū Properties, LLC & Wai'ale 905 Partners, LLC
Owner	
Project Manager	Waikapū Country Town Homeowners Association (or other future named entity associated with WCT development).
Timeline	Implementation of the perpetual fund will commence when a homeowners association is established and generating revenue from WCT residents and businesses.
Management	Mauna Kahālāwai Watershed Partnership will work in collaboration with the future homeowners association
Outcomes	Waikapū Country Town homeowners and business will develop a strong sense of place and connection to the water resources and Waikapū watershed which they draw upon and utilize daily. They will have an important role and responsibility as being good stewards of water resources by investing in the management of the Waikapū watershed in perpetuity. Waikapū Properties, LLC and Partners would be paving a new pathway and holistic approach to ahupua'a sustainability.
Cost Analysis	The percentage of monthly and annual revenue for the perpetual fund will be determined
& Budget	at a later time amongst stakeholders.
Overview	



### **3.1 WAIKAPŪ STREAM OVERVIEW**

Walkapu Stream is one of the longest perennial streams in the Mauna Kahālāwai or West Maui Mountains watersheds, spanning over 9 miles. The main course of the stream commences in the interior valley of Waikapü at the intersection of the Kapilau and Hana'ula Mountain Range. The stream flows outwards through the current town and central plains of Kama'oma'o and culminates into Keälia, Maui's largest wetland and ancient inland fishpond. When Kealia becomes saturated, a mixture of fresh and brackish water will exit into Mā'alaea Bay via the Palalau estuary. At the 1,060 ft. elevation, there is a tributary called Kalena which



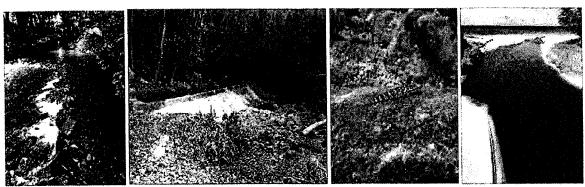
Figure 25: Kalena Tributary - Hókúao Pellegrino (2015)

has an average flow between 0.5 - 1 MGD. It directly feeds into the main part of the Waikapu Stream. The median stream flow or Q90 of the Waikapū Stream which includes all tributaries is 3-4 MGD. The Waikapū Stream is the first of the four great streams known as Nā Wai 'Ehā and provides habitat to an array of native aquatic species such as 'o'opu, 'opae and hihiwai. Native Hawailans residents of Waikapu prior to the arrival of westerners, predominantly utilized the Waikapū Stream as a source of drinking water, bathing and for irrigating 1,000 surveyed acres of lo'i kalo cultivated on kuleana lands. Four known and well documented ancient 'auwai systems were developed by Hawaiians iin Waikapü; 3 on the north side

of the stream (Palolo and 2 unnamed 'auwai) and 1 unnamed on the south side. During the sugar plantation era in Waikapū (1862-2016), the Waikapū Sugar Co. (1862-1890) whom was eventually acquired by Wailuku Sugar Co. (1862-1988), diverted most if not all of the Waikapū Stream via 4 major diversions (South Waikapū Intake, Everett Ditch Intake, Waihe'e Ditch Intake and Reservoir 6 Intake). On October 13, 2014, the State Commission on Water Resource Management set instream flow standards for Waikapū Stream and Wailuku River. Wailuku Water Co. which evolved from Wailuku Sugar Co. and Wailuku Agribusiness Co., was ordered to restore 2.9 MGD into the Waikapu Stream. Since the partial restoration of stream flow in 2014, native aquatic species such as 'o'opu nākea (awaous guamensis), 'õpae kala 'ole (Atyoida bisculcata) and hihiwai (Eneritina granosa) have been observed and documented in the upper reaches of the stream and āholehole (Kuhlia sandvicensis) in the wetlands and estuary at Keālia.



Figure 26: Keália Wetlands - Hókúáo Pellegrino (2017)



ure 27: N. Kuleana 'Auwai (2019)

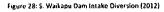
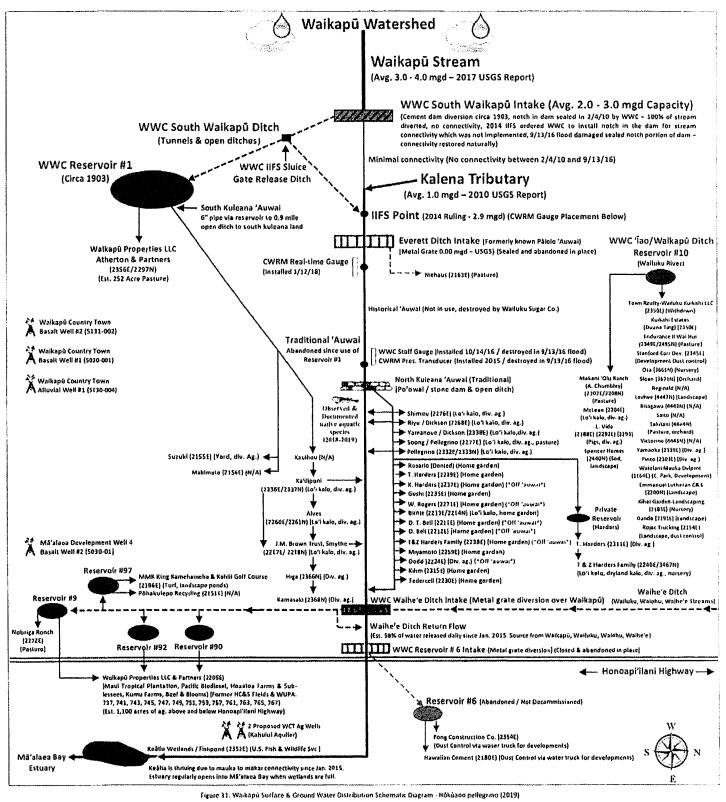


Figure 29: 'O'opu - Warkapü Stream (2018) - Figure 30: Palalau Estuary, Keália (2016)



### 3.2 WAIKAPŪ SURFACE & GROUND WATER DISTRIBUTION SCHEMATIC DIAGRAM - HŌKŪAO PELLEGRINO (2019)



## 3.3 WAIKAPŪ STREAM PRIORITY PROJECT #1


Priority Project	Interim Instream Flow Standards & State Water Use Permit Compliance
Purpose	To ensure that Waikapū Stream flow connects mauka to makai, native aquatic species and habit thrive, and that appurtenant rights will be protected for traditional and customary practices of Native Hawaiian kuleana lo'i kalo farmers.
Overview	The current IIFS of the Walkapū Stream is 2.9 MGD. Walluku Water Co. manages the plantation era diversions and water distribution system on lands owned by Walkapū Properties LLC and Hana'ula Ranch LLC via an easement agreement. Although Walkapū Properties LLC and Hana'ula Ranch LLC do not actively manage the system, they have a responsibility as land owners and stewards of Walkapū to ensure the IIFS is in compliance. The current IIFS agreement recognizes the following compliance requirements: (A) Notch in the South Walkapū Dam Intake Diversion (1,160 ft.) to ensure stream connectivity for successful native aquatic habitat upstream migration. (B) To return enough flow via South Walkapū Ditch sluice gate (1,070 ft.) into Walkapū Stream needed to meet the 2.9 MGD IIFS Immediately below (915 ft). (C) Consistent monitoring by all involved parties in conjunction with CWRM who has installed a real-time gauge at the IIFS point (915 ft.) to measure stream flow in the Walkapū Stream. <u>http:///ol.mccompter.or/sourc/erg/ord/in/point/disda/30100/21401130/25</u> . Walkapū Properties has submitted the following SWUPA's in 2009; 2206, 2356, 2297N and 3472N. in 2016, a proposed agreement was made between Hul o Nā Wai ' Ehā and Walkapū Diversion Intake, Ditch and Reservoir #1. At that time, 100,169 GPD was being used by all 4 users (Kumu Farms, Hoaaloha Farms, Makani 'Olu Ranch and Beef and Blooms. The proposed agreement stated that by 2018-2019, Kumu Farms and Hoaaloha Farms would move their farming operations below the Waike'e Ditch system which would allow them to use the Waike'e Ditch for ag irrigation. Both Kumu Farms and Hoaaloha Farms have relocated and the remaining agricultural lands are being solely used for cattle grazing by Makani 'Olu Ranch and Beef & Blooms on a total of 252 acres. The approved water allocation for cattle is 250 GPD/Acre which equates to around 63,000 GPD as their current use. Key stakeholders such as Hui o Nā Wai 'Ehā and Waikapū Stream as was agreed upon in the proposed settlement between the two par
Site Map	Waikapū Ahupua'a Water Distribution Schematic Diagram (See Figure 31 on Page 17)
Stakeholders	Hui o Nā Wai 'Ehā, Waikapū Properties, LLC and Hana'ula Ranch, LLC, Wailuku Water Co., State Commission on Water Resource Management
Owner	Waikapū Properties, LLC, Wai'ale 905 Partners, LLC and Hana'ula Ranch, LLC
Manager	Waikapū Properties, LLC, Wai'ale 905 Partners, LLC and Hana'ula Ranch, LLC
Timeline	On-going via monitoring and compliance checks.
Outcomes	The Waikapū Stream, Native Hawaiian kuleana land owners, community and key stakeholders benefit by having natural and healthy stream flowing through the ahupua'a. Other benefits include Hui o Nā Wai 'Ehā's six in-stream core values. www.huionawaieha.org
Cost Analysis & Budget	N/A
Overview	



## 3.4 WAIKAPŪ STREAM PRIORITY PROJECT #2

Priority	South Walkapū Kuleana 'Auwai Restoration
Project	
Purpose	To support south kuleana land owners and lo'i kalo farmers in becoming independent of plantation era water distribution systems and allowing access to restore and manage the traditional south Waikapū kuleana 'auwai irrigation system that historically fed those particular kuleana lands. Eliminating plantation ditch system dependence by the south kuleana lo'i kalo farmers is critical to the health and success of their crops, especially that of lo'i kalo. The current South Waikapū Diversion Intake that feeds Reservoir #1 as well as the ditch that flows 0.9 miles to the first set of kuleana lands, has extremely detrimental impacts. Impacts include continuous leaks, soil erosion and plantation era byproducts that enter into the Waikapū Stream during blockages and large rain events. Due to the length of time that water sits in Reservoir #1 as well as the heating up of water along the 0.9 mile plantation ditch course, crops especially that of lo'i kalo succumb to rot and diseases. The spread of invasive species such as razor clams and plants has also been a major problem and lastly the inability to self-manage and control the system is extremely challenging. South kuleana lo'i kalo farmers want to restore the traditional access for their kuleana 'auwai. If successful, Waikapū would be the first ahupua'a in Nā Wai 'Ehā in over 150 years to have access to and usage of traditional 'auwai irrigation systems that are completely independent from former Wailuku Sugar Co. / Wailuku Water Co. plantation irrigation systems for lo'i kalo cultivation.
Overview	Hui o Nă Wai 'Ehă in partnership with key south Waikapū kuleana kalo farmers and families, would work in conjunction with landowners who have ownership of the portion of 'auwai that will be restored; Waikapū Properties, LLC and Makani 'Olu Ranch. This would include meetings with key stakeholders, scheduled site visits and the development of long term strategies for safe and secure access and regular maintenance. Hui o Nā Wai 'Ehā will work directly with the State Water Commission staff on any required permits needed in restoring the actual po'o wai or traditional dam. When proper planning, access agreements and documents and the development of a comprehensive plan of action by land owners has been agreed upon, managed restoration work will commence. Restoration efforts will take place by key stakeholder groups and experts in this field of work. Hand tools such as shoveis, picks, and chainsaws will be the only form of equipment used. Due to the complexity of the area and sensitivity of the landscape, no heavy equipment will be allowed. The restoration project area is about 0.19 miles or 1,025 ft. long. Upon completion, key stakeholders will work with Waikapū Properties LLC and Wailuku Water Co. to minimize or eliminate flow from Reservoir #1 into plantation ditch/'auwai.
Stakeholders	Hui o Nā Wai 'Ehā, South Waikapū Kuleana Land Owners & Lo'i Kalo Farmers, Makani 'Olu Ranch and Waikapū Properties, LLC, Wai'ale 905 Partners, LLC
Project	Waikapũ Properties, LLC, Wailuku Water Co.
Owner	
Project	Waikapū Properties, LLC, Wailuku Water Co., Hui o Nā Wai 'Ehā
Manager	
Timeline	Project planning, access agreements and documentation, land entitlements to commence in 2020. Implementation and completion by the end of 2021.
Management	South Waikapū kuleana land owners and kalo Farmers via right of entry agreements







# 3.5 WAIKAPŨ STREAM PRIORITY PROJECT #3

Priority Project	Waihe'e Ditch Diversion Intake at Waikapū Stream Closure						
Purpose	To support mauka to makai connectivity throughout the entire Waikapū Stream course. To enhance the biological and cultural value and integrity of the Waikapū Stream.						
Overview	The Waihe'e Ditch Diversion Intake (500 ft.) is a 15 ft. metal grate diversion. It was built by Wailuku Sugar Co. over the Waikapū Stream and diverts a portion of the natural streamflow into the Waihe'e Ditch to be blended with Waihe'e, Walehu and Wailuku stream water for commercial and agricultural use, south of the ditch (i.e. Maui Tropical Plantation and agricultural users, Kahili and King Kamehameha Golf Course). Since the IIFS was implemented in 2016 for both Waikapū and Wailuku along with the closure of HC&S, diverted water into the intake from Waikapū Stream along with 50% of the ditch flow is being returned into Waikapū Stream 150 feet below via a throw-off ditch. Strong evidence has demonstrated over the last 3 years that the diverted stream flow from Walkapū Stream into the Waihe'e Ditch is not needed. Therefore the proposed project request s for Waikapū Properties LLC to work in concert with Wailuku Water Co. to formally close and relinquish its use of the diversion over Waikapū Stream. The current and projected demand for Waihe'e Ditch water south of Waikapū Stream is being met from water sourced directly from the Waihe'e ditch and without the need for Waikapū Stream water to be diverted. Hui o Nā Wai 'Ehā would like to work collaboratively with both parties and especially Waikapū Properties LLC as a leading example of what a good steward of the Waikapū Stream look like. Waikapū Properties LLC is the land owner of this parcel of land and Wailuku Water Co. has an easement for the Waihe'e Ditch Diversion and Ditch System. If permits are required from CWRM, Hui o Nā Wai 'Ehā can work with both parties to ensure that all laws and regulations are being adhered to.						
Site Map	Waikapū Ahupua'a Water Distribution Schematic Diagram on (See Figure 31 on Page 17						
Stakeholders	Hui o Nă Wai 'Ehă, Waikapū Properties, LLC, Wai'ale 905 Partners, LLC, Wailuku Water Co., State Commission on Water Resource Management.						
Owner	Waikapū Properties LLC and Wailuku Water Co.						
Management	Following the closure of the Waihe'e Ditch Diversion on Waikapū Stream, there will no longer be any need for further maintenance or management of the diversion other than that of the actual ditch system south of Waikapū Stream via the Waihe'e Ditch.						
Timeline	Hui o Nā Wai 'Ehā has requested for this project to be planned and implemented by the end of 2021.						
Outcomes	Enhancing the bio-cultural values and integrity of the Waikapū Stream. 90% of Waikapū Stream will be flowing mauka to makai. Ground water aquifer throughout the entire stretch of the Waikapū Stream, watershed. Native Ecosystem rehabilitation.						
Cost Analysis & Budget Overview	To be determined in planning and implementation stage.						



### 4.1 LAND AND CULTURAL RESOURCES OVERVIEW

The land tenure during the time of the Māhele of 1848 indicated that Waikapū was a thriving ahupua'a in which Hawaiians dominated the cultural landscape by cultivating an extensive system of lo'i kalo (wetland taro patches) in and around Waikapū Valley and Stream. The coastal region of Waikapū was utilized for fishing grounds and salt production from Keālia wetlands/fishpond to Mā'alaea Bay. Maps from the late 1800s, conclude that some 120+ Māhele claims and Government Grants were successfully awarded to Native Hawaiians and a few foreigners in Waikapū. The land mass of 'ili (subdivisions) in which lo'i kalo was cultivated, is estimated to be around 900 acres. Over 1,300 lo'i kalo were recorded in Land




Figure 35: Walkapù Lofi Kalo - Bishop Museum (1890)

Commission Award claims and dispersed throughout the 900 acres. In addition to Io'i kalo claims, were requests for kula (dryland cultivation), mo'o pa'akai (salt pans/grounds), wauke (paper mulberry used for making kapa), hala (pandanus used for making mats), potatoes, and hale (house lots for living).

The 503 acre footprint of the proposed Waikapū Country Town Development will be located in an area that was once a culturally rich landscape dominated by over 250 acres of fertile lands cultivated in lo'i kalo. These farmed kuleana lands were well documented during the time of the Great Māhele. 52 Land Commission Awards (LCA) and Government Grants comprised of 74 'āpana (parcels) were claimed between 1852 and 1855. The proposed development project is situated on more than half of these awarded lands. Of the 52 awards, 36 were compromised during the Waikapū/Wailuku Sugar Co. tenure. The remaining cultural properties are adjacent to the project and within the interior part of the Waikapū Valley, on lands owned by Waikapū Property LLC and Hana'ula Ranch LLC. A pedestrian survey with cultural, lineal descendants of Waikapū and members of Hui Mālama o Waikapū over the last 3 years have identified the remaining parcels and conclude that many if not all of them are in-tact and still possess

extensive cultural and archaeological sites. The cultural corridor of kuleana parcels are situated on about 50 acres and predominantly along the Waikapū Stream. The close proximity that these kuleana parcels are in relationship to the Waikapū Stream, clearly demonstrate that both 'āina (land) and wai (water) were valuable cultural resources for Hawaiians who once lived there. To understand the functionality of these parcels and the collaborative relationship native tenants had with each other can see in similar kuleana parcels actively being cultivated in lo'i kalo just below these abandoned but intact areas.



Figure 36: Waitapů Archaeological Sites în Cultural Preserve «Hôkůao Pellegrino (2018)

Article XII, section 7 of Hawai'i Constitution obligates the State of Hawai'i and its agencies, such as the LUC, "to protect the reasonable exercise of customarily and traditionally exercised rights of Native Hawaiians to the extent feasible when granting permission for reclassification of district boundaries." (Ka



*Pa'akai o Ka 'Ăina v Land Use Commission*, 94 Hawai'i 31, 7 P.3d 1068 [2000]. Under Article XII, section 7, the State shall protect all rights, customarily and traditionally exercised for subsistence, cultural and religious purposes and possessed by ahupua'a tenants who are descendants of Native Hawaiians who inhabited the Hawaiian Islands prior to 1778, subject to the right of the State to regulate such rights. In the context of land use permitting, these issues are commonly addressed when the LUC is asked to approve a petition for the reclassification of district boundaries, as such an action most often initiates activities that precede initial intensive development. In the September 11, 2000 Hawai'i Supreme Court landmark decision ((*Ka Pa'akai o Ka 'Ăina v Land Use Commission*), an analytical framework for addressing the preservation and protection of customary and traditional native practices specific to Hawaiian communities was created, The court decision established a three-part process relative to evaluating such potential impacts: first, to identify whether any valued cultural, historical, or natural resources are present; and identify the extent to which those resources and rights will be affected or impaired by the proposed action; and third, to specify the feasible action, if any, to be taken by the regulatory body to reasonably protect Native Hawaiian rights if they are found to exist.

In an effort to identify whether any valued cultural, historical, or natural resources are present within the proposed project area, and identify the extent to which any traditional and customary Native Hawaiian rights are, or have been, exercised (the first part of the analytical process); historical archival information was investigated, and prior and current cultural studies that included consultation and oral-historical interviews were reviewed. A summary of the 52 kuleana awarded parcels have been analyzed in detail on page 26.


An archaeological inventory survey (AIS) was conducted for the proposed Waikapū Country Town development by Archaeological Services Hawai'i LLC. The project area extends all the way to the southern edge of the Waikapū Stream, however the development will remain at least 100 ft. from the stream, such that the former cane access road which parallels the stream, as well as the steep to moderate slopes down to the stream's edge will not be encroached upon by development. This 100 ft. buffer zone was mandated in 1992 by the State Land Use District Boundary Review for Maui, Molokai, Lanai, Honolulu where a 100-ft corridor on both sides of Waikapū Stream was placed into a Conservation District (Office of State Planning: 31). Developing a cultural reserve or corridor is one such mitigation measure that has been proposed in the latter part of this study as a way to ensure protection of these cultural sites in perpetuity.

The AIS scope of work consisted of dividing the project area into five zones based primarily on the current TMK's (ASH 2013). From mauka to makai the zones are as follows: Parcel 3 Mauka, constitutes the mauka section of TMK 3-6-004:003; Parcel 3 Waena is the middle and remaining section of TMK 3-6-004:003; Parcel 7 is the current Maui Tropical Plantation landholdings 3-6-004:007 and Parcel 3 Makai is within TMK 3-6-002:003. The investigation was conducted to determine presence/absence, extent, and significance of historic properties within the proposed development area and to formulate future mitigation measures for these remains and the project area.

The Waikapū Stream has and continues to be a very important cultural resource for Native Hawaiian cultural practitioners and practices such as io'i kalo cultivation. The proposed project area includes a plantation era irrigation and traditional 'auwai system that provides water for South Waikapū kuleana io'i kalo farmers. An ancient 'auwai historicaily provided water for South Waikapū kuleana lo'i kalo farmers which commenced on Government Grant 1844 to Joseph Sylva, now currently part of the proposed project area. The use of the po'owai or intake portion of this 'auwai was discontinued when Wailuku Sugar Co. built the south Waikapū dam intake within the Waikapū Valley around the turn of the 20<sup>th</sup> century.



Currently, the south Waikapū dam and intake is owned by Wailuku Water Co. whom divert Waikapū Stream water about 2 miles into the Waikapū Valley, delivers water through their ditch system and into Reservoir #1 which is on the developer's proposed projects land. From Reservoir #1, a portion of water is released via a pvc pipe into a smaller open ditch and connects with the remaining portion of the ancient 'auwai that delivers water to the south kuleana lo'i kalo farmers. As of December 2018, 6 south kuleana land owners have been identified as utilizing this ditch commonly called south Waikapū kuleana 'auwai for kalo cultivation: (TMK 3-6-005:019, TMK 3-6-006:027, TMK 3-6-006:025, TMK 3-6-006:029, TMK 3-6-006:003, TMK 3-



6-006:013). There are numerous other south kuleana lands that are privately owned and consist of former lo'i kalo terraces, however are not in use. Lineal descendants of these lands through the State Water Use Permit process have expressed interest in utilizing or returning to their ancestral lands to restore and farm lo'i kalo. These lands are identified as (TMK 3-6-005:014, TMK 3-6-005:067, TMK 3-6-005:001, TMK 3-6-006:017, TMK 3-6-006:032, TMK 3-6-006:033, TMK 3-6-006:001, TMK 3-6-005068, TMK 3-6-007:010).

To ensure that current and future Native Hawaiian practices associated with access to kuleana water for lo'i kalo cultivation are protected, the following information has been provided by existing south kuleana lo'i kalo farmers. They expressed that the irrigation system which provides water to their lands via the plantation ditch found within the proposed project area, is inefficient and causes limitations. The limitations include lack of and consistent water for lo'i kalo cultivation as well as warm water that comes from Reservoir #1 rather than straight from the stream as it historically did. They have shared that the water entering the ditch comes from a reservoir which causes some warming of the water rather than fresh stream water directly from the Waikapū Stream. Although the amount of water released via a pvc pipe may be sufficient, the estimated 1 mile long open ditch has numerous leaks and along with absorption into the ground along the ironwood trees. When the water finally enters the ancient 'auwai system near the kuleana lands, it has been said that the amount is minimal and does not provide sufficient amount of water for the current and growing needs of existing kuleana lo'i kalo farmers.

The proposed project area has identified the plantation era irrigation and 'auwai system be located within a greenway. Although the development will not adversely Hawaiian cultural practices related to lo'i kalo cultivation on neighboring properties that access water via the developer's land, a proposed improvement of the infrastructure and overall system should be implemented to mitigate their concerns.

Traditional and customary rights in relationship to Waikapū water and lo'i kalo cultivation are also occurring extensively on the north side of Waikapū Stream on kuleana lands directly across from the proposed project area. (TMK An intact traditional 'auwai known as the north kuleana 'auwai accesses Waikapū Stream water directly from the Waikapū Stream. (TMK 3-5-012:031, TMK 3-5-012:028, TMK 3-5-012:041, TMK 3-5-012:027, TMK 3-5-012:026, TMK 3-5-012:049, TMK 3-5-012:048, TMK 3-5-012:047, TMK 3-5-012:023, TMK 3-5-012:021, TMK 3-5-012:020, TMK 3-5-004:028, TMK 3-5-004:32, TMK 3-5-012:016, TMK 3-5-012:016, TMK 3-5-012:015, TMK 3-5-012:10, TMK 3-5-012:012, TMK 3-5-012:013, TMK 3-5-012:009, TMK 3-5-012:009, TMK 3-5-012:008, TMK 3-5-012:007, TMK 3-5-012:006, TMK 3-5-012:005, TMK 3-5-012:003, TMK 3-5-012:001) The State Commission on Water Resource Management set the Interim Instream Flow Standards (IIFS) for Waikapū Stream as 2.9 mgd in 2014 through a settlement agreement between the



following parties; Hui o Nā Wai 'Ehā, Wailuku Water Company, Hawaiian Commercial Sugar Company, Maui Tomorrow, County of Maui, and Office of Hawaiian Affairs. The amount of water that has been released into Waikapū Stream does not account for traditional and customary rights for kuleana lo'i kalo farmers which is a protected right under State Law. The interior valley of Waikapū watershed includes a diverse native forest with an array of endemic plants, insects, snails and mammals. Traditional access and trails into the Waikapū Valley are along the Waikapū Stream which is partially owned by the developer of the proposed project. In addition to the river, are two plantation era access points adjacent to Reservoir #1. There are a number of Hawaiian cultural practices identified in relationship to accessing the Waikapū Valley for gathering and stewarding highly sensitive cultural and natural resources.

There are endemic medicinal plants such as ko'oko'olau (bidens sp.) and māmaki (pipturus albidus) that have been identified by lineal descendants of Waikapū for gathering and use in lā'au lapa'au (Hawaiian herbal medicine). These native plants and others grow in very specific regions within the valley and ridges. A Hawaiian family shared about a specific ko'oko'olau plant that they would gather fresh leaves from which was located along a ridge and dry gulch in the valley named Kapiliiki. The leaves were used to treat a family member who has high blood pressure. The proposed project does not adversely impact the area in which traditional cultural practice of gathering herbs exist. The proposed project will continue to allow access to the Waikapū Valley for traditional and customary practices through a greenway or potential cultural preserve adjacent to the Waikapū Stream and near the opening of the valley on a trail below Reservoir #1. Controlled access will be an important part of this project in order to protect both the watershed and cultural resources.

Lineal descendants of Waikapū have also been identified as having scattered the ashes of their ancestors within the valley. The cultural practices conducted by lineal descendants are reliant on access through the proposed development in order to honor their kūpuna. The proposed project will continue to allow access to the Waikapū Valley for traditional and customary practices through a greenway or potential cultural reserve adjacent to the Waikapū Stream and near the opening of the valley on a trail below Reservoir #1.

Hui Mālama o Waikapū, a non-profit organization affiliated with Tri-Isle RC&D was stablished in 2009 and currently has a 15 year lease with the developer for a 5 acre parcel of land adjacent to the proposed project. The mission of the organization is "E mālama a ho'okā'oi i ka mo'omeheu, kaiameaola kūlohelohe a me ka wai o kō Waikapu ahupua'a" or "To preserve and enhance the cultural, biological, and water resources of the Waikapū ahupua'a". Hui Mālama o Waikapū is comprised of four Waikapū residents who have genealogical ties to the ahupua'a, and have committed themselves to protecting the culturally and

environmentally rich landscape through cultural practices. The members of Hui Mālama o Waikapū (HMOK) who are also lineal descendants conduct cultural practices on the leased parcel of land in addition to lands in and around the project area. These practices include gathering of seeds and cuttings of endemic plant cultivars for propagation and restoration of the leased native dryland forest owned by the developer. They also gather native plants and material for traditional implements used during activities on the leased land such as lo'i kalo, Hawaiian food crop cultivation and lā'au



Figure 38: Hui Málama o Waikaoù Work Day (2013)



lapa'au. In addition, the group has sought and received funding to initiate a natural and cultural resource management and education program in the leased area. Access and protection to this highly sensitive cultural sight is critical for both cultural practices and educational program implementation. Hui Målama has brought over 1,000 students since their inception and continue to grow their educational programs to include formal partnerships with educational institutions on Maui. Currently the land owner provides access via an old plantation road leading up to the reservoir and access point to HMOW leased lands. The proposed project will continue to allow access to their lease lands for traditional and customary Hawailan practices through a greenway or potential cultural reserve adjacent to the Waikapū Stream and near the opening of the valley on a trail below Reservoir #1. The founders and members of Hui Mālama o Waikapū and who are from the Waikapū ahupua'a, have extensive knowledge of the cultural sites and practices within and adjacent to the proposed development project. HMOK has recommended that a cultural preserve be established to ensure that all cultural sites, existing and future cultural practices within the developers land base be protected in perpetuity. These sites include kuleana lands with lo'i kalo terraces, 'auwai systems, house sites, other cultural and archaeological features, and native plant species. Hui Målama o Waikapū proposes to work alongside developer to ensure that there is a plan to mitigate any potential adverse impacts on these highly sensitive cultural lands.

In the development of the CiA, two privately owned kuleana parcels of land were identified. They are called the "Mahi parcels". Both parcels are located directly in the middle of where the proposed urban lots were to be developed in the mauka section. These parcels are currently vacant and in the middle of a pasture used by the developer and neighboring land owner for grazing cattle. Lineal descendants of the Mahi family who now live on O'ahu, were contacted through this process and expressed a deep interest in returning to their ancestral land someday along with a permanent access easement to their property. The developer for the project has been made aware of this and has since moved the urban lots and road away from the Mahi kuleana parcels. A permanent easement for the Mahi family will also be recommended below as a priority project.


Awarde	'(   (Subdivision)	Land Commission Award	Royal Patent	'Apang (Parcel)	Grant	Acrës	Description of Cultural & Natural Resources via Native and Foreign Testimony and Survey Notes	Surveyor
Kupalii	Keana	3546	3151	2		1.2	- Kula - Kalo paukū - Kukui & wiliwili - Borders Walkapū Stream	E. Bailey 5-5-1852
Charles Copp	Papala	236-1	498	2		1.0 (est.)	- Lo'i kalo (unspecified amount) - Borders Waikapū Stream	loane (John) Richardson
Napailoi	Kaloaloa / Loaloa	10481	3131	4		0.66	- Loʻi kalo (unspecified amount) - Borders Waikapū Stream	E. Bailey 4-23-1852
Opunul	Loaloa	3224	4115	6		0.27	- Lo'i kalo (unspecified amount) - Borders Waikapů Stream	E. Bailey 6-25-1852
Keaka (W)	Olohe	3549	3122	3		1.0	- 3 loʻi kalo	N/A

### KULEANA PARCELS IDENTIFIED WITHIN THE LAND ASSETS OF WAIKAPÜ PROPERTIES LLC



Bo

						(est.)	- Borders Waikapū Stream	
Keaka (W)	Olohe				1511	0.2 (est.)	- Lo'i kalo (unspecified amount) - Borders Waikapū	N/A
Kupəlii	Mokahelahela / Makaelelu	3546	3151	3		1.0	Stream - 1 house lot	E. Bailey 5-5-1852
Kamakaipoaa / Kamakaipuaa	Kamauhalii	6385	None	2		1.94	- Lo'i (unspecified amount) - Borders Waikapů Stream	E. Bailey 4-15-1852
*Nahau*	Olohe	3340	3115	2		0.8	- Moʻo kula - 1 house lot - 'Auwai watercourse	E. Bailey 4-11-1852
Joseph Sylva	Waihalulu			3	1844	487.0	- 'Auwai watercourse - Pens - Stone walls - Native claims retained - Gulch	E. Bailey 4-10-1855
Joseph Sylva	Waihalulu			2	1844	9.52	- Stone walls - Multiple house lot	E. Bailey 4-10-1859
Joseph Sylva	Waihalulu & Paalae			1	1844	22.36	- Native claims retained	E. Bailey 4-10-185
Napailoi	Waihalulu	10481	3131	2&3		1.3	- 8 loʻi kalo - Kula - 1 house lot	E. Bailey 4-23-185
Napailoi	Paalae	10481	3131	1:1		0.54	- Kalo paukū - Kula - 'Auwai watercourse	E. Bailey 4-23-185
Napailoi	Paalae	10481	3131	1:2		0.19	- Kalo paukū - Kula	E. Bailey 4-23-185
Napailoi	Paalae	10481	3131	1:3		0.1	- Kalo paukū - Kula	E. Bailey 4-23-185
Hakiki	Waihalulu	2577	4948	4		0.2	- 4 loʻi kalo - 'Auwai watercourse	E. Bailey 8-14-185
Kaeha	Olohe	2394	3138	1		1.36	- Kalo paukū - Pūhala - 2 house lots - 'Auwai watercourse	E. Bailey 6-21-185
Nalei	Olohe	10460	None	2		0.07	- 2 loʻi kalo - 'Auwai watercourse	E. Bailey 4-16-189
*Ehunui* Mahi Parcel	Olohe			1513		0.07 (est.)	- Unknown	N/A
*Ehunui* Mahi Parcel	Olohe	2499	4070	1		0.8	- Kalo paukū - Poʻalima - 'Auwai watercourse	E. Baile 6-25-185
*Ehunui* Mahi Parcel	Pikoku	2499	4070	3		1.3	- 7 loʻi kalo - 'Auwai watercourse	E. Baile 6-25-18
Kamaipuaa / Kamakaipoaa / Kamakaipuaa	Pikoku	6385	None	1		0.17	- Kalo pauků	E. Baile 4-15-18
Коа	Pikoku	3528	3155	1		3.90	<ul> <li>2 house lots</li> <li>Kalo paukū</li> <li>Kula</li> <li>'Auwai watercourse</li> </ul>	E. Baile 8-27-18



81

Коа	Pikoku				1708	0.1	- 1 loʻi kalo	E. Bailey
						(est.)	- 'Auwai watercourse - 2 burial plots	9-9-1854
						0.25	(Maxweli) - 7 ioʻi kalo	E. Bailey
Hakiki	Olohe	2577	4948	2		0.25	- 7 10 1 8010	8-14-1852
Mohomoho	Kamauhalii			1	1711	0.08	- 1 loʻi kalo	E. Bailey
								9-8-1854
Mohomoho	Kamauhalii			2	1711	0.04	- 1 loʻi kalo	E. Bailey 9-8-1854
				1	1712	0.09	- 1 loʻi kalo	E. Bailey
lhu	Kamauhalii			1	1/12	0.05	- 1 10 1 Kalo	9-15-1854
Opunui	Kamauhalii				1704	1.94	- Unkown	E. Bailey
								9-9-1854
Mataio	Kamauhalii	3020	3140	2		2.65	- Kalo paukū	E. Bailey 4-15-1852
			1	ļ			- Kula - House iot	4-13-1052
Keawe (W)	Punia	3520	3135	<u> </u>		2.54	- 2 kalo pauků	E. Bailey
Keawe (W)	Funa	3320	3155			2.2	- Kula	4 15 1852
Makuakane	Punia	2522	3125			1.83	- Kalo paukû	Unknow
				<u> </u>				n
Kekua	Kamauhalii	5551	3150	1	ļ	0.42	- Kalo pauků	E. Bailey 6-25-1852
Kekua	Kaalaea	5551	3150	2		0.1	- 2 loʻi kalo	E. Bailey
Nerua	Kaalaca	5551	5150	-				6-25-1852
Kekua	Kamauhalii				1518	0.15	- Unknown	N/A
						(est.)		C. Dailau
Kamohai	Kaalaea	3527	3156	3		0.2	- Kalo paukû - Kula mo'o	E. Bailey 8-18-1852
Naanaa	Punia	3337	3136	1,2,3		1.1	- Kalo paukū	E. Bailey
11991199	Funa	5557	1220				- Lo'i kalo	4-14-1852
							- House lot	
lhu	Kaalaea			2	1712	0.07	- 1 ioʻi kalo	E. Bailey 9-15-185
					2069	0.18	• Unknown	N/A
Kaai	Kaalaea Kaalaea	3224	4115	2	2009	0.18	- Kula	E. Bailey
Opunui	Nadiaea	3224	4115			0.02	, void	6-25-13
Naanaa	Kaalaea	3337	3136	4		0.45	<ul> <li>Kalo paukū</li> </ul>	E. Bailey
								4.14.185
Poepoe	Kaalaea	2609	3124	1,5		0.98	- Kalo paukū - 'Uala kula	E. Bailey 8-27-185
							- House lot	0-21-100
Кааі	Kaalaea	5774	4014	2		2.76	- 6 lo'i kalo	E. Bailey
Nddi	Kaalaça	5//4	1024	-			-'Auwai watercourse	3-7-185
Kaai	Kaalaea			1	2069	10.46	- Unknown	N/A
Wahinealii	Kaalaea	11022	3142	8		0.6	- House lot	E. Bailey
		10150				1.00	Kalo nauků	4-15-185 E. Bailey
Mahoe	Ahuakolea	10160	3148	1		1.99	- Kalo paukū	4-16-185
Kamohai	Kaalaea	3527	3156	2		0.2	- Kalo paukū	E. Bailey
								8-18-185
Keakini	Kaalaea	5324	6374	3		0.56	- 1 loʻi kalo	E. Bailey
	Kalassalu	0074	3130	1		0.29	- Lo'i kalo	4-24-185 E. Bailer
Kaneae	Kaloapelu	8874	3130	L L		0.23		8-26-185

Figure 39: Great Mähele Kuleana Land Awards - Hôkûao Pellegrino (2019)



## 4.2 LAND AND CULTURAL RESOURCES PRIORITY PROJECT #1

Priority Project	Waikapu Valley Access for Native Hawalian Traditional and Customary Practices and Gathering
Purpose	To allow access for Native Hawaiian traditional and customary practices and gathering in the Waikapū Valley through a managed process. To ensure that cultural resources in the Waikapū Valley are not being adversely impacted due to uncontrolled access.
Overview	The proximity of the Waikapū Country Town Development to the access point into the Waikapū Valley is extremely close. While access for Native Hawaiian traditional and customary practices and gathering is strongly supported by the developers, the possibility of increased entry into the valley via hikers, tourists, non-members of the community, community members and others because of the Waikapū Country Town Development needs to be addressed and managed properly. Signage, fence lines with a controlled access gate for lineal and cultural descendants of Waikapū along with invasive species sanitation stations will be developed and installed. Hui Mālama o Waikapū will work closely with Waikapū Properties LLC to determine the plan of action.
Site Map	To be determined by stakeholder groups
Stakeholders	Hui Mālama o Waikapū, Hui o Nā Wai 'Ehā, Waikapū Properties, LLC.
Owner	Waikapũ Properties, LLC
Management	Waikapū Properties, LLC, Waikapū Community Members and Hui Mālama o Waikapū
Timeline	A plan will be set in place by the end of 2020
Outcomes	Managed access will preserve and protect both natural and cultural resources as well as protecting gathering rights of Waikapū lineal descendants. Measures will also be put to limit and close off the general public from entering valley especially because of the high probability of spreading invasive species (i.e. Rapid 'Õhi'a Death).
Cost Analysis & Budget Overview	To be determined in the planning process.



### 4.3 LAND AND CULTURAL RESOURCES PRIORITY PROJECT #2

Priority Project	Mahi Kuleana Parcel Access					
Purpose	To protect and allow easements for 2 Mahi kuleana parcels					
Overview	Through the development of the CIA, two privately owned kuleana parcels of land were identified. They are called the "Mahi parcels". Both parcels are located directly in the middle of where the proposed urban lots were to be developed in the mauka section. These parcels are currently vacant and in the middle of a pasture used by Waikapū Properties LLC and Makani 'Olu Ranch for grazing cattle. Lineal descendants of the Mahi family who now live on O'ahu, were contacted through this process and expressed a deep interest in returning to their ancestral land someday along with a permanent access easement to their property. The developer for the project has been made aware of this and has since moved the urban lots and road away from the Mahi kuleana parcels. Since there is no formal easements and lot lines, the Mahi family has requested Waikapū Properties LLC to assist in surveying their 2 kuleana parcels along with an easement. The Mahi's have made it clear they don't want to sell their ancestral lands but rather want to be a good steward of them in the near future. In exchange of support, the Mahi family would be open to setting some conditions to ensure that their property is managed properly due to its extremely close proximity to the urban lots for Waikapū Country Town.					
Site Map	Millile:					
Stakeholders	Mahi Family, Waikapū Properties, LLC, Wai'ale 905 Partners, LLC, and Hui Mālama o Waikapū					
Owner	Mahi Family, Waikapū Properties, LLC, and Wai'ale 905 Partners, LLC					
Management	Mahi Family, Waikapū Properties, LLC					
Timeline	To be completed in 2021					
Outcomes	Incorporating a strong sense of place within the Waikapū Country Town Development by fostering strong relationships with the Mahì Family who is one of the last remaining lineal descendants of Waikapū with kuleana land.					
Cost Analysis	To be determined at a later time following the estimate from survey vendor.					
& Budget						
Overview						



### 4.4 LAND AND CULTURAL RESOURCES PRIORITY PROJECT #3

Priority Project	Waikapū Cultural Preserve, Cultural Corridor and Riparian Buffer
Purpose	To establish a cultural preserve to ensure the integrity of natural and cultural resources found within a 50 acre corridor of kuleana lands is protected and stewarded in perpetuity. The remaining intact kuleana parcels adjacent to and mauka of the Waikapū Country Town Development are on 50 acres of land. Many of these kuleana parcels as specified in detail on page 32 show that they are along the Waikapū Stream.
Overview	20 culturally sensitive kuleana parcels are in need of protection beyond the LUC condition of a 100 foot buffer between Waikapů Country Town Development and Waikapů Stream. It is being proposed that a 50 acre buffer along the Waikapů Stream and ridge leading down to the stream be created. The establishment of a cultural preserve would ensure these lands and designated buffer zones will never be developed or impacted. The proposed cultural preserve will be within 3 of 5 large agricultural lots that can be developed however not subdivided as part of a condition in the WCT project. The close proximity of these lots have the potential for compromising the kuleana lands, therefore, it is further proposed that specific language, design guidelines, plot plan exhibits and deed restrictions be set in place for the 3 large agricultural lots. Hui Mālama o Waikapů currently manages 5 acres on lands they lease from Waikapů Properties, LLC, within the 50 acre cultural preserve. Hui Mālama o Waikapů in conjunction with Hui o Nā Wai 'Ehā would like to work as the entity formally managing the 50 acre cultural preserve for both protection, 'āina-based stewardship and community engagement.
Site Map	See Figure 41 on Page 31
Stakeholders	Waikapū Properties, LLC, Wai'ale 905 Partners, LLC, Hui Mălama o Waikapū, Hui o Nă Wai 'Ehā.
Owner	Walkapū Properties. LLC
Management	Management will be in conjunction with Hui Mālama o Waikapū and Hui o Nā Wai 'Ehâ.
Timeline	Establish formal cultural preserve designation and management oversight by end of 2020.
Outcomes	Protection and stewardship of some of the last remaining pre-western contact Hawaiian kuleana parcels in the Waikapū ahupua'a. Allowing current and future lineal and cultural descendants to reconnect place. Increasing stewardship and educational opportunities while building community engagement trust and empowerment. Adaptive management strategies. Restoration of traditional agricultural sties and native dryland forests as a historical agroforestry model. Increase traditional access for cultural practices. Restore and interpret cultural landscapes.
Cost Analysis & Budget Overview	A proposed annual fund of \$5,000 is being requested to the managing entity for the protection and stewardship of the Waikapū Cultural Preserve.



WAIKAPŪ CULTURAL PRESERVE MAP - Hôkūao Pellegrino (2019)



Figure 41: Waikapù Cultural Preserve Map - Hôkūao Pellegrino (2019)



### Indices of Mähele Land Commission Awards and Land Grants Located within the 50 Acre Cultural Preserve

Awafdee	'lli (Subdivision)	Land Commission Award	Royal Patent	Grant	Acres	Description of Cultural & Natural Resources Via Native and Foraign Testimony, Native Register and Survey Notes	Survey
William Shaw	Loaloa	76:3.2	7694		3.42	- Palolo 'Auwai / Everett Ditch - Ha'anui mountain	J. Metcalf 1-25-1847
						Both sides of Waikapū Stream	
Charles Copp	Papala	236-1:2	498		1.0	- Lo'i kalo (unspecified amount)	Ioane (John)
		l			(est.)	- Both sides of Waikapū Stream	Richardson
Kahaleole	Loaloa	6389	6192		3.48	Palolo 'Auwai / Everett Ditch	E. Bailey
						Borders Waikapū Stream	3-15-1854
Napailol	Kaloaloa /	10481:4	3131		0.66	- Lo'i kalo (unspecified amount)	E. Bailey
	Loaloa					- Adjacent to Waikapú Stream	4-23-1852
Opunui	Loaloa	3224:6	4115		0.27	- Lo'i kalo (unspecified amount)	E. Bailey
						- Adjacent to Waikapū Stream	6-25-1852
Mahoe / Kamakea	ʻŌlohe	3301	3137		9.7	- Wiliwili tree reference	E. Bailey
						- Palolo 'Auwai / Everette Ditch	6-25-1852
						- Adjacent to Waikapů Stream	
Keaka	'Ólohe	3549:3	3122		0.52	- 3 loʻi kalo	Unknown
	1.51.11	2040.4	-		(est.)	- Both sides of Waikapū Stream	E. Bailey
Mehao	'Õhi'a	3019:1	5333		0.58	- 5 lo'i kalo - Adjacent to Waikapû Stream	9-27-1852
	'Ōlohe			1534 /	0.17	- Adjacent to Waikapu Stream	E. Bailey
Keaka	Olone			1511/	0.17	- Located within LCA 3549:5	4-19-1855
Kaili	'Ōhi'a	3107:1	2348	1702	0.8		E. Bailey
	Onia	3107:1	2348		0.8	<ul> <li>Adjacent to Waikapů Stream</li> <li>'Auwai</li> </ul>	6-25-1852
Kuheleloa	'ðhí'a	3508:3	3123		0.65	- Moʻo kalo	E. Bailey
	Unia	3508:5	3123		0.05	- Adjacent to Waikapů Stream	4-19-1853
						- 'Auwai	4.15.2055
Kaluahinui	'Õhi'a	5742:1.2	4125		0.36	<ul> <li>Adjacent to Waikapů Stream</li> </ul>	E. Bailey
		3742.1.2			0.00	- 16 lo'i kalo & upland kalo	6-25-1852
Kaili	'Õhi'a	3107:2			1.27	- Paukū kalo, Po'alima, Lo'i Aupuni,	E. Bailey
						Lo'i Pa'ahao	4-30-1852
					i	<ul> <li>Adjacent to Waikapů Stream</li> </ul>	
						- 'Auwai	
Kamakaipoaa /	Kama'ûhāli'i	6385:2	N/A		1.94	Lo'i (unspecified amount)	E. Bailey
Kamakaipuaa						<ul> <li>Adjacent to Waikapú Stream</li> </ul>	4-15-1852
Keakua	Pālama	3538:1	2351		1.64	- 21 Loʻi kalo	E. Bailey
						- House lot	6-25-1852
						- Kula	
				ł		- Adjacent to Waikapū Stream	
Kaili	Pālama	3107:5	2348		0.90	- Lo'i kalo (unspecified amount)	E. Bailey
						- Adjacent to Waikapů Stream	4-30-1852
Manu	Pálama	2208:1	2208		0.72	- 36 loʻi kalo / moʻo kalo	E. Bailey
					1	- Adjacent to Waikapú Stream	1-27-1854
Keaweamahi	Pālama	3545	5262		2.08	- Mo'o kalo	E. Bailey
						- Kula	4.16.1852
						- Adjacent to Waikapū Stream	
Wahinealii	Pālama	11022:2 3:1	3142	1	1.70	- Moʻo kalo	E. Bailey
						- Adjacent to Waikapū Stream	4-16-1852
Joseph Sylva / Silva	Moka'elelù		1	1844:3	487.0	- 'Auwai / watercourse	E. Bailey
			ļ			- Stone walls, pens	4-10-1855
						- Native claims retained	
	1	1	1	1	1	<ul> <li>Kaiwaloa Ridge &amp; Kapiliiki Gulch</li> </ul>	

NOTE: The Cultural Preserve includes a portion of each kuleana identified in the table. The remaining portions are owned by other land owners not associated with the ownership of Waikapū Properties.



## 4.5 LAND & CULTURAL RESOURCES PRIORITY PROJECT #4

Priority Project	Integration of Waikapu Ethnohistorical Resources throughout WCT Development				
Purpose	To integrate and perpetuate the cultural identity of Waikapū throughout the entire Waikapū Country Town Development.				
Overview	The Waikapû Country Development is proposing to have a park, school, businesses and streets. The purpose of this project is to utilize the in-depth cultural research conducted via the CIA and this plan in all aspects of the development. Areas may include but are not limited to the naming of the school, park, buildings, and streets as well as creating interpretive signage throughout the development sharing the history of Waikapū and profound natural and cultural resources that exist. In addition to this is building a strong sense of place by providing opportunities to experience hands-on stewardship opportunities within designated spaces such as the Waikapū Cultural Preserve. A community advisory committee to assist in these two areas would be set up to execute on this project.				
Site Map	Waikapū Country Town See Figure 1 on Page 4				
Stakeholders	Waikapū Properties, LLC, Wai'ale 905 Partners, LLC, Waikapū Community Association, Future Waikapū Country Town Community Advisory Committee				
Owner	Waikapū Community in conjunction with Waikapū Country Town				
Management	Future Waikapū Country Town Community Advisory Committee and key stakeholders.				
Timeline	Pre and post development phases				
Outcomes	Strong integration of Waikapū cultural and natural resources throughout the Waikapū Country Town development by building bridges and relationships between old and new residents.				
Cost Analysis & Budget Overview	N/A				



### 5.1 HÖ'ULU'ULU MANA'O HOPE - FINAL SUMMARY

The In-depth research and analysis included in the Cultural Impact Assessment and Ka Pa'akai Analysis has shown that the Waikapū Country Town development is within a naturally and culturally vibrant ahupua'a. It has shown that throughout the last 10 years, Waikapū Properties, LLC, and Wai'ale 905 Partners, LLC have been openly communicating with the Waikapū Community at large, those kuleana land owners whose lands may be impacted adjacent to the subject property and key stakeholders groups. Because of the concerns about neighboring cultural properties and resources, it is recommended that the developer continue to have genuine discussions throughout the planning process with the Waikapū Community and stakeholders, while providing current information and/or changes regarding the development plan. Overarching sentiments provided by the community is that they want to trust the planning and development process, to ensure the developer is continually open to their concerns and working directly with them on addressing any issues. Lastly, they want the commitment of the developers to execute and complete all priority projects that were identified in this plan.

The Integrated Natural-Cultural Resource Preservation Management Plan is a guiding document that provides strategic guidance and actions for the management and stewardship of resources via priority projects and current initiatives. Waikapū Properties, LLC and Wai'ale 905 Partners, LLC are committed to seeing this plan through to completion in partnership with all major key stakeholders that were identified. Responsible stewardship of cultural and natural resources is critical to maintaining the unique character of the current Waikapū Historic Town and ahupua'a. Furthermore, it enhances the way of life of current and future Waikapū residents while supporting thoughtful growth and sustainability.



Figure 42: Lo'l Kalo Wall Restoration at Noho'ana Farm, Walkap0 - Höküao Pellegrino (2005)



### 6.1 PAPA KUHIKUHI - BIBLIOGRPAHY

#### Ashdown, Inez MacPhee

1971 Ke Alaloa o Maui. Kama'āina Historians, Wailuku.

**Board of Commissioners** 

1929 Indices of Awards Made by the Board of Commissioners to Quiet Land Titles in the Hawaiian Islands. Commission of Public lands, Territory of Hawaii. Honolulu.

Brisbin, Joel, Alan E. Haun, and Peter M. Jensen

1991 Data Recovery Excavations Walkapū Mauka Partners Golf Resort Project Area: Land of Walkapū, Walluku District, Maui. PHRI, Hilo.

Cordy, R.

2000 Exhaulted Sits the Chief. The Ancient History of Hawai'i Island. Mutual Publishing, Honolulu.

Creed, Victoria S.

1993 Settlement Pattern for Waikapū, Wailuku, Maui. Cultural Surveys Hawai'i, Honolulu.

Folk, William H. and Hallett H. Hammatt.

1989 Archaeological Surveys of Mā'alaea, Waikapū, Maui. Cultural Surveys Hawai'i, Honolulu.

#### GoogleEarth

2013 Data USGS, Geoeye, Image 2013 Digital Globe, Data S/O, NOAA, U.S. Navy, NGA, GEBCO.

Guerriero, Diane, Andre'e Conley-Kapoi, Lisa J. Rotunno-Hazuka and Jeffrey Pantaleo

2013 Draft Archaeological Inventory Survey Report for Several Parcels of Land Situated Within Waikapū Ahupua'a; Wailuku District, Pū'ali Komohana Moku. Archaeological Services Hawai'i LLC.

Handy, E.S.C.

1940 The Hawaiian Planter, Volume I: His Plants, Methods, and Areas of Cultivation. Bernice Pauahi Bishop Museum, Bulletin 161, Honolulu.

Handy, E.S.C., E.G. Handy and Mary Kawena Pukui

1972 Native Planters in Hawai'i: Their Life, Lore, and Environment. Bernice Pauahi Bishop Museum, Honolulu, Bulletin 233.

Kaualililehua, W.K.

1872 No Waikapū. Ka Nūpepa Kū'oko'a. September 21, 1872.

Kirch, Patrick

1985 Feathered Gods and Fishhooks: An Introduction to Hawaiian Archaeolagy and Prehistory. Honolulu University of Hawai'i Press.

Oki, Delwyn S., Reuben H. Wolff, Jeff A. Perreault

2010 Effects of Surface-Water Diversions on Streamflow, Recharge, Physical Habitat and Temperature, Nā Wai 'Ehā, Maul, Hawai'i. U.S. Geological Survey, Virginia.



#### Pellegrino, Hôkūao

2013 Cultural Impact Assessment for the Waikapū Country Town Development. Independent, Maui.

Pukui, Mary Kawena and Samuel H. Elbert

1986 Hawaiian Dictionary (Revised and Enlarged Edition). University of Hawai'i Press, Honolulu.

Pukui, Mary Kawena, Samuel H. Elbert and Esther T. Mo'okini

1974 Place Names of Hawai'i. University of Hawai'i Press, Honolulu.

Pukui, Mary Kawena

1983 'Ölelo No'eau: Hawaiian Proverbs & Poetical Sayings. Bishop Museum Press, Honolulu.

Silva, Alvin K.

1962 Wailuku Sugar Centennial, November 1862-1962: A Century of Progress in Sugar Cane Cultivation. Wailuku Sugar Company, Wailuku.

Sterling, Elspeth P.

1998 Sites of Maul. Bishop Museum Press, Honoluiu.

Tengan, Dr. Kawika & Höküao Pellegrino 2005 Cultural Impact Report on Nā Wai 'Ehā. Office of Hawalian Affairs, Honolulu.

Thrum, Thomas G.

1909-1918 Maui's Heiaus and Heiau Sites Revised. Thrum's Hawaiian Annual, Honolulu.

West Maui Watershed Partnership

2013 West Maui Watershed Management Plan: West Maui Mountains Watershed Partnership. Independent, Maui.

