## New Moloka'i Police Station - Site Proposal, cost \$1.4 million

The Current Moloka'i Police Station is at 110 Ainoa Street, Kaunakakai, and was dedicated on August 10, 1979.

This property is currently located in a flood and tsunami zone.

In line with the Maui County Hazard Mitigation Plan and the Moloka'i Community plan, the Maui Police Department is requesting to relocate the Moloka'i Police Station out of the hazard area, and to a centralized location on the island.

The proposed site location is at Holomua Junction, also known as the Swenson property: 2430 Maunaloa Highway, Kaunakakai, TMK 2-5-2-12-5 (11.4 Acres)

Property was appraised at \$1.8 million; the seller asked for \$1.6 million. The Department countered at \$1.2 million; the current counteroffer from the seller is \$1.4 million



#### Future use to include

- \* New and larger police station that is secure but with an open campus-style theme for the community
- \* A 'County Campus' for the relocation of other County offices that are also in the flood zone: DMV, Council office, Parks
- \* Dormitory/Barracks for police & County personnel
- \* Training room for police personnel
- \* Community room for meetings/classes and Molokai EOC
- \* New designated helicopter landing zone for all of EMS (Police, Fire, and Ambulance)
- \* Returning Moloka'i Radio Dispatch under one roof, and adding expansion positions
- \* Storage for evidence (Buildings for large evidence and Impound lot for vehicles)
- \* Safer prisoner holding facilities (Sallie Port)
- \* Fuel depot and car wash
- \* Outdoor firing range

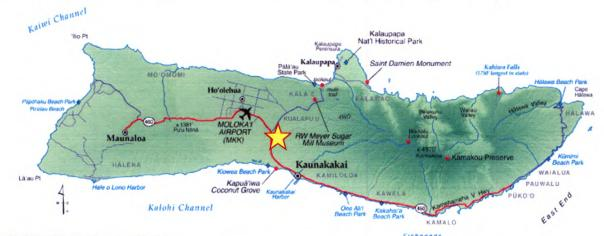
RECEIVED AT EDB MEETING ON 1-28-2020 (ED8-42) Captain Chanceto, Dept. of Police

# Meeting the proposed Moloka'i Community Plan with this site


- 9.02.02 Continue working cooperatively with the Prosecuting Attorney and the Drug Enforcement Agency (DEA) to enforce substance abuse laws.
- 9.02.03 Coordinate land acquisition, planning, design, and construction of a new Moloka'i Police Station at a location that meets the unique needs of the Maui Police Department for Moloka'i, out of the special flood hazard area and tsunami evacuation zone, and promotes practical and safe emergency response for the entire Molokai' community.
- 9.02.06 Explore the possibility of collaborating with an animal rescue organization to establish an animal holding facility on Moloka'i.

# Location of "Holomua Junction"

- The Northeast corner of Maunaloa (460) and Kalae (470) Highways.
- 11.4 Acres
- · Zoned light Industrial
- Not in Flood Zone
- · Potable Water from Molokai Ranch
- Current Counteroffer: \$1.4 million
- · Possibilities for County Campus







# Response time from Holomua property using posted speed limits.

- Kaunakakai Town
- Kilohana (East Moloka'i)
- Kualapuu/Kalae
- Molokai High School & Intermediate
- Maunaloa Town (West Molokai

Location	Holomua to Location	Location to Holomua
Kaunakakai Town	5:12.87	5:05.06
Kilohana	25:28.77	24:45.03
Kualapuu	1:51.38	1:36.17
Molokai High School & Intermediate	4:01.10	3:55.17
Maunaloa	13:31.49	13:33.29



### Island Appraisals PLAT MAP

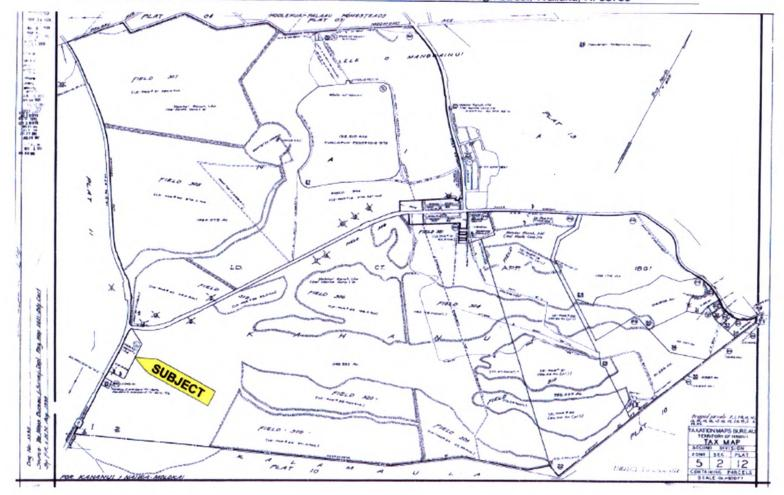
File No. RC-18-337411

 Borrower
 COUNTY OF MAUI

 Property Address
 2130 Maunaloa Highway

 City
 Kaunakakai
 County
 Maui
 State
 HI
 Zip Code
 96748

 Lender/Client
 COUNTY OF MAUI
 Address
 200 South High Street, Wailuku, HI 96793





#### FLOOD MAP ADDENDUM

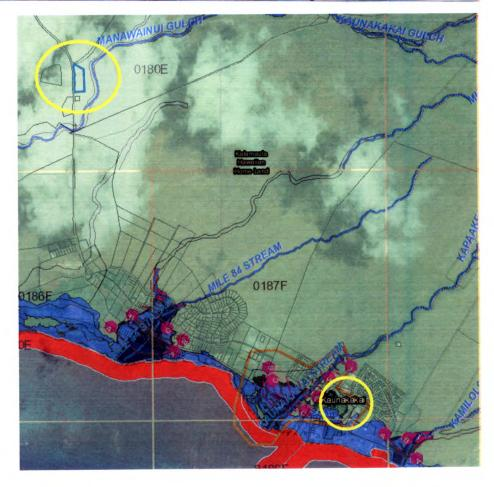
File No. RC-18-3374111

 Borrower
 COUNTY OF MAUI

 Property Address
 2130 Maunaloa Highway

 City Kaunakakai
 County
 Maui
 State
 HI
 Zip Code
 9674/8

 Lender/Client
 COUNTY OF MAUI
 Address
 200 South High Street, Wailuku, HI 967/93



#### FLOOD HAZARD ASSESSMENT TOOL LAYER LEGEND (Note: legend does not correspond with NFHL)

SPECIAL FLOOD HAZARD AREAS (SFHAs) SUBJECT TO INUNDATION BY THE 1% ANNUAL CHANCE FLOOD - The 1% annual chance flood (100-year), also know as the base flood, is the flood that has a 1% chance of being equaled or exceeded in any given year. SFHAs include Zone A, AE, AH, AO, V, and VE. The Base Flood Elevation (BFE) is the water surface elevation of the 1% annual chance flood. Mandatory flood insurance purchase applies in these zones:

	Zone A: No BFE determined.
	Zolle A. No bre determined.
	Zone AE: BFE determined.
	Zone AH: Flood depths of 1 to 3 feet (usually areas of ponding); BFE determined.
	Zone AO: Flood depths of 1 to 3 feet (usually sheet flow on sloping terrain); average depths determined.
	Zone V: Coastal flood zone with velocity hazard (wave action), no BFE determined.
	Zone VE: Coastal flood zone with velocity hazard (wave action); BFE determined.
	Zone AEF: Floodway areas in Zone AE. The floodway is the channel of stream plus any adjacent floodplain areas that must be kept free of encroachment so that the 1% annual chance flood can be carried without increasing the BFE.
lood zo	ECIAL FLOOD HAZARD AREA - An area in a low-to-moderate risk one. No mandatory flood insurance purchase requirements apply, erage is available in participating communities.
	Zone XS (X shaded): Areas of 0.2% annual chance flood; areas of 1% annual chance flood with average depths of less than 1 foot or with drainage areas less than 1 square mile; and areas

#### OTHER FLOOD AREAS

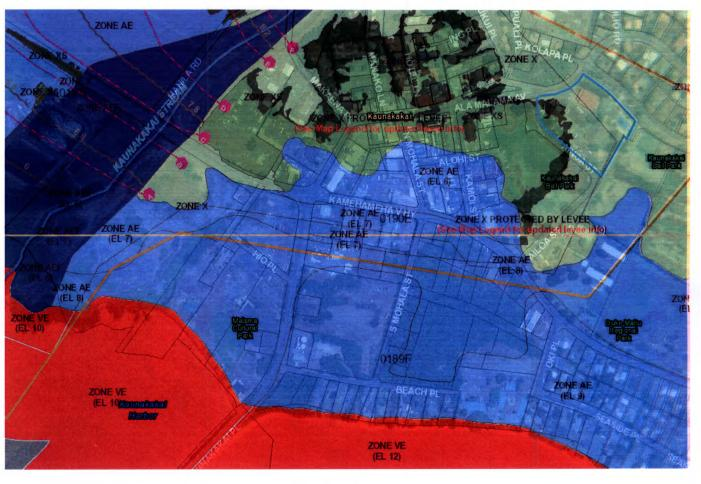
floodplain.

Zone D: Unstudied areas where flood hazards are undetermined, but flooding is possible. No mandatory flood insurance purchase apply, but coverage is available in participating communities.

Zone X: Areas determined to be outside the 0.2% annual chance

protected by levees from 1% annual chance flood.

### **Current Site: 100 Ainoa St, Kaunakaki**







## What's Next?

- Request approval for purchase of property
- Securing funds to purchase the property
- Including the Moloka'i Community in the process
- Being fiscally responsible through proper planning and collaboration for expanded future use
- Planning & Design through Public, Private Partnership (P3)

