
MICHAEL P. VICTORINO Mayor

MICHELE CHOUTEAU MCLEAN, AICP Director

> JORDAN E. HART Deputy Director





DEPARTMENT OF PLANNING

COUNTY OF MAUI ONE MAIN PLAZA 2200 MAIN STREET, SUITE 315 WAILUKU, MAUI, HAWAII 96793 OFFICE OF THE

APPROVED FOR TRANSMITT

August 3, 2021

Honorable Michael P. Victorino Mayor, County of Maui 200 South High Street Wailuku, Hawaii 96793

For Transmittal to:

Honorable Tamara Paltin Chair, Planning and Sustainable Land Use Committee Maui County Council 200 South High Street Wailuku, Hawaii 96793

Dear Chair Paltin:

SUBJECT: LAND USE ENTITLEMENTS FOR HALE MAKUA FOR THE PLANNING AND SUSTAINABLE LAND USE COMMITTEE MEETING ON AUGUST 5, 2021 (PSLU-8)

As per your request, attached please find the revised Community Plan Amendment and Change of Zoning maps.

Should further clarification be necessary, please let me know.

Sincerely,

MICHELE MCLEAN, AICP

muluhan

Planning Director

Attachments: Requested Maps (2)

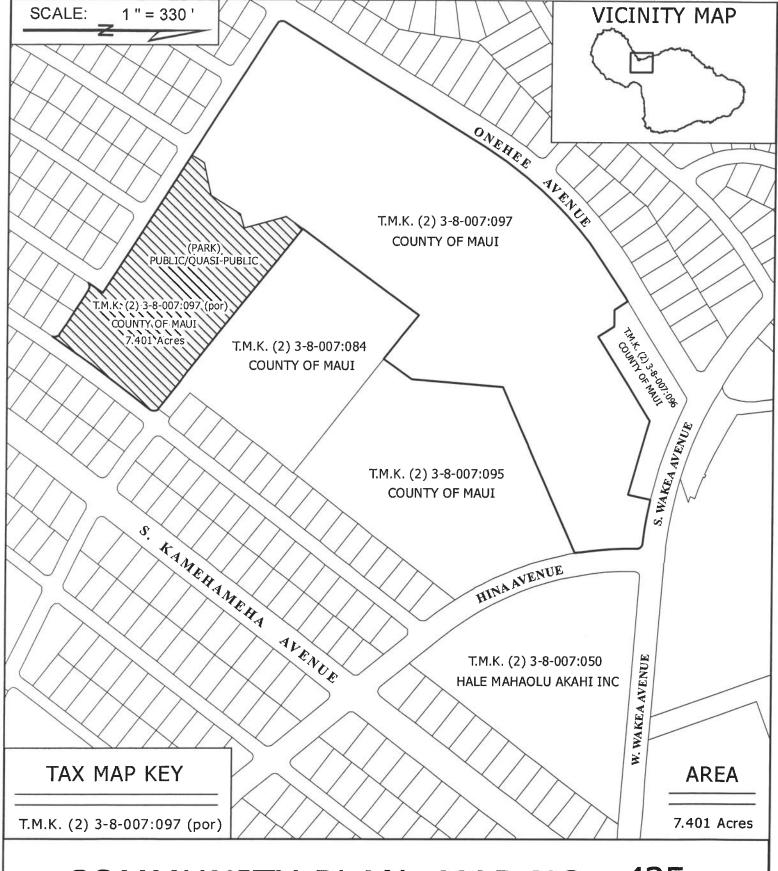
xc: Councilmember Tamara Paltin, PSLU Chair (PDF)

Jordan Hart, Deputy Director (PDF)

Clayton Yoshida, Planning Program Administrator (PDF) Kathleen Aoki, Planning Program Administrator (PDF) Pam Eaton, Planning Program Administrator (PDF) John Rapacz, Planning Program Administrator (PDF)

MCM:CIY:TKF:th

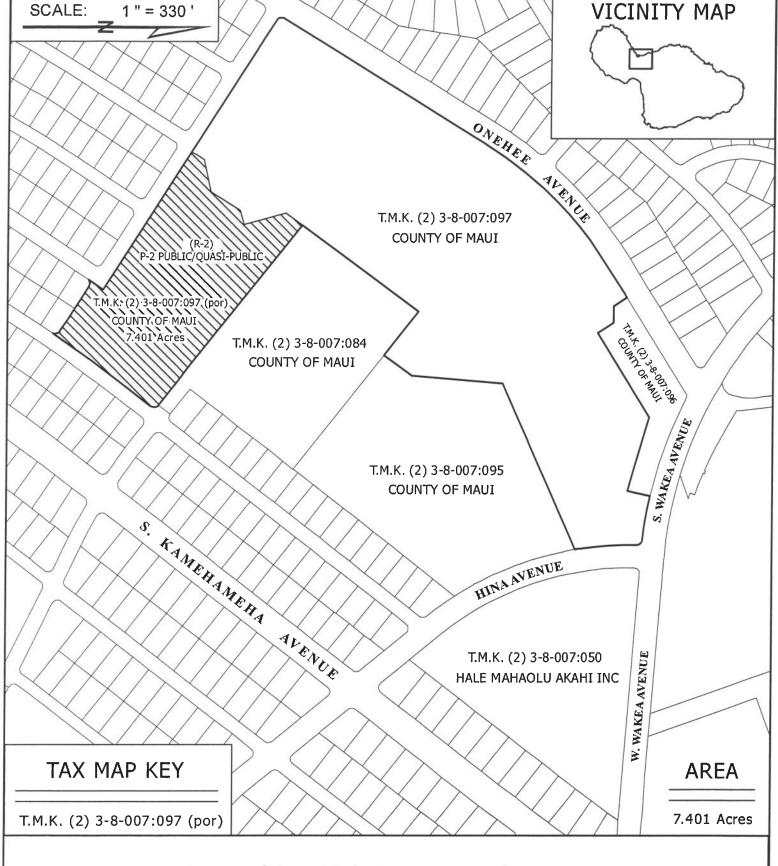
S:\ALL\Tara F\Council\CouncilTransmittal.docx



COMMUNITY PLAN MAP NO. 435

COMMUNITY PLAN AMENDMENT-KAHULUI, MAUI, HAWAII FROM PARK (P) TO PUBLIC/QUASI-PUBLIC (P/QP)

CPA 2018/0006



LAND ZONING MAP NO. L-215

CHANGE IN ZONING-KAHULUI, MAUI, HAWAII FROM R-2 RESIDENTIAL TO P-2 PUBLIC/QUASI-PUBLIC